

# Greater Beirut Water Supply Augmentation Project Environmental and Social Impact Assessment

**Resettlement Action Plan** 

L12002-0100D - May 2014



dar al-handasah shair and partners

## Greater Beirut Water Supply Augmentation Project Environmental and Social Impact Assessment



## Report

Greater Beirut Water Supply Augmentation Project Environmental and Social Impact Assessment

**Resettlement Action Plan** 

Rev	Date	Description	By	СНК	Approved
6	31/05/2014	For Final Public Disclosure	EAR	JCD	F
5	30/05/2014	Reissue for First Public Disclosure	EAR	JCD	FK
4	16/05/2014	Relssue after World Bank Comments	EAR	JCD	FK

L12002-0100D-RPT-ENV-04 REV 6



dar al-handasah sheir end partners

## Republic of Lebanon Council for Development and Reconstruction GREATER BEIRUT WATER SUPPLY AUGMENTATION PROJECT Environmental AND Social impact Assessment RESETTLEMENT ACTION PLAN

May 2014

## **TABLE OF CONTENTS**

#### Page

TAB	LE O	F CONTENTSi
LIST	OF	TABLESvi
LIST	OF	FIGURES
ABB	REV	IATIONS AND ACRONYMSix
EXE	сит	IVE SUMMARYxi
IN	TRO	DUCTIONxi
PR	OJE	CT DESCRIPTION xi
SC	OCIA	L BASELINE CONDITIONS
PR	OJE	CT IMPACTSxiv
EX	ISTI	NG LEGAL AND POLICY FRAMEWORK
CC	OMPE	NSATION ENTITLEMENTS
IM	PLEN	MENTATION STRUCTURExxv
IM	PLEN	MENTATION PROGRAMME xxvii
RE	SET	TLEMENT COST AND BUDGET xxvii
1	INT	RODUCTION1
1.3	1 E	Basis for Land Acquisition and Resettlement1
1.2	2 I	Report Objectives
1.3	3 I	Report Structure
1.4	4 (	Completion of Cadastral Records4
2	PRO	JECT DESCRIPTION
2.3	1 ]	Introduction
2.2	2 1	Project Scope and Background5
2.3	3 (	GBWSAP Description
2.4	4 9	Site Characteristics
	2.4.:	1 Landscape and Topography8
	2.4.2	2 Archaeology, Historic and Cultural Heritage
2.	5 /	Administrative Divisions
2.0	6 I	Land Utilisation
3	soc	IAL BASELINE CONDITIONS
3.3	1 ]	Introduction and Methodology of Socio-economic Survey
3.2	2 1	Residential Project Affected Persons (PAPs) 19

	3.2.1	Household Size
	3.2.2	Age and Sex structure
	3.2.3	Nationalities
	3.2.4	War Refugees22
	3.2.5	Education and Health 22
	3.2.6	Economic Activity and Income 22
	3.2.7	Key Social Indicators
	3.3 Nor	n-Residential PAPs
	3.3.1	Landowners
	3.3.2	Survey Approach and Methodology27
	3.3.3	Landownership Distribution
	3.3.4	Landowners Places of Residence
	3.3.5	Landownership and Livelihood29
	3.3.6	Lands Occupancy
	3.3.7	Landowners Opinions about the Project
	3.4 Vul	nerable Groups
	3.4.1	Women and Children 30
	3.4.2	Lebanese Houses Tenants with no Legal Rights
	3.4.3	Un-contractual Lebanese Labourers
	3.4.4	Foreign Property Occupants
	3.4.5	Foreign Farm Labourers
	3.4.6	Summary of Vulnerable Groups
4	PROJE	CT IMPACTS
	4.1 Inti	roduction
	4.2 Qua	antifying Impacts
	4.2.1	Number and Areas of Affected Plots
	4.2.2	Loss of Productive Land
	4.2.3	Property Take/ Built-up Structures Demolition
	4.2.4	Loss of Field Crops
	4.2.5	Number of Trees to be cut
	4.2.6	Other Affected Lands Attachments 40
	4.3 Im	pacts over Project-Affected-Persons
	4.3.1	Residential Resettlement
	4.3.2	Loss of livelihood

		4.3	.3	Impact on Foreign Workers
		4.3	.4	Land value fluctuation
	4.	4	Sum	nmary of Impacts
5		EX1	ISTI	NG LEGAL AND POLICY FRAMEWORK47
	5.	1	Intro	oduction
	5.	2	The	1930 Real Estate Law and Amendments
	5.	3	Pre	and Post 1991 Tenancies 48
	5.	4	The	1991 Expropriation Law
	5.	5	Law	s related to usage of natural resources
	5.	6	Wor	ld Bank Safeguards Policies
		5.6	.1	General
		5.6	.2	Key Principles
		5.6	.3	Eligibility for Benefits
		5.6	.4	Replacement Costs
	5.	7	Wor	ld Bank Procedures for Land Acquisition and Resettlement51
	5.	8	Polio	cy Provisions Specific to the Project53
		5.8	.1	Establishing an eligibility cut-off date53
		5.8	.2	Compensation for land at replacement cost
		5.8	.3	Compensation for structures and other assets at replacement cost
		5.8	.4	Transitional assistance for displaced households
		5.8	.5	Transitional assistance for displaced businesses
		5.8	.6	Assistance to squatters or others lacking title or legal rights
		5.8	.7	Assistance to shareholders or labours55
		5.8	.8	Assistance to affected members of vulnerable groups
		5.8	.9	Restoration of public or community facilities and services
	5.	9	Disc	repancies between Lebanese Law and World Bank Policy
6		COI	MPE	NSATION ENTITLEMENTS60
	6.	1	Polio	cy and Principles of Compensation Entitlement60
	6.	2	Com	pensation Rates
	6.	3	Enti	tlements
		6.3	.1	Land Ownership
		6.3	.2	Assets
		6.3	.3	Field Crops64
		6.3	.4	Perennial Crops

	6.3	.5	Non-Residential PAPs6	54
	6.3	.6	Non-Owner Use6	5
	6.3.7		Loss of Income and Loss of Livelihood6	55
	6.3	.8	Consideration of Foreign Nationals6	6
	6.3	.9	Other Costs	6
	6.4	Ent	itlement Matrix6	6
7	INS	STIT	UTIONAL ARRANGEMENTS7	0
	7.1	CDF	R Expropriation Department (ED)7	'0
	7.2	Rec	juired Documentation	'0
	7.3	Exp	propriation Commission	'1
	7.4	Арр	peals Committee	'2
	7.5	Cor	npensation Payment	'2
	7.6	Dire	ectorate of Land Registration and Cadastre7	'5
	7.7	Pro	ject Information Centre (Community Liaison Office)	'5
	7.8	NG	OS and CBOS	'6
	7.9	Sur	nmary of Agency Roles and Responsibilities	'7
8	IM	PLE	MENTATION PROGRAMME7	8
	8.1	Pro	gramme Stages	'8
	8.2	Not	ification and Disclosure	'8
	8.3	Lan	d and Asset Valuation	'9
	8.4	Арр	beal 8	30
	8.5	Grie	evance Redress	31
	8.6	Cor	npletion and Taking Over	32
	8.7	Add	Iressing the Needs of Vulnerable Groups8	3
	8.8	RAF	P Implementation Monitoring and Evaluation8	3
	8.8	.1	Implementation Monitoring8	}4
	8.8	.2	Implementation Evaluation8	36
	8.8	.3	Implementation Monitoring and Evaluation Reporting	37
	8.9	Pro	ject Implementation Schedule8	8
9	PU	BLI	C CONSULTATION AND INFORMATION DISCLOSURE8	9
	9.1	Pub	lic Consultations Process	39
	9.2	Issu	ues raised and responses provided of third round consultation	92
	9.3	Cor	nsultation arrangements during implementation9	)2
	9.4	Info	ormation disclosure and local access to information	)3

10 RESI	ETTLEMENT COST AND BUDGET	94
10.1	Basis of Costs	94
10.2	Valuation of Lands Acquisition	94
10.3	Valuation of Structures	94
10.4	Loss of Field Crops	95
10.5	Valuation of Trees	95
10.6	Other land Attachment Assets	97
10.7	Summary of Resettlement Costs	97

#### APPENDIX A: RECORDS OF PUBLIC CONSULTATIONS

## LIST OF TABLES

Table 2—1: Heritage Sites in Bisri Reservoir    9
Table 2—2: Administrative Divisions within the Project Area
Table 2—3: Bisri Project Municipalities in Municipal Federations       15
Table 2-4: Estimated Distribution of Land Use within Expropriated Area
Table 3—1: Prime Contacts for Tracing Landowners
Table 3—2: Landownerships by Village
Table 3—3: Places of Residence of Non-Local Landowners       29
Table 3—4: Landownership and Livelihood
Table 3—5: Landowners Final Thoughts
Table 3—6: Vulnerable Groups
Table 4–1: Extent of Land Take within the Reservoir Area
Table 4—2: Future Land Use within the Project Area
Table 4—3:Type and Use of Lands to be Taken
Table 4—4: Structural Assets to be Affected
Table 4—5: Estimated Areas of Field Crops
·
Table 4—6: Estimated Numbers of Trees
Table 4—6: Estimated Numbers of Trees
Table 4—6: Estimated Numbers of Trees39Table 4—7: Other Lands Attachments Assets40
Table 4—6: Estimated Numbers of Trees39Table 4—7: Other Lands Attachments Assets40Table 4—8: Project Affected Persons41
Table 4—6: Estimated Numbers of Trees39Table 4—7: Other Lands Attachments Assets40Table 4—8: Project Affected Persons41Table 4—9: Residence and Property Tenancy in the Project Area42
Table 4—6: Estimated Numbers of Trees39Table 4—7: Other Lands Attachments Assets40Table 4—8: Project Affected Persons41Table 4—9: Residence and Property Tenancy in the Project Area42Table 4—10: Active and Non-Active Population in the Project Area43
Table 4—6: Estimated Numbers of Trees39Table 4—7: Other Lands Attachments Assets40Table 4—8: Project Affected Persons41Table 4—9: Residence and Property Tenancy in the Project Area42Table 4—10: Active and Non-Active Population in the Project Area43Table 4—11: Foreign Population and Workers in the Project Area43
Table 4—6: Estimated Numbers of Trees39Table 4—7: Other Lands Attachments Assets40Table 4—8: Project Affected Persons41Table 4—9: Residence and Property Tenancy in the Project Area42Table 4—10: Active and Non-Active Population in the Project Area43Table 4—11: Foreign Population and Workers in the Project Area43Table 4—12: Residency Time of Foreign Workers in the Project Area44
Table 4—6: Estimated Numbers of Trees39Table 4—7: Other Lands Attachments Assets40Table 4—8: Project Affected Persons41Table 4—9: Residence and Property Tenancy in the Project Area42Table 4—10: Active and Non-Active Population in the Project Area43Table 4—11: Foreign Population and Workers in the Project Area43Table 4—12: Residency Time of Foreign Workers in the Project Area44Table 4—13: Occupational Activities of Foreign Workers44
Table 4—6: Estimated Numbers of Trees39Table 4—7: Other Lands Attachments Assets40Table 4—8: Project Affected Persons41Table 4—9: Residence and Property Tenancy in the Project Area42Table 4—10: Active and Non-Active Population in the Project Area43Table 4—11: Foreign Population and Workers in the Project Area43Table 4—12: Residency Time of Foreign Workers in the Project Area44Table 4—13: Occupational Activities of Foreign Workers44Table 4—14: Destination of Preference of Foreign Workers when Displaced45

Table 6—1: Indicative Compensation Rates       6	1
Table 6—2: Bisri Valley Foreign Population and Refugees Distribution	6
Table 6—3: Entitlement Matrix 6	8
Table 7—1: NGOs and CBOs in the Bisri Area7	'7
Table 7—2: Role and Responsibilities for RAP Implementation         7	'7
Table 8—1: RAP Implementation Monitoring and Evaluation Reporting	57
Table 8—2: Project Implementation Schedule       8	8
Table 9—1: Summary of Consultation Sessions       9	0
Table 10—1: Estimated Lands Valuation9	14
Table 10—2: Estimated Structural Assets Valuation       9	15
Table 10—3: Estimated Costs for Field Crops       9	15
Table 10—4: Estimated Costs for Compensating for Trees       9	16
Table 10—5: Estimated Costs for Other Land Attachment Assets       9	17
Table 10—6: Total Project Resettlement Budget9	8

## LIST OF FIGURES

Page
Figure 2—1: Location of the Bisri Scheme6
Figure 2–2: Bisri Dam and Reservoir on Nahr Bisri7
Figure 2—3: Typical Landscape and Scenery of the Bisri Area
Figure 2–4: Location of Heritage Sites within Bisri Reservoir
Figure 2—5: Photographs of MarjBisri 11
Figure 2—6: Images of Mar Moussa el-Habchi Church and Ste-Sophia Monastery 12
Figure 2–7: Cadastral Regions of the Bisri Project
Figure 2—8: Current Land Use within Bisri Reservoir and Buffer Zone from GE Imagery17
Figure 2—9: Current Land Utilisation within Bisri Reservoir18
Figure 3—1: Population Distribution by Gender (Feb. 2014)
Figure 3—2: Population Distribution by Age(Feb.2014)
Figure 3—3: Nationality of Surveyed Residents(Feb. 2014)
Figure 3—4: Education Level of Resident PAPs 22
Figure 3—5: Participation of Households in Different Types of Farming
Figure 3—6: Population distribution by monthly income (\$)
Figure 3—7: Main Source of Domestic Water 25
Figure 3—8: Sewage Disposal Methods 25
Figure 3—9: Households Lacking Standard Domestic Equipment
Figure 3—10: Unavailable belongings in Interviewed Households
Figure 4—1: Distribution of Landowners by Cadastral Regions
Figure 4–2: Distribution of Residential Houses by Caza
Figure 4—3: Type of Dwelling
Figure 4—4: Economic Activities
Figure 7—1: The Lebanese Expropriation Procedure
Figure 8–1: RAP Independent Monitoring Reporting Structure

## ABBREVIATIONS AND ACRONYMS

AC	Appeals Committee
BMLWE	Beirut and Mount Lebanon Water Establishment
BSP	Benefits Sharing Programme
C&CP	Consultation and Communication Programme
CBO	Community-Based Organisation
CDR	Council for Development and Reconstruction
CITES	Convention on International Trade in Endangered Species
СоМ	Council of Ministers
DGA	Directorate General of Antiquities
DLRC	Directorate of Land Registration and Cadastre
DPF	Displaced People Fund
d/s	Downstream
EC	Expropriation Commission
ED	Expropriation Department
ESIA	Environmental and Social Impact Assessment
GBWSAP	Greater Beirut Water Supply Augmentation Project
GoL	Government of Lebanon
GRM	Grievance Redress Mechanism
HEP	Hydro-electric Plant
IUCN	International Union for Conservation of Nature
km	kilometre
LL	Lebanese Pound
m	metre
masl	metres above sea level
M&E	Monitoring and Evaluation
MEW	Ministry of Energy and Water
MoF	Ministry of Finance
NGO	Non-Governmental Organization
OP	Operating Procedure (World Bank)
PAP	Project Affected Person
PIU	Project Implementation Unit
PoA	Power of Attorney

PoE	Panel of Experts
PDESIA	Preliminary Draft Environmental Social Impact Assessment
PIC	Project Information Centre
RAP	Resettlement Action Plan
UNHCR	United Nations High Commission for Refugees
u/s	Upstream
WB	World Bank

## **EXECUTIVE SUMMARY**

#### INTRODUCTION

The Greater Beirut Water Supply Augmentation Project (GBWSAP) proposal to construct a dam and reservoir has the advantage that no significant settlements lie within the area to be inundated or within at least 500 m of the expected reservoir shoreline. While land take will be extensive within the proposed area to be expropriated, some 570 ha, residential properties are few and there are no commercial or industrial premises and no significant public infrastructure or community facilities within the impoundment area. In total, there are some 966 separate cadastral plots, within these 570 ha, that will be expropriated from 861 landowners, including 135 building structures which could be residential, water tanks, storage rooms, generator rooms, religious places, or animal refuge. The occupied residential accommodations house seasonal farm workers, mostly non-Lebanese, that will need to be relocated. Twenty six designated archaeological sites and one heritage site, within the area to be expropriated were found.

Land take and resettlement will also occur for other project activities and associated infrastructure such as the distribution lines and access road in the lower catchment along the conveyor line. There will be a need to expropriate a total of 7.5 ha of lands that are included already into the 570 ha, for the purpose of the conveyor line downstream.

The objectives of the Resettlement Action Plan (RAP) are:

- To identify affected people and the scale of the impacts caused by expropriation;
- To identify compensation entitlements;
- To establish a legal and policy framework for the programme that will ensure that all losses incurred by the taking of the land are fully compensated;
- To ensure that the applicable Expropriation Procedures are well defined;
- To identify the appropriate structure for implementation and programme stages; and,
- To identify the means by which RAP implementation will be monitored.

The project held a series of Public Consultation Sessions to inform the PAPs of the resettlement impacts and their mitigation measures; and to allow them to participate and air their opinions. The primary concerns of the PAPs, relating to expropriation and resettlement, were:

- The need to preserve archaeological, historic and cultural heritage;
- The adopted policies for lands expropriation;
- The fairness and means of the compensations and,
- The process of appeal.

#### **PROJECT DESCRIPTION**

To overcome increasing severe shortages in public water supply, the GoL through the CDR, the MEW, and the BMLWE, has initiated the Greater Beirut Water Supply Augmentation Project (GBWSAP) to identify the most significant environmentally and socially acceptable, technically viable and economically efficient alternative to the

medium and long term provision of potable quality water throughout the Greater Beirut Area. There are lands that will be taken, from their private owners, to accommodate the various structures of the project, affecting local people in their settlements, lands and assets.

With this perspective, the Resettlement Action Plan (RAP) addresses issues related to Expropriation, Resettlement and Compensation covering the Bisri site, where GBWSAP main components will be built and consisting of:

- The upper catchment containing the inundation area (398ha), and a reservoir that extends for about 4 km upstream of the dam axis on Nahr Bisri;
- The lower catchment downstream incorporating the associated infrastructure, access roads and pipelines leading to the existing Awali Hydo-Power Plant; and
- A 15 m horizontal buffer zone around the periphery of the reservoir to allow for a shoreline access road and about 700 m downstream of the dam, to allow for the construction of appurtenances and appropriate security.

The coverage of inundation and the expropriation limit, will affect lands from 9 municipalities together with 6 other cadastral regions as shown in the Table below.

Caza	Municipality	Cadastral Region
Chouf	Mazraat El Dahr	Mazraat El Dahr
	Bsaba	Bsaba
	Mazraat El Chouf	Mazraat El Chouf
	Aamatour	Aamatour
	Bater	Bater
	Administered by the Ka'emMaqam	Khirbet Bisri and Deir-el-Mkhaless
Jezzine	Midane	Midane
	Benouati	Benouati
	Aariye	Aariye
	Bkassine	Bkassine
	Administered by the Ka'emMaqam	Bisri, Harf, Ghbatiyeh, and Bhannine

#### Administrative Divisions within the Project Area

The current lands distribution, that is broken down into lands use categories, is below:

Land Use	Approximate Area - ha	% of Total expropriation
Irrigated Agricultural Fields at minimum distance of 100m of river	148	26%
Natural bush vegetation sloped	131	23%
Natural bush vegetation flat	105	18%
Other open rocky and steep slopes lands	99	17%
Accessible Natural Pine Woodlands	82	14%
Poly-tunnels	4	0.7%
Built-up Areas	1	0.2%
Total	570	100%

#### **Estimated Distribution of Land Use within Expropriated Area**

#### SOCIAL BASELINE CONDITIONS

The Households and Landowners Surveys were carried out in February to April 2014 based on the finalized project design and expropriation limits along with well-identified plots ownership titles.

In the context of the RAP, Project Affected Person (PAP) is defined as any person, residing or not residing in the project area, that will be impacted negatively and lose their land, livelihood, or asset. The affected communities are divided into Residential PAPs, Non-Residential PAPs, and Vulnerable Groups.

The surveys disclosed the following results:

- There are total of 238 residents that were identified by the Household Survey. Of these 238, there are 17 Lebanese landowner Residents, 47 Lebanese tenant residents who are Non-owners and the other 174 are all non-Lebanese residents with or without a rental contract.
- As identified by the Landowners Survey, there are estimated 861 Lebanese landowners that will be affected by the Project, 6 of whom reside in the Valley with their family members (totalling 17 residents as mentioned above), 90 are considered Non-absentee Landowners1 and the remaining 765 are considered as Absentee Landowners, according to the below mentioned definition.
- Number, category and distribution of Project Affected Persons are given in Table below.

<sup>&</sup>lt;sup>1</sup>Non-Absentee Landowners are those, not living in the expropriated area, and where at least one of the following criteria applies i) do rely on the land for their income or livelihood or ii) do live in the villages surrounding the valley i.e the Project Catchment Area..

	Residents within the expropriation limits					La (ho			
	Leba	nese	Non Lebanese	se J		t :rs	ees	Ň	AL
District	Landowners	Non-Owners	Residents	тота		Resident Landowne	Non-Absentees	Absentees	TOTAL
Chouf	15	17	123	155		5	68	509	582
Jezzine	2	30	51	83		1	22	256	279
TOTAL	17	47	174	238		6	90	765	861

#### **Project Affected Persons**

- The majority of resident and Non-absentee Landowners employ seasonal workers to carry out agricultural activities that is the main occupational sector for resident people;
- There was a 50% gender split between female and male and 55% of the age group were adults2;
- Not all workers receive health insurance3 and since there is no unemployment welfare, the labour force depends on employment for health benefit;
- The whole of the project area is given over to agricultural activity which includes open fields variously tilled, cropped, laid fallow or under poly-tunnels. The majority of the trees are Oak, Citrus, Pine, and Olives; while flowers and strawberries are grown in poly-tunnels;
- There are no industrial or non-agricultural commercial enterprises within the area to be expropriate;
- The 90% of active resident population works in the agriculture with the 60% of workers earning less than 500\$per month;
- There is very little access to public utility services within the reservoir area such as domestic water source, public sewerage connection, electricity supply and solid waste disposal;
- The Social Survey has identified that un-contractual workers and property tenants with no legal right as the most vulnerable group. The distribution of persons into each group and their level of vulnerability are given in details in Social Baseline Conditions Section of the present report.

#### **PROJECT IMPACTS**

The development of dams always involves the permanent occupation of land, not only for dam construction and reservoir impoundment, but also for new access roads. Land acquisition will result in resettlement of displaced PAPs, relocation of their businesses and rehabilitation of their livelihoods. Road construction will open up poorly accessible remote areas, affording them better access to regional centres, government facilities and

<sup>&</sup>lt;sup>2</sup>Adults range between 18 and 65

<sup>&</sup>lt;sup>3</sup>NSSF (National Social Security Fund) is a health insurance and end-of service pension

public services. However, this might have a downside such as abuse of existing communities, landscape and ecology.

The Expropriation File along with the 2014 Socio-economic and Landowners Surveys have allowed to identify and quantify the impacts generated over people and their properties as a result of land and asset acquisition and that need to be mitigated, as presented here after.

**Magnitude of Land Take:** While the 69% of lands to be expropriated will be taken from the Chouf Caza, only 31% will be taken from Jezzine Caza. Among the cadastral regions, Aamatour and Mazraat El-Chouf will be heavily affected by the land takes with total of 54% of Project total lands to be expropriated. The split of land take between cadastral regions is shown in the table below.

Casa	Cadastral Region	No. Plots	No. of plots totally expropriated	No. of plots partially expropriate d	Expropriated Area (ha)	% Area Expropriated
	Aamatour	310	279	31	160	31%
uf	Mazraat El Chouf	277	225	52	120	23%
Chouf	Mazraat El Dahr	55	36	19	42	8%
0	All others	39	15	24	36	7%
Ch	ouf Sub-Total	681	555	126	358	69%
Ø	Midane	80	70	10	48	9%
zzine	Harf	69	64	5	46	9%
Jezi	Bisri	74	62	12	44	9%
	All others	62	35	27	21	4%
Jez	zine Sub-Total	285	231	54	159	31%
Expropriation Grand Total		966	786 180		517	100%
"Do	omaine Publique" (rive	er + road	s)		53	
То	tal Land take				570	

#### Extent of Land Take within the Reservoir Area

**Current Land Use:** The lands to be taken vary in type, ownerships and use. While the "Domaine Publique" Lands total an area of 53 ha, 517 ha of lands will be taken to their private owners. The Table below summarises the type, use and areas of lands that will be affected.

		Ownership			
Land use and cover	Total m <sup>2</sup>	Public m <sup>2</sup>	Private m <sup>2</sup>		
Irrigated Agricultural Fields at distance of >100m from river	1,480,000	51,874	1,428,126		
Other open and rocky with steep slopes lands	990,000	31,515	958,485		
Natural bush vegetation flat	1,050,000	322,610	727,390		
Accessible Natural Pine Woodlands	820,000	42,015	777,985		
Natural bush vegetation sloped	1,310,000	82,089	1,227,911		
TOTAL*	5,650,000	530,102	5,119,898		

#### Type and Use of Lands to be Taken

\* the total area does not include the 1 and 4ha of Built-up area and Poly-Tunnels that are included under the structures and other attachments categories respectively shown here after.

**Structures:** There are total of 134 structures to be demolished and one church to be relocated as a result of the Project. While 49 residential dwellings are inhabited the remaining are either empty or non-residential structures, such as animal shelters, agricultural warehouses, etc. Table below summarises the number type use and areas of the structures that will be affected.

#### Structural Assets Affected

Structural Asset	Nr	m²
Residential Structures inhabited	49	3,349
Empty Structures	26	2,902
Non-residential structures including one church	60	3,877
TOTAL	135	10,128

**Field Crops:** Seasonal field crops could be either found covered under poly-tunnels mainly strawberry and flowers plantations or un-covered vegetables that accounts for the largest field crops area as shown in Table below.

#### **Field Crops**

Field Crops	m²
Strawberry under Poly-tunnels metal – plastics	40,000
Rose and other Flowers under Poly-tunnels metal - plastics	27,000
Open Field crops (Tomato, Lettuce , fava bean, cabbages and others)	200,000
Total	267,000

**Trees:** There are total of 110,814 trees that will be cut from the Valley. These include 28,737 young trees and 82,077 mature trees. Details of types and number of trees that will be cut are given under Project Impacts Section.

**Land attachments:** There are also other assets that could be attached to the lands and that will be affected by the Land Take. These include all equipment and assets

that are primarily related for servicing the major occupation sectors into the Valley that are the plant and animal production sectors. Table below provides the quantities of the lands attached assets.

Other Land attachments	Unit	Quantity
Water ground tank, concrete	cubic meter	985
Water tank, elevated, plastic on metal frame	cubic meter	910
Poly-tunnels, metal and plastic	square meter	40,000
Agricultural and irrigation Equipment *	square meter	227,000
Animal shed, concrete walls and floor	square meter	2,220
Metal overhead Pergola	square meter	115
Metal pipes	linear meter	65
Metal wired fence	linear meter	1,680
Water channel, open, concrete	linear meter	990

#### **Other Land attachments**

\* for total area cover refer to field crops area.

**Property tenancy:** The 2014 Social Survey has revealed that 35households are non-Lebanese (totalling 174 persons) of which 34 households (housing 165 persons) have no legal Tenancy Right. Similarly; the 8 counted Lebanese non-owner-households (totalling 47 persons) have no Tenancy rights to the property they occupy, and as such none of these is protected under the Lebanese law. Table below summarises the Impact over Properties Tenancy in the valley.

#### Impact over Tenancy Rights

	Nr Households				Nr of Persons			
TENANCY RIGHT	Lebanese	Other- Arabs	Total		Lebanese	Other- Arabs	Total	
Resident-Owner	6	0	6		17	0	17	
Resident-Renter	0	1	1		0	9	9	
Resident Upon Mutual Agreement	8	34	42		47	165	212	
TOTAL	14	35	49		64	174	238	

**Employment:** Of the total 238 Valley residents, there are 103 who compose the working force, of which 39 are Lebanese and the remaining 64 are non-Lebanese. The 87% of the working force is employed as skilled agricultural and fishery workers as shown below.

EMPLOYMENT (Number of individuals affected)	Lebanese	Other-Arabs	GRAND TOTAL
Skilled agricultural and fishery workers	30	60	90
other Working force	9	4	13
TOTAL	39	64	103

#### **Impact over Employment**

**Foreigners:** All 174 foreigners reside in the project area. Among these, 64 are part of the working force in the valley. Some of them are refugees and some others are not. The details are shown in Table below.

#### **Impact over Resident Foreign Population**

Number of people	Total foreigners	Of them total Working Foreigners		
Non-Refugees	72	36		
Refugees Registered with UNCHR	79	25		
Refugees Not Registered with UNHCR	23	3		
GRAND TOTAL	174	64		

**Summary of all impacts:** Table below summarises the magnitude of impacts as presented above, due to the Lands take over people, their rights, assets, lands, employment and other attachments.

#### **Summary of Resettlement Impacts**

Summary of Resettlement Impact	Land ha	Structures Nr	Trees Nr	Field Crops m <sup>2</sup>	Owners Nr	Tenants Nr	Workers Nr
Reservoir area including all buffer zone around	485	119	107,426	186,000	789	187	89
Dam foot print	29	12	1192	67,000	23	34	14
Associated facilities: transmission line, access road*	56	4	2196	14,000	49	0	0
TOTAL	570	135	110,814	267,000	861	221	103

\*Although Power Plant location and area are yet to be finalised by the Dam Designer, it has been estimated that the plant will require an area of about 10,000 m2 that are not included in the above total land area.

#### EXISTING LEGAL AND POLICY FRAMEWORK

The prime legislative instrument for expropriation is the 1991 Expropriation Law 58, which authorises expropriation of private property in the public interest where deemed to be for the public utility, and only in exchange of fair and adequate compensation. It provides for the determination of compensation and appeals procedure for dispute

resolution. Therefore; the Lebanese government may pay an interim amount before the appeal process has been completed while leaving the payment of balance amount until the Appeal Committee decision.

In accordance with CDR policy, and while simultaneously complying with GoL procedures, the assessment needs to follow the requirements of World Bank Policy on Involuntary Resettlement OP 4.12 to render it acceptable for any future funding. But there are some significant issues upon which current local practice deviates from Bank requirements and the Consultant proposes the following measures to resolve them:

Discrepancy	Gap-Filling Measures for Bisri		
Stakeholder Consultations	<ul> <li>Stakeholder consultations have been held in project affected villages and in Beirut.</li> </ul>		
	• A Project Information Centre (PIC) will be established.		
	• Public consultations have been held to elicit PAP participation.		
PAP Participation	• A dedicated phone line for consultation sessions has been announced in the Press.		
Compensation Terms	All compensation value will be determined based on ful replacement cost of affected assets.		
Grievance Redress	<ul> <li>To make Appeal more accessible to poor PAPs, for those whose total landholding is less than 1,000 m<sup>2</sup> or their total associated value less than LL 10 million, the project will pay the Appeal fee and the cost of legal representation.</li> </ul>		
PAPs without Title	<ul> <li>PAPs without title have been identified by a 100% household survey and appropriate payments will be made via the title- holder, with PAPs asked to sign to confirm receipt.</li> </ul>		

#### **Discrepancies and Gap-Filling Measures**

### **COMPENSATION ENTITLEMENTS**

Compensation is paid in cash, provided it is adequate, and paid in time and in full. Bank funded projects are expected to compensate all persons affected by the project and for all losses of assets and investments (e.g lands, structures, trees, fixtures, lands attachments, etc.). In accordance with Lebanese expropriation procedures, rates of compensation shall be determined by the Expropriation Commission (EC) upon the receipt of the approved-on Expropriation Decree. Meanwhile indicative compensation rates4, provided by ED at the CDR, are shown in Tables below just for guidance and will not commit neither CDR nor the PAPs, as the final rates will be established based on the EC assessment and valuation.

<sup>&</sup>lt;sup>4</sup> The compensation rates in the RAP were determined based on the existing prevailing market prices of affected assets. The actual compensation rate will be determined by the Expropriation Commission based on the market price at the time of actual expropriation. The Government of Lebanon will cover the difference in case the actual compensation rates are higher than the existing one in this RAP.

#### **Compensation Rates**

LAND				
Accessible Natural Pine woodland				
Irrigated Agricultural field, Riparian to river		50,000		
Irrigated Agricultural field, <100m from river		40,000		
Irrigated Agricultural field, >100 m from river		40,000		
Abandoned agricultural land		40,000		
Other open land, good soil cover, flat		40,000		
Other natural woodland		40,000		
Natural bush vegetation, flat		40,000		
Other open land, poor soil cover, sloped		30,000		
Natural bush vegetation, sloped		30,000		
Other open rocky and steep slopes lands		20,000		
STRUCTURE		LBP/m <sup>2</sup>		
New house		500,000		
Basic house, concrete		100,000		
Old house renovated		100,000		
Storage room, concrete		50,000		
Old degrading house		50,000		
Old house				
Concrete shelter for Agricultural workers				
Shelter, wood, plastic				
Animal shed, concrete walls and floor				
Tent, cloth				
Land Attachments Assets	Unit	LBP		
Water ground tank, concrete	cubic meter	100,000		
Water tank, elevated, plastic on metal frame	cubic meter	600,000		
Metal mounted shelter square meter				
Metal overhead Pergola square meter				
Metal pipes linear meter				
Water channel, open, concrete linear meter				
Animal enclosure, wire netting, earth floor linear meter				
Metal wired fence linear meter				
Razor wire linear meter				
Agricultural and Irrigation Equipments square meter				
Poly-tunnel, metal, plastic, square meter				

FIELD CROPS		LBP/m <sup>2</sup>
Rose		50,000
Other Flowers		50,000
Strawberry		20,000
Tomato		20,000
Lettuce		20,000
Cabbage		20,000
Grape Vine		10,000
Sweet Pepper		10,000
Basil		10,000
Grains		5,000
	LBP/Tre	e
TREES	Young	Mature
Pine	150,000	400,000
Oak	150,000	400,000
Poplar	40,000	75,000
Cypress	40,000	75,000
Cactus	40,000	75,000
Willow	40,000	75,000
TREE CROPS	LBP/Tre	e
	Young	Mature
Olive	300,000	750,000
Mango	200,000	750,000
Chestnut	200,000	750,000
Date Palm	200,000	750,000
Pistachio	150,000	300,000
Almond	150,000	400,000
Kiwi	150,000	400,000
Loquat	150,000	400,000
Peach	150,000	400,000
Pomegranate	150,000	400,000
Avocado	150,000	400,000
Pear	150,000	400,000
Orange	150,000	400,000
Apple	150,000	400,000
Fig	150,000	400,000

Lemon	150,000	400,000
Apricot	150,000	400,000
Sumac	150,000	400,000
Pomelo	150,000	400,000
Other Trees	150,000	400,000

To prevent opportunistic migration into the Project Area, for the purpose of claiming compensation or other assistance, a cut-off date of Eligibility to compensation has been set as of <u>March 20, 2014<sup>5</sup></u>. Local people in the project areas have been well informed about this through public announcement of the cut-off date in local newspapers. Establishing an official cut-off date for the project provides the primary basis for determining who is eligible and for what compensation. Eligibility for compensation for the losses occurring and status of persons affected, with the compensation basis are presented in Table below.

<sup>&</sup>lt;sup>5</sup> Pleasee see the Appendix A for the advertisement

#### **Entitlement Matrix**

Eligible Persons		Nr of households/persons	Loss of:	Compensation Payable
Liv <u>be</u> do Ian Iive	esident Landowners ving in the <u>area to</u> <u>expropriated</u> and rely on owned nd for their relihood	6/17	Land House Structure Trees Crops other assets livelihood	<ul> <li>PAPs shall be compensated at the replacement cost as estimated by the EC for:</li> <li>Iand loss and disturbance of livelihood;</li> <li>Transitional allowance for moving of household and belongings;</li> <li>income and loss of earnings;</li> <li>costs incurred for improving the property assets and land productivity;</li> <li>rehabilitation that is sufficient to enable PAP to re-establish in similar condition;</li> <li>allowances for continued post project use of any lands at existing levels of productivity;</li> <li>assistance of replacing and transition costs to new location for PAP's movable goods and assets.</li> </ul>
Lar S S S S S S S S S S S S S S S S S S S	on-absentee ndowners here at least one of ese two criteria plies: .iving in the <i>Project</i> <i>tchment area</i> lo rely on owned nd for their relihood	90/-	Land Structure Trees Crops other assets livelihood	<ul> <li><u>PAPs shall be compensated at the replacement cost as estimated by the EC for:</u></li> <li>land loss and disturbance of livelihood;</li> <li>income and loss of earnings;</li> <li>costs incurred for improving the property assets and land productivity;</li> <li>rehabilitation that is sufficient to enable PAP to re-establish in similar condition;</li> <li>allowances for continued post project use of any lands at existing levels of productivity;</li> <li>assistance of replacing and transition costs to new location for PAP's movable goods and assets.</li> </ul>
	osentee ndowners	765/-	Land other assets	<ul> <li><u>PAPs shall be compensated at the replacement cost as estimated by the EC for:</u></li> <li>- land loss ;</li> <li>- consequential loss of any land's asset.</li> </ul>
Tot	tal of Landowners	861/17		

Eligible Persons			Nr of households/persons	Loss of:	Compensation Payable
		-Owner dents	8/47	House Structure Trees Crops other assets livelihood	<ul> <li>PAPs shall be compensated at the replacement cost as estimated by the EC for the housing tenancy:</li> <li>those with Tenancy post-1991 contract at a rate of 3 months payment and landlord is instructed to return all in-advance money received to tenant;</li> <li>those with no Formal Tenancy Contract for the incurred costs for improvement brought to the land and property as valued by the EC as a case-by-case basis;</li> <li>'PAPs shall be compensated at the replacement cost as estimated by the EC for other than housing:</li> <li>any consequential loss of trees and crops and other land attachments;</li> <li>assistance to recover livelihood and rehabilitation.</li> <li>assistance of replacing and transition costs to new location for PAP's movable goods and assets.</li> </ul>
S	Labor residents	Non refugees	7/36	Job Full timer / Part timer and Shelter	<ul> <li><u>PAPs shall be compensated for Jobs loss as it follows:</u></li> <li>loss of income of full timer at a rate of 10\$ daily for total of 156 days.</li> <li>loss of income of part timer for 3-month-payment based on their currently received monthly wage.</li> <li><u>PAPs shall be compensated for shelter loss as it follows:</u></li> <li>those with Tenancy post-1991 contract at a rate of 3 months payment and landlord is instructed to return all in-advance money received to tenant;</li> <li>those with no Formal Tenancy Contract for the incurred costs for improvement brought to the land and property as valued by the EC as a case-by-case basis.</li> </ul>
Foreigners		Refugees	4/28	Shelter	Project will Provide assistance to get PAPs connected to the UNHCR.
For	Non Labor residents	Non refugees	7/36	Shelter	<ul> <li><u>PAPs shall be compensated for shelter loss as it follows:</u></li> <li>those with Tenancy post-1991 contract at a rate of 3 months payment and landlord is instructed to return all in-advance money received to tenant;</li> <li>those with no Formal Tenancy Contract for the incurred costs for improvement brought to the land and property as valued by the EC as a case-by-case basis.</li> </ul>
		Refugees	17/74		Project will Provide assistance to get PAPs connected to the UNHCR.
		al of residents in Valley*	49/238		

\*the 49/238 Households/persons include the 6/17Resident Landowners, as above. All resident Lebanese Nationals are from 14 Owner and Non-owner households while all foreigners are from 35 households totaling the 49 households.

L12002-0100D-RPT-ENV-04 REV 6

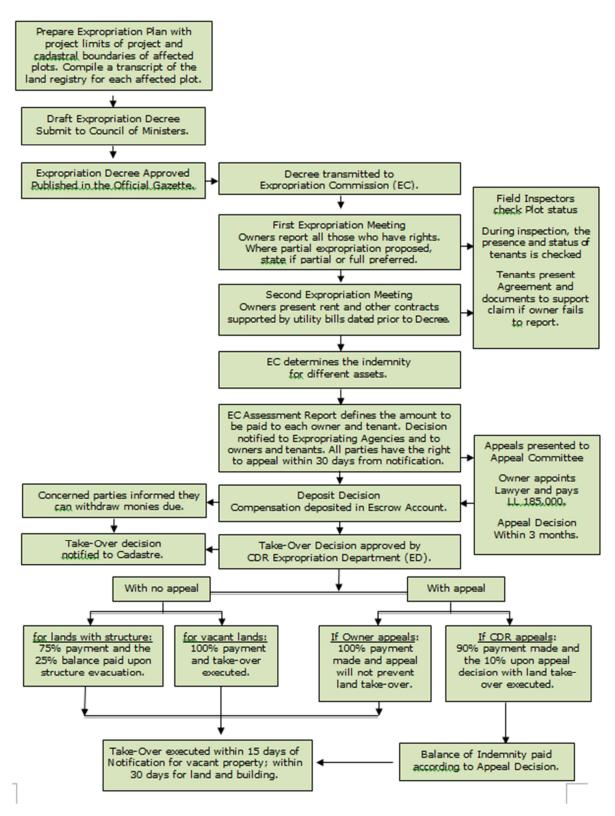
### **IMPLEMENTATION STRUCTURE**

A summary of agency roles and responsibilities for RAP execution is given in the table below.

Stage	Agency	Responsibility		
		Approve final design;		
Final Design/	CDR	<ul> <li>Define land to be acquired;</li> </ul>		
Design Review	CDK	Prepare Resettlement Plan;		
		<ul> <li>Budget for rescue archaeology and building relocation.</li> </ul>		
	PIC of PIU	<ul> <li>Undertake Community liaison and support to PAPs.</li> </ul>		
		Initiate the Expropriation Decree;		
Negotiation	ED within	<ul> <li>Ensure expropriation tasks accord with the Lebanese Law and the World Bank Policy on Involuntary Resettlement OP 4.12;</li> </ul>		
	CDR	<ul> <li>Liaise with project engineers drafting the Decree and the consultant preparing the expropriation files;</li> </ul>		
		Verify expropriation files.		
	СоМ	Approve the Expropriation Decree.		
	EC	Determine all compensations;		
	Municipal Councils	Assist PAPs with grievance redress.		
	Ed of CDR	<ul> <li>Deposit determined indemnity values in escrow accounts;</li> </ul>		
		Takes possession of the property.		
Implementation	ED	Inform beneficiaries of deposition.		
	CDR or PAP	• If required, appeal EC decision to Appeals committee.		
	DLRC			
	ED	• Implementation of RAP, Monitoring and Evaluation activities		
	CDR/SC			
	Appeals Committee	Ultimate determination of disputes.		

#### **Role and Responsibilities for RAP Implementation**

The Expropriation Procedure for Lebanon is illustrated in the figure below.



### IMPLEMENTATION PROGRAMME

Table below predicts the time the Resettlement Action Plan needs to be implemented in its entirety starting from the preparation of the expropriation files to the Expropriation, Compensation, lands Take over and Monitoring of activities, showing who would be involved for what activity.

Activities	Responsible institutions	Actual or predicted time
Landholding and Asset Census	Dam Designer	January 2014
Social Surveys	ESIA/RAP Consultant	February-April 2014
Public Consultations	ESIA/RAP Consultant	April 2014
Disclosure of RAP	ESIA/RAP Consultant	May 31, 2014
Publication of Expropriation Decree	СоМ	After CoM has confirmed financing is secured. (Predicted January 2015)
Publication of EC's Assessment Report	EC	After completion of EC valuation procedures (Predicted April-May 2016)
Assessment open for Appeal	ED, PAPs and AC	30 days from publication of EC's Assessment. Decision with 3 months.
Land Evacuation	CDR supported by the relevant authorities	Total time frame predicted for land take to be 22-24 months from publication of Expropriation Decree. (Completion predicted February-May 2018).
Resettlement	CDR supported by the relevant authorities	15 days after payment for vacant land, 30 days after payment for land with buildings.
Initiation of construction	CDR and Contractor	May 2016
Internal RAP monitoring	CDR, ED and DLRC	One month after the Date of Loan and bi- annually thereafter until land take and resettlement completed.
External RAP monitoring	External Monitoring agency	Six months after the Date of Loan and every six months thereafter until land take and resettlement completed.

#### **Project Implementation Schedule**

#### **RESETTLEMENT COST AND BUDGET**

The Expropriation Department at CDR provided the ESIA/RAP Consultant with General Standards Compensation OF Costs for various lost assets. The information provider insists on the fact that the listed figures are to be considered for general guidance only, while not committing neither CDR nor PAPs, because it is up to the Expropriation Commission (EC), at later stage, to set the final asset value to be compensated. The provided indicative rates, along with various item-quantities that compose the overall operation of Resettlement, are used to estimate the total costs for implementing the whole Resettlement operation of Bisri Project.

As such; the total Cost of Resettlement nears the\$ 171million. These include the costs for acquiring the lands, compensation for all lost assets, restoring the livelihood of affected PAPs, etc. Table below summarises the detailed costs making up the Total Project Resettlement Cost.

#### **Resettlement Total Cost**

Compensation Costs	Total USD
Compensation for Lands to be taken	\$120,751,312
Compensation for Structures to be demolished	\$1,054,590
Compensation for Field crops losses*	\$0
Compensation for Trees losses	\$24,659,727
Compensation for other Lands attachment losses	\$3,763,058
Total for all Compensations	\$150,228,686

\* Construction works shall not be started until field crops season is over.

Other Costs	Total USD
Assistance with resettlement and livelihood re-establishment	\$3,000,000
Benefits Sharing Programme	\$1,500,000
RAP Monitoring and Evaluation	\$500,000
Total for all Other costs	\$5,000,000
Miscellaneous (10%)	\$15,522,869
GRAND TOTAL (USD)	\$170,751,555

## **1 INTRODUCTION**

#### **1.1 Basis for Land Acquisition and Resettlement**

The Greater Beirut Water Supply Augmentation Project (GBWSAP) proposal to construct a dam and reservoir within the Nahr Awali catchment, has the advantage that no significant settlements lie within the area to be inundated or within at least 500 m of the expected reservoir shoreline. While land take will be extensive within the proposed area of inundation, some 570 ha, residential properties are few and there are no commercial or industrial premises and no significant public infrastructure or community facilities within the impoundment area. In total, the Bisri dam Project will need to expropriate some 966 separate cadastral plots from about 861 landowners<sup>6</sup>, including 135 building structures which could be residential, water tanks, storage rooms, generator rooms, religious places, or animal refuges. The occupied residential accommodations at present, that will be affected, are used mainly as houses for seasonal farm workers that will need to be relocated. These workers are mostly non-Lebanese, mainly Syrian, Syrian Kurd, Palestinian and Egyptian, the majority of which may stay on the land till the next planting season.

Twenty six designated archaeological sites and one heritage site, within the area to be expropriated were found. Most remarkably are; one cultural heritage site, a small church, and adjacent monastic remains.

Land take and resettlement will also occur for other project activities and associated infrastructure such as the conveyor distribution lines and access road downstream the proposed dam down to the Awali HEP. The expropriation limits, related to the cut and fill of this conveyor line and the associated road, are being now defined by the Dam Designer as his detailed design is being finalized. These limits confine a total area of about 7.5 ha to be expropriated downstream the dam.

A fundamental principle of resettlement policy, under dam projects, is that it should provide Project Affected Person (PAP) with standards of living at least equivalent to, and preferably better, than their pre-relocation conditions, compensated not only for physical loss but also for discomfort and social loss. Bisri dam when constructed should allow PAPs priority advantage to new economic opportunities such as tourism, fisheries, or increased irrigation, to restore and improve their standard of living. PAPs are expected to be compensated for their loss of livelihood, land take, assets loss and resettlement.

In accordance with the Council of Development and Reconstruction (CDR) policy, the assessment complies with the structure and guidelines of the World Bank Policy on Involuntary Resettlement OP 4.12 as well as with the requirements of the Government of Lebanon (GOL). Involuntary Resettlement (OP/BP 4.12) is one of the five World Bank Safeguard policies that are triggered by the project. The fundamental goals and procedures adopted while planning and executing a land acquisition and resettlement

<sup>&</sup>lt;sup>6</sup>These could be single or multi-owners land plots,

programme for a World Bank assisted project are laid down in OP 4.12<sup>7</sup> on Involuntary Resettlement. Broadly, this has three prime policy objectives:

- Wherever feasible, involuntary resettlement should be avoided or minimised through the pursuit of alternative project designs;
- Where resettlement is unavoidable, this should be conceived and executed as sustainable development by providing sufficient investment to enable displaced persons to share project benefits. Displaced persons should be meaningfully consulted and have opportunities to participate in the planning and implementation of resettlement programmes; and,
- Displaced persons should be assisted in their efforts to improve their livelihoods and standards of living, or at least to restore them, in real terms, to pre-displacement levels or to levels prevailing prior to project implementation, whichever the higher.

When differences exist between the Bank policy on Involuntary Resettlement OP 4.12 and relevant Lebanese laws and regulations, the Bank policy will apply.

For instance a specific problem with Lebanese expropriation Law is that it affords no provision for those who derive a livelihood from land to which they have no title, a category into which the majority of those displaced by the Bisri project fall.

The present RAP will help identifying all key discrepancies between the Lebanese Expropriation Law and the World Bank OP4.12 for the Involuntary Resettlement. It will also propose the filling-the-gaps measures between the two. The details of these deviations and the measures proposed to resolve them for the Bisri Project are given under section 5 of this report.

Under Lebanese Law, compensation for land and asset expropriation and resettlement is made via a single/multiple cash payments, with no provision for land-swaps or other assistance in re-establishing a home or livelihood. Funding agencies, on the other hand, such as the World Bank are usually more considerate and will usually expect PAPs to be compensated for loss of livelihood, even where that livelihood is obtained by working land to which they have no title.

Also, OP 4.12 requires PAPs to be compensated in full before land and assets are taken. Under Lebanese Law, it is possible to appeal the value of the compensation but not the act of expropriation and as such, the appeal of any party will not prevent the execution of the Land take-over decision.

As said earlier, the Resettlement Action Plan (RAP) identifies measures to fill the gaps between the Lebanese expropriation Law and World Bank O.P 4.12 policy. As such, to render the act of expropriation complete and meaningful, the Lebanese procedure of expropriation has to be read in conjunction with these proposed measures, as it will be discussed in further sections of the report.

<sup>&</sup>lt;sup>7</sup> World Bank Operational Policy OP 4.12 *Involuntary Resettlement*, December 2001.

## **1.2 Report Objectives**

The Resettlement Action Plan presents the results of the detailed Cadastral Survey, Socio-economic and Landowners Surveys comprising structured questionnaires for Landowners, Households and agricultural establishments. Furthermore it details all the Policies regarding the Compensation Entitlement and Standards and the Expropriation Procedures to be followed.

The preliminary land use and socio-economic survey for Bisri site undertaken during winter 2013 has been updated by a household Survey held during Winter 2014 that was completed by Landowners Survey two months later. The detailed Cadastral Survey and Assets Census, completed by the Dam Designer, have been the basis for the 2014 Social Surveys. The present RAP builds upon all these findings while the Final Engineering Design that is expected to come to an end in the upcoming months is unlikely to heavily affect the previously mentioned basis of the current RAP.

Therefore and given the work that has now been completed, the objectives of the present report are:

- To identify affected people and the scale of the impacts on lands, residences, assets and activities caused by the expropriation of property;
- To establish a legal and policy framework for the programme that will ensure that all losses incurred by the taking of the land are fully compensated and that they suffer no diminution of livelihood or assets;
- To define the eligibility for compensation and,
- To identify the appropriate structure for implementation and programme stages;
- To define a timeframe for implementation and identify the means by which RAP implementation will be monitored.

#### **1.3 Report Structure**

The present report is action-oriented, but it also accommodates World Bank reporting guidelines. While the present Section 1 briefs the background of the Resettlement Plan, the remaining part of the present report contains two distinct parts; the first comprising Sections 2 to 5 that provides the context of the Resettlement Action Plan(RAP). Section 2 describes the project and its current status, while Section 3 summarises socio-economic status of the affected populations. Section 4 quantifies all the expected project impacts over people and their assets, while Section 5 reviews the legal and policy framework for compensation entitlements and the measures needed to fill the gaps between the Lebanese Law and the World Bank policy.

The second part of the report comprising Sections 6 to 8 discusses the land acquisition and resettlement specific to the project. Section 6 describes the compensation entitlements that should be offered with the preliminary compensation rates, while Sections 7 and 8 respectively deal with RAP institutional arrangements and responsibilities, and the proposed implementation programme. Section 9 reviews the Public Consultation Sessions that were undertaken and Finally Section 10 puts a cost for all the expected impacts of the project in an attempt to estimate the total budget value of the whole resettlement operation.

## **1.4 Completion of Cadastral Records**

In concluding the present chapter it is important to understand the cadastral records on which the findings of the present RAP are based. Responsibility for cadastral mapping and land ownership records lies with the Directorate of Land Registration and Cadastre within the Ministry of Finance, generally referred to as the *Cadastre*. Understandably, this work has prioritised urban areas and suburbs where development has been extensive. Rural areas with little development, such as the Bisri dam and reservoir site, have not been updated. Therefore the Design Consultant has prepared detailed expropriation files along with a Cadastral Survey of the whole area, where all plots limits and ownerships falling under the project expropriation limits have been identified.

# **2 PROJECT DESCRIPTION**

# 2.1 Introduction

This chapter of the RAP provides a brief description of the project background and scope, and discusses the details of the project, its location and geographical setting, the nature of the land to be acquired, and other aspects that impinge on the approach to land expropriation and resettlement.

The potential for dams in Lebanon has long been recognized; **Section 2.2** describes the project background and explains the interface between the GBWSP and GBWSAP. **Section 2.3** describes the present GBWSAP, while **Section 2.4** summarises the prime characteristics of the site. **Section 2.5** lists the administrative divisions and **Section 2.6** discusses the present land use throughout the project area and its surrounding.

# 2.2 **Project Scope and Background**

To overcome increasing severe shortages in public water supply, the Government of Lebanon (GoL) through the Council for Development and Reconstruction (CDR), the Ministry of Energy and Water (MEW), and the Beirut and Mount Lebanon Water Establishment (BMLWE), has initiated the Greater Beirut Water Supply Augmentation Project (GBWSAP) to identify the most significant environmentally and socially acceptable, technically viable and economically efficient alternative to the medium and long term provision of potable quality water throughout the Greater Beirut Area..

The Consultant was assigned the preparation of a detailed action plan for resettling people who live currently in the area to be inundated by the project. With this perspective, the Resettlement Action Plan (RAP) will address expropriation, resettlement and compensation issues covering the Bisri Scheme which consists of the upper catchment containing the inundation area, the Dam site and the lower catchment downstream incorporating the access roads and conveyor pipelines leading to the Awali Hydro-Electric Plant.

# 2.3 **GBWSAP** Description

Bisri site, where the GBWSAP will be constructed, is located some 15 km inland from the Mediterranean coastline at Saida, and 35 km south of central Beirut, as shown in **Error! Reference source not found.**.GBWSAP involves the construction and operation of a series of infrastructure, notably:

- A clay Rock-fill dam of 73m height with 12m and 760m dam crest width and length respectively ,
- An impoundment of c. 398 ha of lands at a normal water level of 461m behind the constructed dam accommodating for a total storage capacity of 125 Mm<sup>3</sup>,
- Twin-1400mm-water conveyor line of c. 4 km length, with a conveyance capacity of 6m<sup>3</sup>/s, transporting the dam water to the Awali Lac downstream, from where

water, of the Dam, will be channelled into the exiting Joun Tunnel until the Takeoff point located upstream Joun HEP,

- On top of the c. 4km buried conveyor line, a service access road of same conveyor length will be constructed together with an access road around the lake as well,
- One small Hydropower Plant (0.2MW) at the feet of Dam and another 8-10MW downstream plant at the discharge of the water transmission line will be constructed.



Figure 2—1: Location of the Bisri Scheme

With a dam basis at an elevation of c.395 m.a.s.l, the reservoir extends for about 4 km upstream of the dam axis on Nahr Bisri, then it forks in southerly and northerly directions for a total approximate length of 2 km each, as illustrated in the following Figure. At mean water level, 468masl, the total storage volume of the reservoir is estimated at 125Mm<sup>3</sup> and the area expected to be inundated is 434ha.

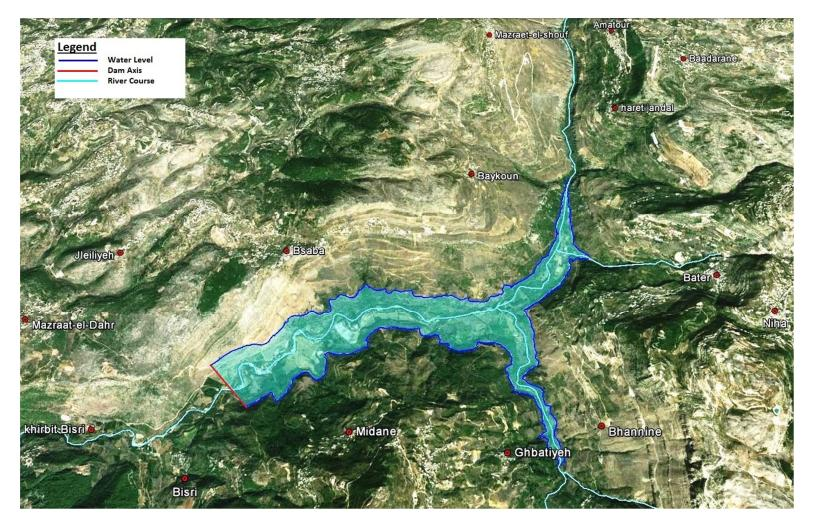


Figure 2–2: Bisri Dam and Reservoir on Nahr Bisri

# 2.4 Site Characteristics

### 2.4.1 Landscape and Topography

The two lobes of Bisri Reservoir formed by Nahr Barouk from the north and Wadi Bhannine from the south together drain a substantial portion of the southern Chouf Mountains. These two watercourses merge at Marj Bisri to form Nahr Bisri, which after a further 5 km becomes Nahr Awali, the name retained thereafter to the sea. Above the dam site on Nahr Bisri the surface water catchment extends to some 215 km<sup>2</sup>. Typical scenery throughout the Bisri reservoir site and adjacent areas is shown in Figure 2–3.

The upper catchment is characterized by the steep slopes and cliffs, with small villages on hilltops and cliff edges. While natural beauty is an important resource, the lack of landscape management and planning control has resulted in severe degradation over the last two decades. In the lower catchment downstream of Bisri Village, the river again occupies a narrow steep sided valley in which agriculture is largely limited to tree-crops grown on terraced slopes. The watercourse provides both the physical and administrative boundary between the Chouf and Jezzine Cazas.



Figure 2–3: Typical Landscape and Scenery of the Bisri Area

### 2.4.2 Archaeology, Historic and Cultural Heritage

By comparison to today's peace and tranquillity, history relates the broad, flat and fertile valley of Nahr Bisri to have been a hive of human and community activity. In Roman times the valley is believed to be the main route from Saida to Damascus, and more recently afforded refuge for religious minorities.

In 2004 and 2005, a Polish-Lebanese team from the Polish Center for Archaeology at the University of Warsaw and the Lebanese Institute of Archaeology, undertook a survey of sites throughout the valley and surrounding hills. As a result, a total of 78 sites were identified, of which 27 fall within the area of expropriation for Bisri Project, as shown in Figure 2-4.

Notwithstanding the large number of sites throughout the Bisri valley, those which are expected to be the most significant are the ones that are listed in the table below.

Site	Description		
The Granite Columns at Marj Bisri	A Roman-Persian era Temple of which four columns and some temenos boundary stones remain visible.		
Marj Bisri Bridge	A single-arched stone bridge believed to date from the Mamluke-Ottoman period.		
Mar Moussa el Habchi	A small vaulted Maronite church dating from the 13th Century, rebuilt authentically in modern times.		
St. Sophia Monastery	Adjacent to Mar Moussa Church but said to predate it, the stables and stable yard, together with one end of a Byzantine wall are all that now remain.		

### Table 2–1: Heritage Sites in Bisri Reservoir<sup>8</sup>

<sup>&</sup>lt;sup>8</sup> Relocation of cultural heritage will be covered by ESIA/ESMP rather than by RAP.

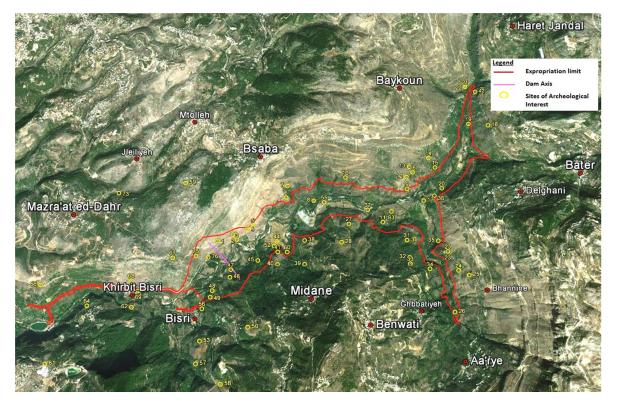


Figure 2–4: Location of Heritage Sites within Bisri Reservoir

#### The Granite Columns

Close to the confluence of Nahr Barouk with Wadi Bhannine lies the Roman Temple of Marj Bisri, believed to be associated with the Temple of Ashmoun, dating back to the 7th Century BC. Originally Phoenician, Ashmoun was constructed over several centuries and shows Roman and Persian influences, with colonnades, mosaics, and the foundations of a Byzantine church. Both Ashmoun and Marj Bisri are believed to lie on the ancient road from Saida to Damascus, used by, among others, Alexander the Great, with Marj Bisri at the crossing point of Nahr Barouk, where it afforded refuse and respite prior to ascending Jebel Niha. The site of Marj Bisri and its immediate vicinity are shown in Figure 2–5.

The visible remains of Marj Bisri are limited to four black granite columns, perhaps the entrance to the main temple, and several large dressed stone blocks exposed in the adjacent river bank, believed to be the wall of the Temenos, the sacred area surrounding the temple. Pottery shreds of both Roman and Persian origin have been found in the vicinity and it is assumed buried remains of other buildings and at least a small village will also be present. With the reservoir full, the Marj Bisri Temple site will be covered by some 30 m of water.

### MarjBisri Historic Bridge

While a bridge over the river, c. 30m from the columns, is thought to have existed since medieval times, the present single-arch structure is believed to date from the Mamluke-Ottoman period (Figure 2-5).



MarjBisri columns



Marj Bisri bridge Figure 2–5: Photographs of MarjBisri

#### Mar Moussa El Habchi Church

Mar Moussa Church, shown in Figure 2—6, is located on the lower slopes of the valley just 200 m from the proposed dam axis, and 75 m from the base of the dam's back slope. While the church is small and unimposing, its importance in local culture and tradition was evident from the concerns raised during public consultation.

The site is believed to have been used for worship since the 13th century, but the church was rebuilt some time ago. Because access is limited to an un-metalled track, services are no longer held other than on Mar Moussa Day, on the last Sunday of August, each year.

Being so close to construction activity, it is expected that the church will be irreparably impacted. The local community has already indicated they wish to see it relocated. Given the nature and relative simplicity of the structure, it will be feasible to dismantle the main features, although the smaller stones in the vaulted roof, which may in any case not predate the present structure, may need to be replaced.





Mar Moussa Church



Engraved lintel over one of the windows



Part of the interior

Remains of the monastery

#### Figure 2–6: Images of Mar Moussa el-Habchi Church and Ste-Sophia Monastery

#### Saint Sophia Monastery

Saint Sophia just 30 m from Mar Moussa Church is thought to predate it. All that is seen today are the walls and arches of what may have been stables. An adjacent thick stone wall, reportedly Byzantine, is believed to be the Monastery boundary wall (Figure 2–6).

### 2.5 Administrative Divisions

The area, directly and irreversibly affected by the construction of Bisri dam and conveyor line and inundated by its impoundment reservoir, spans the jurisdictions of two cazas, 9 municipalities and 15 cadastral regions, as listed in Table 2—2below. The coverage of cadastral regions within the Bisri Dam reservoir and the expropriation limit is shown in Figure 2—7.

Caza	Municipality	Cadastral Region
	Mazraat El Dahr	Mazraat El Dahr
	Bsaba	Bsaba
	Mazraat El Chouf	Mazraat El Chouf
Chouf	Aamatour	Aamatour
	Bater	Bater
	Administered by Chouf Ka'emMaqam	Khirbet Bisri and Deir-el-Mkhaless
	Midane	Midane
	Benouati	Benouati
Jezzine	Aariye	Aariye
	Bkassine	Bkassine
	Administered by Jezzine Ka'emMaqam	Bisri, Harf, Ghbatiyeh, and Bhannine

#### Table 2–2: Administrative Divisions within the Project Area

The present RAP incorporates some areas, from a new cadastral region, to be expropriated. This region is Deir-el-Mkhaless, where some lands will be taken for the purpose of constructing the Dam and Awali HEP conveyor line.

Under the Municipal Law of 1977, municipalities are permitted to form federations to pursue strategies and take on projects of common interest that exceed the financial possibilities of a single municipality. There are currently 37 municipal federations throughout Lebanon, four of which include municipalities within the Bisri project area, as listed in Table 2–3.

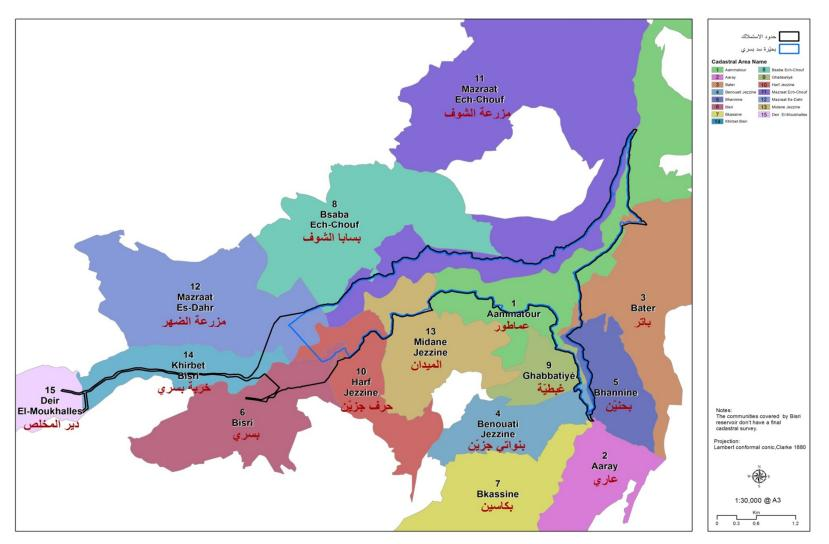


Figure 2–7: Cadastral Regions of the Bisri Project

Municipal Federation	Bisri Project Municipalities
South Iqlim El kharroub	Bsaba; Mazraat El Dahr
Chouf El Souayjani	Mazraat El Chouf
Chouf El Aala	Aamatour; Bater
Jezzine	Aariye; Benouati; Bkassine; Midane

#### Table 2–3: Bisri Project Municipalities in Municipal Federations

# 2.6 Land Utilisation

Despite the presence of extensive agriculture, the Bisri Valley upstream of the dam site is very sparsely populated, with no significant settlements or communities beyond family groups. The majority of land owners are absentee landlords, and most of the families present are tenant farmers or seasonal labour. Throughout the reservoir area there is a total absence of non-agricultural commercial or industrial activities.

Table 2–4 below represents a general view of the type of land uses within the reservoir area. The distribution of land uses by area only shows an initial interpretation of where the bulk land use lies (Figure 2–8). Photographs of typical examples of current usage are shown in Figure 2–9.

Land Use	Approximate Area - ha	% of Total expropriation
Open Field/Fallow	148	26%
Natural Vegetation	131	23%
River Bed and Bankside Vegetation	105	18%
Open Land	99	17%
Pine Woodland	82	14%
Poly-tunnels	4	0.7%
Built-up Area	1	0.2%
Total	570	100%

#### Table 2–4: Estimated Distribution of Land Use within Expropriated Area

Built up areas in the reservoir area include:

- A small number of significant farmsteads, one with a private menagerie;
- Owner's residences, mostly second homes;
- Water tanks, storage rooms, generator rooms;
- abandoned 2-3 storey houses now used by agricultural workers;

- Temporary poor quality shelters, some tented, used by agricultural workers;
- Abandoned collapsing old stone houses;
- Up to 26 designated archaeological sites of interest; and,
- The historic and culturally-valued Mar Moussa Church and adjacent structures.

Agricultural lands include open fields variously tilled, cropped, laid fallow or under polytunnels. Of the total number of trees planted, 27% are Oak, 17% are citrus, 9% are pine, and 7% for each olives and pomegranate trees. The remaining 40% are mainly fruit and forest trees and crops (such as Grapes, Peach, Pear, Apricot, Avocado, willow, poplar, etc.); while flowers and strawberries are grown in poly-tunnels.

Open land is generally unused land with only sparse natural vegetation or scrub. River bed areas include braided flow channels, gravel and sand banks, and the natural vegetation includes areas that are well vegetated but for a variety of reasons have not been developed for agriculture.

Pine woodland comprises stands of mature pine trees with relatively little undergrowth that are harvested annually for pine nuts. If properly addressed prior to clearance, they will yield significant tradable timber.

Downstream of the dam site, only the first 700m from the dam site are used as agricultural fields, the remaining area where the conveyor will be built, is mainly forest and valleys.

The 500 m zone, off the future shoreline, in which elevations reach some 800 m, comprises sparsely inhabited areas and valley slopes often devoid of significant vegetation. Where terracing is maintained, citrus and olive predominate. There are also outlying houses from the villages of Bater, Bhannine and Aariye.

The 1,000 m off the future shoreline, zone spans the tops of the surrounding hills and takes in the main areas of development at Bsaba, Aariye, Ghbatiyeh and Midane, together with outlying properties of other villages. Between the scattered settlements, terraced slopes, hilltop fields, natural vegetation and woodland prevail. The panorama of these settlements is dominated by a metalled road that links Jezzine Town to Mokhtara Village in the Chouf.

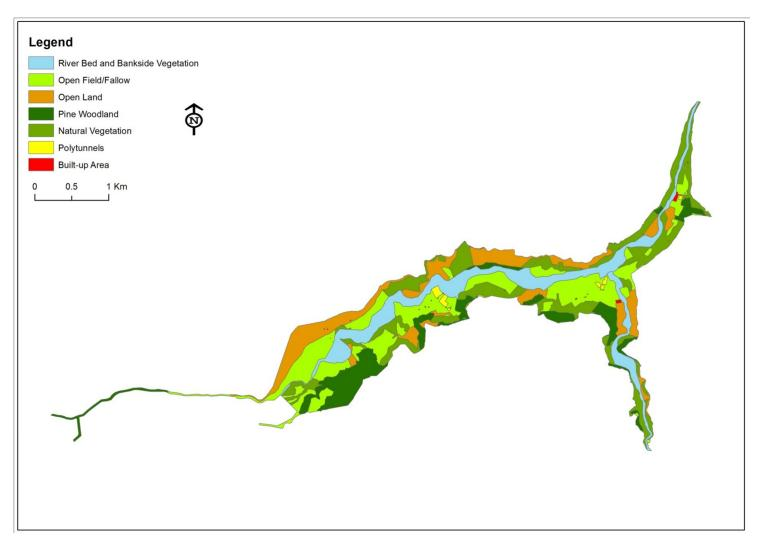


Figure 2–8: Current Land Use within Bisri Reservoir and Buffer Zone from GE Imagery



General view; cropped fields and pine woods



Housing for seasonal farm workers



Fine grass for cutting as turf



Poly-tunnels where strawberries are grown



A substantial residence used by seasonal workers



Housing for seasonal farm workers



Quarry in the Chouf Sandstone



Pine woods reminiscent of once greater forest cover

Figure 2–9: Current Land Utilisation within Bisri Reservoir

# **3** SOCIAL BASELINE CONDITIONS

# 3.1 Introduction and Methodology of Socio-economic Survey

Lebanon has long suffered the lack of accurate comprehensive socio-economic analysis because no national census has been undertaken since 1932, and while sample surveys in selected areas and communities have been carried out, no such survey is available for the sparsely populated Nahr Barouk/Nahr Bisri valley. The area was not included in the priority areas of the Department of Real Estate at the Ministry of Finance, for which UNDP has financed land ownership surveys and computerized storage/retrieval system.

This section will provide a broad description of the social baseline conditions of the communities and individuals affected by the project, the characteristics of the PAPs and their activity patterns. In the context of the RAP, Project Affected Person (PAP) are not limited to people living or working in the inundated area and buffer zone. PAP is defined as any person, residing or not residing in the project area, that will be impacted negatively and lose their land, livelihood, or asset. The affected communities are divided into three groups:

- Residential PAPs,
- Non-Residential PAPs, and
- Vulnerable Groups.

With finalized project design showing the expropriation limits with well identified plots ownerships, the Winter2014 Social Survey, followed by a Landowners Survey, in March-April of the same year, were conducted.

# **3.2 Residential Project Affected Persons (PAPs)**

Upon inundation, residents within the reservoir area will lose their source of livelihood and accommodation. Of particular relevance to the Bisri project is the temporal (seasonal) nature of both residency and employment.

### 3.2.1 Household Size

A Household Survey has been conducted during the months of January-February 2014, covering the 100% of Households affected by the Project. The survey has identified a total of 135 structures out of which 49 residential and inhabited dwellings and the remaining 86 are either empty structures or non-residential such as animal shelters, barns, storage rooms, warehouses for agricultural inputs, etc.

The 49 residential households, that were interviewed, grouped a total of 238 individuals living in the area making the average household size; 4.8 approximately the same as the national average<sup>9</sup>.

<sup>&</sup>lt;sup>9</sup> The average Household size in Lebanon was 4.23 in 2007 according to the Central Administration of Statistics.

### 3.2.2 Age and Sex structure

In the area to be expropriated for Bisri project, considering only the interviewed households, there was a 50% gender split between female and male (Figure 3–1); the age group was divided 44% minors<sup>10</sup> and 55% adults<sup>11</sup>as illustrated in Figure 3–1.

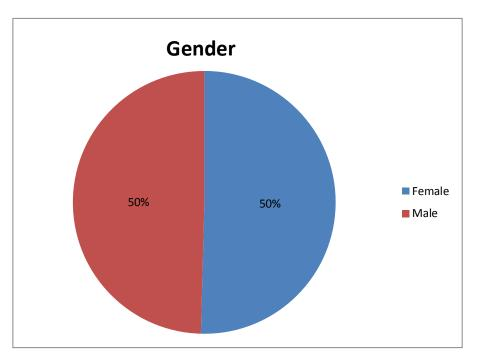


Figure 3–1: Population Distribution by Gender (Feb. 2014)

<sup>&</sup>lt;sup>10</sup>Minors are under age 18 composed of Infants and Dependent children.

<sup>&</sup>lt;sup>11</sup>Adults range between 18 and 65

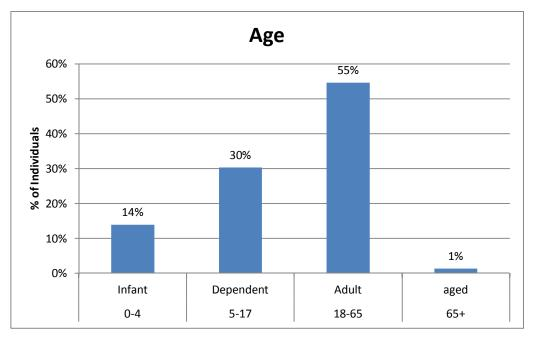


Figure 3–2: Population Distribution by Age(Feb.2014)

The population was skewed towards the adult population because most residents are present for reasons of employment, there are no educational facilities for minors, and the lack of communication and public infrastructure deters the elderly.

### 3.2.3 Nationalities

As shown in Figure 3–3, the majority (73%) of residents are not Lebanese nationals but other Arabs including Syrians, Syrian Kurds, Palestinians and Egyptians. While much labour is seasonal, many workers from Syria have chosen to stay on land after harvest, waiting for the next planting season because they have nowhere else to go and are unwilling to return to the on-going unrest at home.

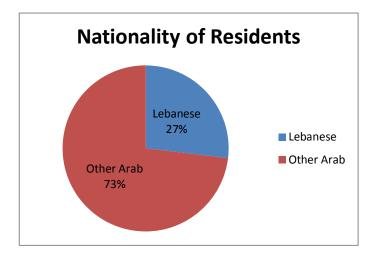


Figure 3–3: Nationality of Surveyed Residents(Feb. 2014)

### 3.2.4 War Refugees

Some Syrian seasonal workers have chosen to remain on site and not to return to the present turmoil of the on-going Syrian uprising. Some of which have brought their relatives into the Valley fleeing the continuing civil unrests back home.

While the 57% of the total 49 surveyed households, have considered themselves non-refugees (could be Lebanese nationals and/or long-time residing foreigner), the remaining 43% have declared themselves war refugees, of which 80% got registered with the UNHCR.

### 3.2.5 Education and Health

The level of education among PAP households, measured by their illiteracy rate shows high levels of illiteracy (31%) and low education levels (60%) among the resident population of the valley as given under below Figure 3-4.

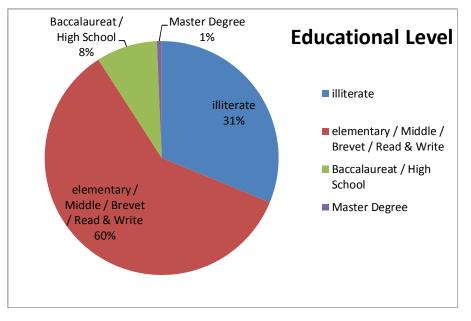


Figure 3–4: Education Level of Resident PAPs

On health, most interviewees (76%) reported no chronic health problems, the remaining 24% suffer some or more of the following: stress related disease, migraine, bone calcification, coronary disorder, respiratory disorder, hearing impairment, or urinary tract disorder.

Not all workers receive health insurance<sup>12</sup> and since there is no unemployment welfare, the labour force depends on employment for health benefit.

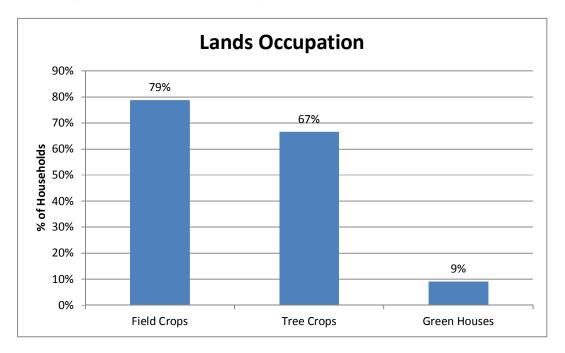
### 3.2.6 Economic Activity and Income

The vast majority of the residing productive population i.e the 90% are occupied into the agricultural, farming and forestry sectors. Working field crops is the main occupation for

<sup>&</sup>lt;sup>12</sup>NSSF (National Social Security Fund) is a health insurance and end-of service pension

79% of the valley population, followed by the tree crops with 67% and only the 9% of households is occupied looking after greenhouses as illustrated in Figure 3–5. Unused plots primarily comprise natural vegetation, unfit or abandoned land. In addition to traditional field (e.g. winter vegetables) and tree crops (e.g. citrus, olives, walnuts and loquats), agricultural activities include cattle, winter grazing of sheep and goats, grass cut for turf, with strawberries and fresh flowers grown in poly-tunnels. The natural stands of pine trees are harvested for their seeds. Many of the cropped areas are irrigated.

There are no industrial or non-agricultural commercial enterprises within the area to be expropriated and given the limited access to the area, in the absence of metalled roads, there is no significant off-farm retail selling at roadside stalls.



#### Figure 3–5: Participation of Households in Different Types of Farming

The majority of residents (87%) claims to be skilled agricultural and fishery workers, whom c.60% claims to make a monthly earning of 0-500\$ (Figure 3-6)<sup>13</sup>, which does not reflect readiness to relocate. Moreover, only 15% have other sources of income from agricultural farming/rental/commercial activities; the larger segment of the workers relies solely on the job salary as their main source of income.

<sup>&</sup>lt;sup>13</sup>Salary data are not always reliable

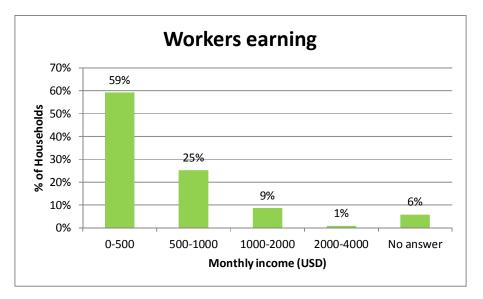


Figure 3–6: Population distribution by monthly income (\$)

The unemployed population is over the 50% of the valley population and is mainly composed of minor and/or house-makers that live with their families. The unemployment rate is much higher among non-Lebanese resident (63%) than their Lebanese counterparts (40%).

### 3.2.7 Key Social Indicators

The key social indicators for projects in Lebanon commonly include *demographic profile*, access to *public utility services* (roads, electricity, telecoms, water, wastewater and drainage) and *community services* (schools, health centres, recreational facilities, Non-Governmental Organizations and public open space), *land ownership and utilization, standards of public health, educational attainment, employment* and *income-generating activities*.

There is very little access to public utility services within the reservoir area. More than 70% of the households obtain their domestic water from springs while the remainder depends on the river and wells and very few (4%) depends on tanker fillers (Figure 3–7). None of the properties are connected to public sewerage; 55% discharge to holding tanks which in turn infiltrate to the ground, and the other 45% discharge directly to the river (Figure 3–8).

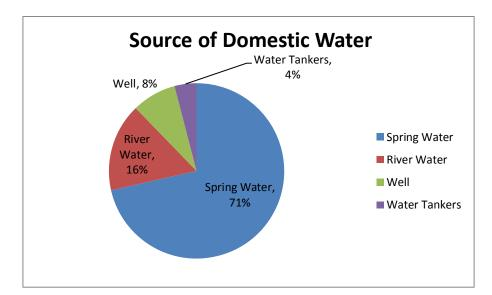


Figure 3–7: Main Source of Domestic Water

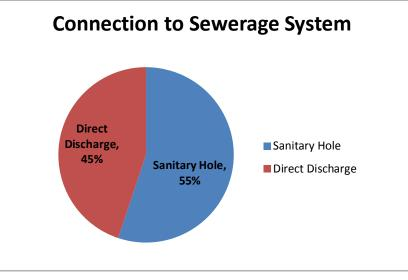


Figure 3–8: Sewage Disposal Methods

Within the reservoir and the adjacent valley slopes there are no community facilities other than the historic Mar Moussa Church adjacent to the dam, which holds ceremonies only once a year on St. Moussa Day due to the poor access road.

Most residential properties are basic in structure and facilities. 90% of the interviewed households confirmed that their main residence is in the valley. While 63% of households are composed of more than 4 family members, 84% of these households are composed of 1-2 room-house, (Figure 3–9). More than 50% of those interviewed do not have a refrigerator, air conditioner, electric generator or Landline phone (Figure 3–10).

The ability to maintain personal hygiene, clean living conditions and safe food preservation is therefore of major concern, particularly in the absence of, and at a distance from, any type of health or medical facility.

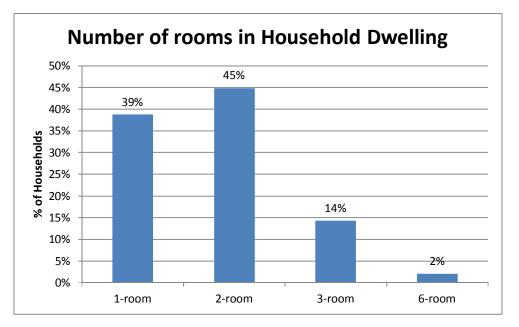


Figure 3–9: Households Lacking Standard Domestic Equipment

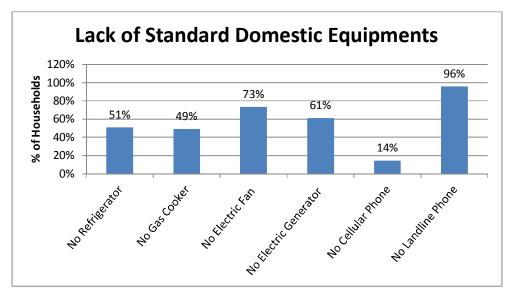


Figure 3–10: Unavailable belongings in Interviewed Households

# 3.3 Non-Residential PAPs

### 3.3.1 Landowners

To complement the 100% Household Survey that covered families resident within the area to be expropriated – the dam footprint, the area to be inundated, the buffer zone and the transmission pipeline to Awali Reservoir - the ESIA/RAP Consultant undertook a survey of landowners not residing permanently within these areas. The cadastral plots to be expropriated and the names of the owners of each are registered with the Cadastre at the Ministry of Finance and form an integral part of the Expropriation file prepared by the dam

designer. The Cadastre records do not, however, record contact details such as addresses and telephone numbers. In the absence of a national census it is therefore extremely difficult and time consuming to locate individuals, particularly since many of the 861 owners of the 966 plots were known to reside outside the immediate project area.

While municipalities and village Mukhtars are generally considered knowledgeable as to the location of individuals within close proximity of their limited area of operations, they also do not have recourse to formal records. Much therefore has to depend on longevity and social inclusion of municipality members and Mukhtars in providing access to an extensive memory bank. For the present survey the Consultant did not limit the search or data to municipalities and Mukhtars but included shop keepers and other established community residents to seek out contact details. Once the investigations identified a likely contact, meetings were arranged and the survey questionnaire completed.

Those whom the surveyors consulted for assistance in locating owners included but were not limited to, those listed in Table below.

Area	Position	Area	Position
Aamatour	Mukhtar	KhirbitBisri	Mukhtar
Aamatour	Head of Municipality	Mazraat El Chouf	Mukhtar
Aamatour	Mukhtar	Mazraat El Chouf	Head of Municipality
Al Ghabbatieh	Mukhtar	Mazraat El Chouf	Municipality Member
Bater	Clerk to the Ghaith Family	Mazraat El Chouf	Municipality Member
Bater	Clerk to the Khattar Family	Mazraat El Chouf	Clerk to the Municipality
Bater	Clerk to the Rabih Fares	Mazraat El Chouf	Two Mukhtars
Benwati	Head of Municipality	Kahlouniye	Mukhtar
Benwati	Mukhtar	Mazraat El Daher	Mukhtar
Bisri	Mukhtar	MidanJezzine	Mukhtar
Bkassine	Mukhtar	MidanJezzine	Farmer
HarfJezzine	Mukhtar	Niha	Clerk to the Ghaith Family

#### Table 3–1: Prime Contacts for Tracing Landowners

### 3.3.2 Survey Approach and Methodology

Clearly, with so many landowners resident across Lebanon and overseas, a 100% survey was impractical and could not have been completed within the available time frame. In the event, the Consultant managed to expedite the survey of 109 owners who together held 286 plots (30% of the total plots to be expropriated) covering 251 ha (44% of the total 570 ha to be expropriated). While this sample is not random, clearly giving bias to those active in their communities and living or having contacts within villages adjacent to the project site, it represents all those that could be expeditiously located. Of these 109 owners surveyed, 95 were male and 14 female.

The Non-absentee Landowners are considered as those where at least one of the following criteria applies *i*) do rely on the land for their income or livelihood or *ii*) do live in the project areas under expropriation or *iii*) do live in the villages surrounding the valley. As such; the

Landowners Survey has identified among the 109 Landowners, 90 as Non-absentee of whom 19 who do not generate any income from their lands but they live in the Project catchment area. The remaining 19 Landowners are considered absentees as none of the previously mentioned criteria does apply. Details of these counts are given in hereafter Sections.

The majority of survey data were given by the landowners themselves, often sitting with one or more of their joint owners. In the absence of some owners, questionnaires by brothers, sons, wives and other close family relatives. In the case of one owner recently deceased, data were provided by his son.

At the outset of the survey it had been assumed the larger landowners would be easier to locate than those with just one or two plots. This proved not to be the case. The land holding of more than half, 57 (52%) extended to just a single plot, while a further 43, (40%) held 2-5 plots. only 6 owners held 6-10 plots and just 3 more than 11 plots. The largest single land holding for which the owner was included in the survey extended to 25 plots.

### 3.3.3 Landownership Distribution

The land holdings of the 109 are spread widely throughout the expropriation area, the numbers of owners in the different communities being as listed in Table below. As was expected, the greatest number owned land in communities from where the greatest number of plots will be expropriated, i.e. Aamatour and Mazraat El Chouf.

Community	No. Owners	Community No. Owners
Aamatour	45	Jezzine 3
Mazraat El Chouf	21	Bhennin 2
Benwati	16	Al Ghabbatieh 2
Mazraat El Dahr	10	Al Haref 2
Bisri	2	Aray 1
Al Midane	3	KhirbitBisri 2

Table 3–2: Landownerships by Village

Those surveyed were almost evenly split between 56 sole owners (51%) and 53 joint owners (49%).

### 3.3.4 Landowners Places of Residence

Of the 109 interviewed, 71 were recorded as local, i.e. resident within the Catchment Area of the Project. The other 38 respondents, 35%, were resident elsewhere as shown in Table below.

Location	No. Owners
Greater Beirut, including Beirut City	16
Saida and elsewhere in the South	8
Northern Parts of Mount Lebanon	10
Southern Parts of Mount Lebanon	4
TOTAL	38

#### Table 3–3: Places of Residence of Non-Local Landowners

### 3.3.5 Landownership and Livelihood

Of the 109 landowners 58 declared that the lands, they owe in the valley, generate at least part of their income. While other 32 landowners, who are permanently resident in the catchment area, declared that the owned lands do not generate any income. Table below summarizes the distribution of the income generation from the owned land among the interviewed landowners.

#### Table 3–4: Landownership and Livelihood

Landowners Income	Landowners Nr
Those who get half of their income from the land they owe	3
Those who get the main of their income from the land they owe	5
Those who get most of their income from the land they owe	3
Those who get some of their income from the land they owe	47
Sub-Total	58
The land they owe is not source of income	32
Sub-Total	32
GARND TOTAL	90

The remaining 19 landowners declared to live elsewhere, outside the catchment area and to generate no income from their lands.

### 3.3.6 Lands Occupancy

While 46 (42%) of owners claimed to take some part in the agricultural activities on their land, 63 (58%) did not. However, only 6 owners had a tenant undertaking or overseeing activities on their behalf.

Some owners employ significant numbers of seasonal workers paid a daily rate to assist with planting and harvesting, but few permanent and/or salaried employees. Only 22 of the 109 (20%) owners claimed to employ any workers. Of the 22 owners, 2 expected to relocate their workers to other land holding outside of the expropriations area, one would consider relocation, while another would think about it. The majority, 18 of the 22, would not relocate workers.

## 3.3.7 Landowners Opinions about the Project

As usual in such surveys, all 109 respondents were given the opportunity to record their free thoughts and opinions, which fell into three broad categories as shown in Table below.

Opinion	Number	Percentage
Fundamentally opposed to the project and to land acquisition	29	27%
Tacit acceptance of the project providing rates of compensation are fair and there are benefits for affected communities	43	39%
No comment	37	34%
Total	109	100%

#### Table 3–5: Landowners Final Thoughts

## **3.4 Vulnerable Groups**

There are no indigenous tribes or ethnic minorities. The distinction between areas, municipalities and villages is essentially along confessional lines, with Muslim, Christian and Druze communities all present within the vicinity of Bisri Reservoir. Primarily comprising Lebanese citizens, each person is treated equally under the Law without institutionalised discrimination of injustice. Vulnerable groups identified in the project area are as follows:

- Lebanese residents and labours with no legal rights;
- Foreign Property occupants; and,
- Foreign farm labourers.

Such persons may require assistance at all stages of the expropriation process; negotiation, payment and physically moving to a new accommodation. The treatment of vulnerable persons will be a major expropriation monitoring and evaluation Key Performance Indicator.

### 3.4.1 Women and Children

While the half of the valley residing people is composed of female population, with total of 120 women, out of 238 total affected residents, the young population, composed of infants (< 5 years) and young children (< 17 years), constitutes 44% of its population.

When interviewed, 75% of the 49 households admitted that adapting to the new environment would be the problem for the displaced women and their children because of the project.

Within the agricultural families working in the reservoir area, many women play equal part in farming activities in addition to their other gender-related duties, homemaking and childrearing. Children also participate in agricultural work and in housekeeping.

Some women are land owners or heirs of the land. Although land ownership and related legal entitlement in Lebanon is gender-neutral and numerous legal mechanisms provide absolute security of rights to any female PAP to any compensation due under the project,

threats may still be found in some families where the male family members will attempt to usurp their rights.

These concerns are heightened by two factors:

- The relatively low rate of female ownership of plots compared to males suggesting a strong and continued male bias inheritance/revenue allocation; and
- The high illiteracy rate among rural women.

Unlike other countries, Lebanese Law imposes no constraint on the ability of a woman to manage her own financial resources. It is therefore proposed that a poster campaign to increase awareness of women's rights be held in the PIC and municipal centres of the affected communities, and Non-governmental Organizations (NGO)/ Community-based Organizations (CBO) offer counselling services. This is to be organized and managed by the Expropriation Consultant responsible for land acquisition management.

### 3.4.2 Lebanese Houses Tenants with no Legal Rights

As said earlier; 14 Lebanese households (out of 49) were identified into the Valley. Among those, eight households (totalling 47 persons) were non-Owner of the property where they live while the other six owe the place where they live. None of the identified 8 non-Owner-tenants has a Tenancy legal right to claim upon relocation under the Lebanese Law. All 8 have claimed to occupy the dwelling based on a mutual agreement with the Landowner.

### 3.4.3 Un-contractual Lebanese Labourers

The 2014 Household Survey revealed that, within the Project area, there are 64 Lebanese nationals residing in the valley, of which 39 persons are part of the Valley working force while the remaining are unemployed. It is to be noted that none of the 39 workers has a formal job contract and as would receive limited compensation for their loss under the Lebanese Law.

### 3.4.4 Foreign Property Occupants

Among the total residing households that were surveyed (49), 71% were non-Lebanese tenants. While only one tenant, with his 8 family members, of these 35 foreign households (totalling 174 persons), has a legal tenancy right, the remaining 34households(165persons)do not have any formal tenancy-right to the property they are occupying and, hence, have declared themselves present on the property based on a mutual agreement with the landowner of the property.

### 3.4.5 Foreign Farm Labourers

During frequent site visits the consultants have met a variety of non-Lebanese farm labourers, including Syrians, Syrian Kurds, Palestinians and Egyptians. Those with a permanent residence elsewhere come and go seasonally, for planting and/or harvest. Others come with their families and either take over one of the vacant houses or set up camp within the area in which they are working.

Only 64 persons of these non-Lebanese people, totalling 174 persons, were employed in a job, while the remaining 110 persons were unemployed. None, of these foreigner workers, works based on a formal employment contract, hence they have no legal work entitlement.

These people often have no permanent residence elsewhere and may remain on the site between periods of employment for the simple expediency that they have nowhere else to go. 60% of the foreign labours met at Bisri, have been in the valley for less than 2 years. Typically, as the work appears more secure to the male worker, more distant members of his extended family may join him, thus extending the family unit present on the site. With on-going uprising in Syria and continuing "Arab Spring" unrest in Egypt, many foreign workers prefer to stay between seasons for the safety of themselves and their family. Although Palestinian residents in Lebanon were given the Right-to-Work in 2010, the Executive Decree has never been implemented in practice. On eviction from their present location, Syrians may decide to go home or to join the many hundred-thousands of refugees already in Lebanon; the Egyptians may return home to an uncertain future, and the Palestinians will return to their camps, unless other employment can be secured.

### 3.4.6 Summary of Vulnerable Groups

Table below summarizes the distribution and vulnerability of people considered vulnerable as detailed above.

Group	Lebanese people	Non- Lebanese people	Total no of Lebanese and Non- Lebanese People	Vulnerability
Un- contractual workers	39	64	103	None of the counted 103 workers has a formal Employment contract and as such are not protected under the Lebanese law.
Property Tenants with no Legal Right	47	165	212	While of the total 221 tenants, there are only 9 Tenants with legal Tenancy rights, the other212 people, shown herein, reside in the property based on mutual agreement with landowners, and as such these are not protected under the Lebanese law.

#### Table 3-6: Vulnerable Groups

# 4 **PROJECT IMPACTS**

# 4.1 Introduction

The development of dams always involves the permanent occupation of land, not only for dam construction and reservoir impoundment, but also for new access roads and conveyor line. Land acquisition will result in resettlement of displaced PAPs (Project Affected Persons), relocation of their businesses and rehabilitation of their livelihoods. Road construction will open up poorly accessible remote areas, affording them better access to regional centres, government facilities and public services. However, this might have a downside such as abuse of existing communities, landscape and ecology with trespass, fly-tipping, fire lighting and a range of illegal activities.

This section assesses the project impacts and relates them to PAPs, physical areas, and households. The findings and results of impact analysis will help develop measures of income restoration and livelihood rehabilitation.

# 4.2 Quantifying Impacts

During the month of January 2014, the ESIA/RAP consultant has received a detailed and completed Cadastral Survey from the Project Designer along with the complete expropriation file. The newly received material shows location and exact number of plots with their boundaries identifying exact plots ownership entitlements together with a complete census of physical assets, found on each plot.

The above Cadastral Survey and Expropriation Files, now reflecting the almost final design, cover all the lands that will be taken by the Project, where the following was incorporated too:

- The lands downstream the dam that need to be expropriated for the need of constructing the water conveyor line with all associated service roads.
- Clear cadastral affiliation of all the plots has been now made available.

The above Cadastral Survey and Assets Census covered the 100% of Lands affected by the project. The key purpose of the this surveying activity was to identify affected people and prepare the inventory of all affected lands with their assets and creating as such the data base of the whole Resettlement Planning.

### 4.2.1 Number and Areas of Affected Plots

Based on the above Cadastral Survey and Assets Census, it was possible to quantify the extent of needed expropriation with exact number of plots and their respective areas as shown in Table 4-1.

While Aamatour and Mazraat El-Chouf still maintain the highest shares of the lands to be expropriated from the total Project area, with respectively 31 and 23%, it is worth noting the increase in the lands to be taken from Khirbi tBisri and the newly added Deir-el-Mkhaless regions, for the purpose of aligning the conveyor pipe from the dam down to Awali Plant.

While 53ha, composed mainly of river-domain and roads, are designated as 'Public Domain", there are some 517ha to be expropriated from private owners. The area of lands to be taken will total 570ha.

A total of 966 cadastral plots will be expropriated in the reservoir area and downstream the dam. These plots are currently owned by 861owners. The majority of plots (81%) are to be acquired in their entirety, while the remaining 19% will be partially acquired. The majority of land holdings are large but may be sub-divided between individuals because they are most family-holdings (Table 4-1).

Casa	Cadastral Region	No. Plots	No. of plots totally expropriated	No. of plots partially expropriated	Expropriated Area (ha)	% Area Expropriated
	Aamatour	310	279	31	160	31%
	Mazraat El Chouf	277	225	52	120	23%
	Mazraat El Dahr	55	36	19	42	8%
Chouf	KhirbitBisri	13	4	9	18	3%
Ŝ	Bater	14	6	8	8.8	2%
	Bsaba	9	5	4	6.8	1.3%
	Deir el-Mkhaless	3	0	3	2	0.4%
	Sub-Total	681	555	126	357.6	69%
	Midane	80	70	10	48	9%
	Harf	69	64	5	46	9%
	Bisri	74	62	12	44	9%
ne	Bhannine	28	15	13	10	2%
Jezzine	Ghbatiyeh	4	1	3	6	1.2%
Je	Benouati	27	19	8	4	0.8%
	Aariye	1	0	1	0.95	0.2%
	Bkassine	2	0	2	0.3	0.1%
	Sub-Total	285	231	54	159	31%
Expro Total	Expropriation Grand Total		786	180	517	100%
"Dom	"Domaine Publique" (river + roads)					
Tota	Total Land take					

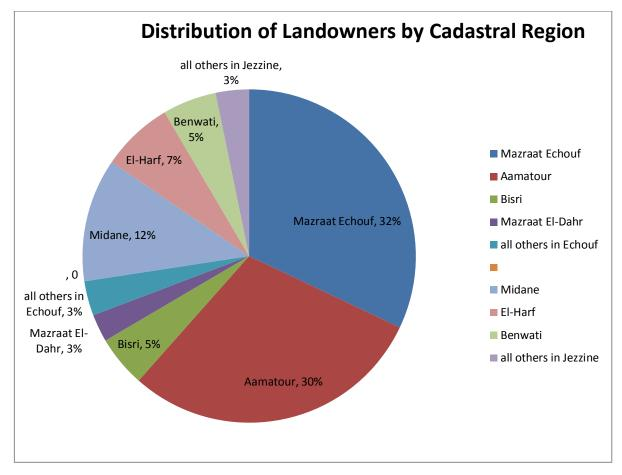
Table 4–1: Extent of Land Take within the Reservoir Area

As said earlier the area to be taken amounts a total of 570ha. These include areas needed for the dam, access roads, buffer zone around dam and reservoir, and conveyor pipe. It is expected that 434ha will be inundated. The estimated area that will be used for the conveyor line will take some 7.5ha of lands and some129 ha will be used to cover the needs for roads, buffer zone around the lake and at immediate downstream of the dam. The Land use under the future project area, including the conveyor line is presented in Table 4-2 below.

Table 4–2: Future	Land Us	e within th	e Project Area
-------------------	---------	-------------	----------------

Land Use Type	Area (ha)
Area to be inundated at 468m water level	434
Area of 15m offset Buffer zone around lake and area downstream the dam	128.5
Area to be expropriated for the conveyor line	7.5
Total area to be taken	570

Using the recent Cadastral Survey and Expropriation File, the ESIA/RAP Consultant was able to update the figures related to the number of plots owned by either one or multiple owners in the Project zone. Distribution of Landowners by cadastral region is given under Figure below.





### 4.2.2 Loss of Productive Land

While the Bisri reservoir area is sparsely inhabited, the loss of productive land and natural vegetation is extensive. Productive land is defined as the fertile soils and the yet-to-be harvested crops. At Bisri, the majority of productive land lost to the reservoir is likely to be lost to agriculture. Loss of productive land can be replaced by land clearance near the project area, however given the general steepness of the slopes; there is little opportunity

to extend crop production in the area. The Assets Census Survey that the Dam Designer prepared for the purpose of the Expropriation has identified large varieties of planted crops that will be lost.

Therefore, the loss of agricultural land includes open fields variously tilled and improved over generations, cropped, laid fallow or under poly-tunnels.

It is estimated that loss extends to some 150 ha, 26% of the area to be taken. The braided river bed and natural bankside vegetation occupies 105 ha. The remaining area is primarily uncultivated natural vegetation on the bottomlands away from the river and generally open land and scrub on the lower valley slopes.

The lands to be taken vary in type, ownerships and use. While the "Domaine Publique" Lands total an area of 53 ha, 517 ha of lands will be taken to their private owners. Table below summarises the type, use and areas of lands that will be affected.

		Ownership	
Land use and cover	Total m <sup>2</sup>	Public m <sup>2</sup>	Private m <sup>2</sup>
Irrigated Agricultural Fields at distance of >100m from river	1,480,000	51,874	1,428,126
Other open rocky and steep slope lands	990,000	31,515	958,485
Natural bush vegetation flat	1,050,000	322,610	727,390
Accessible Natural Pine Woodlands	820,000	42,015	777,985
Natural bush vegetation sloped	1,310,000	82,089	1,227,911
TOTAL*	5,650,000	530,102	5,119,898

#### Table 4–3: Type and Use of Lands to be Taken

\* the total area does not include the 1 and 4ha of Built-up area and Poly-Tunnels that are included under the structures and other attachments categories respectively shown here after.

### 4.2.3 Property Take/ Built-up Structures Demolition

Based on the Designer Cadastral Survey and Assets Census, the number of built-up structures to be inundated is estimated c. 135 over a total number of 88 plots with a total area of around 1.0ha.Themajority already abandoned (some derelict) or only providing seasonal accommodation for agricultural labourers. The building structures are residential, water tanks, storage rooms, generator rooms, animal refuges or religious places. Table below details the type, number, use and area of structures that will be affected.

Structural Asset	Structure Use	Nr	m²
Basic housing, concrete	inhabited	36	1,899
Old house	inhabited	2	345
Concrete shelter for Agricultural workers	inhabited	11	1,105
New house	empty	14	2,159
Basic housing, concrete	empty	9	372
Old house renovated	empty	3	371
Storage room concrete	non residential	18	1,101
Animal shed, concrete walls and floor	non residential	2	194
shelter wood, plastic	non residential	15	665
Old degrading house	non residential	24	1,822
Mar Moussa Church	non residential	1	95
TOTAL		135	10,128

#### Table 4–4: Structural Assets to be Affected

The Social Survey showed that most of the residential structures and premises, that were surveyed, are located in Chouf Casa (59%) as shown in Figure 4-2, with the highest percentages for Aamatour and Midane with 37% and 29% respectively.

The 66% of houses are made of concrete, while the remaining are made of wood, nylon and other less durable materials as shown in Figure 4-3.

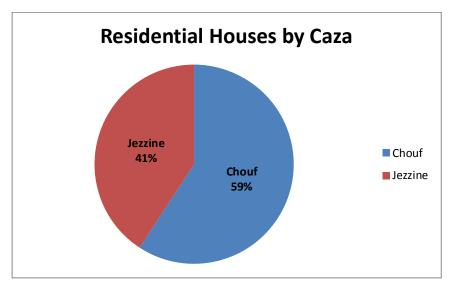


Figure 4–2: Distribution of Residential Houses by Caza

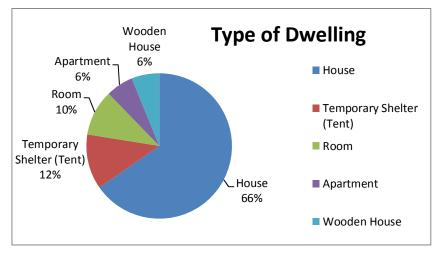


Figure 4–3: Type of Dwelling.

### 4.2.4 Loss of Field Crops

Seasonal field crops could be either found covered under poly-tunnels mainly strawberry and flowers plantations or un-covered vegetables that accounts for the largest field crops area as shown in Table below.

#### Table 4–5: Estimated Areas of Field Crops

Field Crops	m <sup>2</sup>
Strawberry under Poly-tunnels metal - plastics	40,000
Rose and other Flowers under Poly-tunnels metal - plastics	27,000
Open Field crops (Tomato, Lettuce , fava bean, cabbages and others)	200,000
Total	267,000

### 4.2.5 Number of Trees to be cut

There are total of 110,814 trees that will be cut from the Valley. These include 28,737 young trees and 82,077 mature trees distributed between fruit and non-fruit trees as given in Table below.

FOREST TREES	No. of Trees		
	Young	Mature	
Pine	3413	6501	
Oak	3635	15081	
Poplar	169	3688	
Cypress	22	361	
Cactus	15	124	
Willow	145	4993	
TREE CROPS	Young	Mature	
Pistachio	5	0	
Almond	91	587	
Kiwi	42	188	
Loquat	124	211	
Peach	658	1829	
Pomegranate	4648	2655	
Olive	1235	6090	
Avocado	1175	1001	
Pear	89	533	
Orange	6167	12155	
Apple	851	751	
Fig	125	389	
Lemon	287	278	
Apricot	8	174	
Mango	85	85	
Chestnut	0	8	
Date Palm	6	49	
Sumac	54	0	
Pomelo	9	0	
OTHER TREES	5679	24346	
SUB-TOTAL	28,737	82,077	
GRAND TOTAL (Number)		110,814	

### **Table 4–6: Estimated Numbers of Trees**

### 4.2.6 Other Affected Lands Attachments

There are also other assets that could be attached to the lands and that will be affected by the Land Take. These include all equipment and assets that are primarily related for servicing the major occupation sectors into the Valley that are the plant and animal production sectors. Table below provides the quantities of these lands attachment assets.

Other Land attachments	Unit	Quantity
Water ground tank, concrete	cubic meter	985
Water tank, elevated, plastic on metal frame	cubic meter	910
Poly-tunnels, metal and plastic	meter square	40,000
Agricultural and Irrigation Equipments	meter square	227,000
Animal shed, concrete walls and floor	meter square	2,220
Metal overhead Pergola	square meter	115
Metal pipes	linear meter	65
Metal wired fence	linear meter	1,680
Water channel, open, concrete	linear meter	990

#### Table 4–7: Other Lands Attachments Assets

\* for total area cover refer to field crops area.

# 4.3 Impacts over Project-Affected-Persons

The information about the persons who will be affected by the project draw heavily on the Social Survey conducted in winter-spring 2014 that was divided into Household and Landowners Surveys.

In the context of the RAP, Project Affected Person (PAP) is defined as any person, residing or not residing in the project area, that will be impacted negatively and lose their land, livelihood, or asset and right. The affected communities are divided into Residential PAPs and Non-Residential PAPs.

There are total of 238 residents that were identified by the Household Survey. Of these 238, there are 17 Lebanese Landowners Residents, 47 Lebanese residents who are Non-owners and the other 174 are all non-Lebanese residents with or without a rental contract.

As mentioned in earlier Sections, and as part of the *Residential PAPs, Non-Absentee* Landowners are those, not living in the expropriated area, and where at least one of the following criteria applies i) do rely on the land for their income or livelihood or ii)do live in the villages surrounding the valley i.e the Project Catchment Area.

As identified by the Landowners Survey, there are estimated 861 Lebanese landowners that will be affected by the Project, 6 of whom reside in the Valley with their family members (totalling 17 residents as mentioned above), 90 are considered Non-absentee Landowners and the remaining 765 are considered as Absentee Landowners, according to the above mentioned definition.

Number, category and distribution of Project Affected Persons are given in Table below.

			Residents within the expropriation limits					downers useholds)		
			Leba	nese	Non Lebanese	AL	t :rs	see	S	AL
District	Cadastral Region		Landowners	Non-Owners	Residents	тотаг	Resident Landowners	Non-Absentees	Absentees	ΤΟΤΑΙ
	Aamatour		11	11	75	97	3	38	213	254
	Mazraat El Chouf		1	6	16	23	1	19	256	276
	Mazraat El Dahr		0	0	23	23	0	9	14	23
Chouf	KhirbitBisri		0	0	0	0	0	2	2	4
Chour	Bater		3	0	9	12	1	0	13	14
	Bsaba		0	0	0	0	0	0	9	9
	Deir el-Mkhaless		0	0	0	0	0	0	2	2
	Sub-Total		15	17	123	155	5	68	509	582
	Midane		2	13	34	49	1	6	96	103
	Harf		0	17	17	34	0	2	58	60
	Bisri		0	0	0	0	0	2	41	43
	Bhannine		0	0	0	0	0	2	15	17
Jezzine	Ghbatiyeh		0	0	0	0	0	2	2	4
	Benouati		0	0	0	0	0	7	38	45
	Aariye		0	0	0	0	0	1	0	1
	Bkassine		0	0	0	0	0		6	6
	Sub-Total		2	30	51	83	1	22	256	279
GRAND TO	TAL		17	47	174	238	6	90	765	861

## Table 4–8: Project Affected Persons

## 4.3.1 Residential Resettlement

The 2014 Social Household Survey confirmed that most landlords in the project area are absentee landowners. All the resident-six-owners are Lebanese, totalling, with their family members to 17 individuals. While the Social Survey found only one non-Lebanese household tenant, with tenancy entitlement dating after 1991, the remaining valley residents (42 households) have no tenancy title but occupy the premises. They live and work, based on a mutual agreement with the landowners. The vast majority of these tenants (80%) are non-Lebanese, as detailed in Table here below.

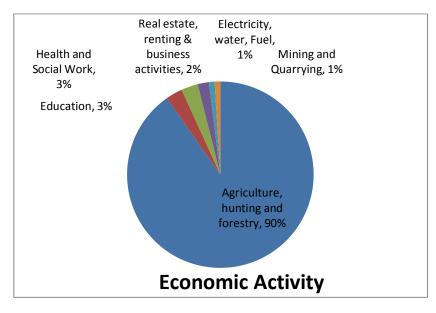
	Nr Ho	ousehold	s	Nr of Persons			
TENANCY RIGHT	Lebanese	Other- Arabs	Total	Lebanese	Other-Arabs	Total	
Resident-Owner	6	0	6	17	0	17	
Resident-Renter	0	1	1	0	9	9	
Resident Upon Mutual Agreement	8	34	42	47	165	212	
TOTAL	14	35	49	64	174	238	

#### Table 4–9: Residence and Property Tenancy in the Project Area

#### 4.3.2 Loss of livelihood

Construction of Bisri Dam will have an economic impact on families' livelihood, by forcing them to lose their source of income and employment, driving them to search for new job opportunities, and adapt to new environments.

As said earlier, the main loss to future reservoir will be from the productive agricultural lands, in the valley, where the 90% of the total working force works in the agriculture and hunting sector (Figure 4-4).



#### Figure 4–4: Economic Activities

As Table below depicts; 87% of total working force (90 of 103) is employed as skilled agricultural and/or fishery workers, the remaining 13% occupies jobs into other clerical or management sectors. While the 67% of the agricultural working force are non-Lebanese, the remaining 33% are Lebanese composed of owners and non-owners families that live in the Valley.

<b>EMPLOYMENT (Number of individuals affected)</b>	Lebanese	Other-Arabs	GRAND TOTAL
Skilled agricultural and fishery workers	30	60	90
other Working force	9	4	13
Sub-Total of Active Population	39	64	103
Non-Active Population	25	110	135
GRAND TOTAL	64	174	238

#### Table 4–10: Active and Non-Active Population in the Project Area

Among the 103 total working force in the Valley, the households Survey has identified 70 full time workers and the remaining 33 have declared to be part time seasonal workers.

On the other hand, the loss of productive lands will not only affect the resident people in the valley but those also who live elsewhere but working their agricultural lands, into the valley, returns them a living. In fact; the Landowners Survey has identified a total of 58 landowners who could fully or partly rely on the lands for their income and livelihood and not living within the area to be expropriated, on top of which to be added the 6 resident Landowners who live and work their lands in the Valley.

#### 4.3.3 Impact on Foreign Workers

Table below details the distribution of foreign population in the project area, when the 2014 Social Survey was undertaken. It shows an overall distribution of foreign workers among the residing non-Lebanese population.

Description	Unit	Total foreigners	Of them total Working Foreigners
Non-Refugees	individuals	72	36
Refugees Registered with UNCHR	individuals	79	25
Refugees Not Registered with UNHCR	individuals	23	3
GRAND TOTAL	individuals	174	64

#### Table 4—11: Foreign Population and Workers in the Project Area

Out of the total 174 resident foreigners (representing 35 households), 64 are employed as workers but without formal contract.60% of these foreign households have been in the valley for less than 2 years, at the time they were surveyed (Table 4-12) and 83% of these foreign labours work as skilled agricultural and fishery workers (Table 4-13).

Residency Time for Foreign workers (year)	Nr of Household	%
< 6months	12	34%
1	9	26%
1.6	1	3%
2	1	3%
2.5	1	3%
3	3	9%
4	5	14%
6	1	3%
15	2	6%
TOTAL	35	100%

#### Table 4–12: Residency Time of Foreign Workers in the Project Area

#### Table 4–13: Occupational Activities of Foreign Workers

Foreign Workers	Nr of Household	%
Skilled agricultural and fishery workers	29	83%
Service workers and shop and market sales workers	1	3%
Plant and machine operators and assemblers	1	3%
Legislators, senior officials, and managers	1	3%
Unemployed	3	9%
TOTAL	35	100%

While none of the above foreign workers work based on contractual terms, the 97% (34) of the households they occupy is based on mutual agreement between landowners and tenants without a formal tenancy contract with the land or property owners.

Moreover, the displacement of PAPs by the project, will just aggravate further the precarious income conditions of these 64 workers with their families, knowing that 82% of these foreign workers earn less than 500USD monthly, to satisfy the needs of an average family of 4.8 members.

When asked where they would go if were forced to relocate, the answers showed high level of uncertainty of these workers. Half (51%)of them did not have a clear idea where would be their destination when asked to move, while the Lebanese Bekaa valley<sup>14</sup> was the prime destination for those who answered positively (Table 4–14).

<sup>&</sup>lt;sup>14</sup> This is because most Syrian refugees stay in the valley, and the government of Lebanon has various programs assisting refugees in the area.

Where to move ?	Nr of Household	%
Don't Know	18	51%
Bekaa	8	23%
Syria	3	9%
Damour	2	6%
Place of work	2	6%
Tripoli	1	3%
Will not Leave	1	3%
TOTAL	35	100%

#### Table 4–14: Destination of Preference of Foreign Workers when Displaced

#### 4.3.4 Land value fluctuation

Of the 966 plots to be expropriated, 81% are to be acquired in their entirety, while the remaining 19% will be partially expropriated and the land holding effectively severed. Reduction in plot areas will result in land value fluctuation that will vary according to multiple factors, including:

- The area taken, its proportion of total plot size and viability of the residual area;
- Where the land is built on, and particularly with vertical subdivisions, the effect of the land take will be greatly diluted by the number of owners;
- Whether the impact of the project for which land is taken would cause a change in the value of the remainder. For example, residual shoreline property may acquire a very high development value once the reservoir is established.

#### 4.4 Summary of Impacts

As a result of lands acquisition, for the purpose of Bisri Project, there will be a total of 570 ha of lands to be taken from either their private and public owners. Number of buildings will be demolished totalling 135 structures constructed from various types of material. A total number of 110,814 trees will need to be cut in addition to about 27 ha of Field crops.

In all, the lands and assets loss will affect total of 861 ownerships of whom 96 landowners are considered residents and relying on their lands for their livelihood, in addition to 221 non-Owner-property tenants and 103 workers into the valley. Table below summarises the magnitude of impacts due to the lands and properties takes over people, their rights, lands, employment, and other assets.

Summary of Resettlement Impact	Land ha	Structures Nr	Trees Nr	Field Crops m <sup>2</sup>	Owners Nr	Tenants Nr	Workers Nr
Reservoir area including all buffer zone around	485	119	107,426	186,000	789	187	89
Dam foot print	29	12	1192	67,000	23	34	14
Associated facilities: transmission line, access road*	56	4	2196	14,000	49	0	0
TOTAL	570	135	110,814	267,000	861	221	103

#### Table 4–15: Summary of Impacts

\*Although Power Plant location and area are yet to be finalised by the Dam Designer, it has been estimated that the plant will require an area of about 10,000 m2 that are not included in the above total land area.

# 5 EXISTING LEGAL AND POLICY FRAMEWORK

## 5.1 Introduction

Lebanon's overall perception of property rights is considered low. The country came 96th out of 178 states in the 2014*Index of Economic Freedom*<sup>15</sup>. The US and UK were 12th and 14th respectively, France came70th, and North Korea was 178th. Of the Arab states, Bahrain was 13th, UAE 28th, Qatar 30th, Jordan 39th, Kuwait 76th, Saudi Arabia 77th, Yemen 123rd and Egypt 135th. The Index reflects:

- The degree to which a nation's Laws protect private property right;
- The degree to which the government enforces those Laws;
- The likelihood that private property will be expropriated;
- The independence of the judiciary;
- The existence of a judiciary free from corruption; and, the ability of individuals and businesses to enforce contracts.

Notwithstanding this poor showing, 13-15% of the Government of Lebanon (GOL) revenue comes from real estate transactions and property taxes. During the first half of 2012, GOL collected L.L444 billion in property taxes, up 6.5% for the same period the previous year<sup>16</sup>.

This section of the RAP outlines the existing legal and policy framework related to land acquisition and resettlement in Lebanon, the process primarily controlled and managed by Decree 3339 of 1930, the *Real Estate Law* and Law 58 of 1991, the *Expropriation Law*; and identifies gaps in expropriation and resettlement policy and procedure between Lebanese Law and World Bank policies.

## 5.2 The 1930 Real Estate Law and Amendments

Real estate Laws and regulations in Lebanon date back to the French Mandate and its immediate aftermath. Decision 144/S of 10thJune 1925 defines state owned public property to include the seashore, rivers, lakes and watercourses. Decision275 of 25thMay 1926 defines state-owned private property that may be sold.

The primary legislative instrument is Decree 3339 dated 12th November 1930, generally referred to as the *Real Estate Law*, which deals with all aspects of property acquisition and ownership. It also extends state ownership to include *the ground and everything above and under the ground*.

Land ownership and related legal entitlement in Lebanon is gender-neutral and ownership and entitlement disputes are frequent, except where land is subject to uncontrolled movement, particularly the resettlement of persons displaced by civil unrest and invasion. Due to the system of extended families and the attitude to land holding, an individual plot may have a large number of owners. Since ownership is recorded in terms of shareholding, the value of any transaction for an individual owner can easily be determined.

<sup>&</sup>lt;sup>15</sup> A series of 10 economic measurements created in 1995 by the Heritage Foundation and the Wall Street Journal to determine financial stability.

<sup>&</sup>lt;sup>16</sup>*The Monthly*, Information International, November 2012.

## 5.3 Pre and Post 1991 Tenancies

Prior to 1992, rent Laws permitted tenants to automatically renew their contracts and limited the ability of landlords to raise rent other than by minor increases at each contract renewal. It was therefore common for tenants no longer residing at the property to sublease it. With the progressive decrease in the value of the Lebanese Pound (Livre) against the US Dollar from about LL3 in 1975 to aroundLL1500 in the 1990s and where it remains today, rent incomes became progressively insufficient to enable landlords to meet their responsibilities for structural maintenance. To exacerbate the problem, tenancies could be willed through inheritance to offspring who were also resident at the property. Given the high prices in today's buoyant property market, it is not uncommon for landlords or developers to pay tenants six-figure sums to vacate the property and give up their rights under the old rent Laws.

The new tenancy Laws enacted in 1991 relaxed rent control and gave landlords the right to repossess their property at the end of each contract, which for long-term rentals is every 3 years. The new Laws did not curtail the inheritance of pre-1991 tenancies but with time and the progressive break-up of extended families, the practice is dying out.

In the event of loss of tenancy through expropriation, compensation is divided between the landlord and the tenant on the basis of the economic value of the tenancy. Thus the landlord is compensated for loss of income as well as for the property while the tenant receives sufficient funds to rent alternative accommodation or make a down payment towards property purchase.

## 5.4 The 1991 Expropriation Law

Lebanese Law protects the right to the private ownership and entitlement of land and provides a legislative framework for expropriation that includes the determination of compensation and an appeals procedure for the resolution of disputes. The expropriation requirements for any particular project are contained within an Expropriation Decree that is specific to the project, issued by the Council of Ministers (CoM). If after eight years from the date of the decree the project has not been implemented, the provision for expropriating plots expires and the decree is annulled.

Law 58 dated 29th May 1991 authorises expropriation of private property in the public interest only where deemed to be *for the public utility*, and only in exchange for fair and adequate compensation as determined by an independent judicial committee, the *Expropriation Commission* (EC). Compensatory payments are always monetary awards and comprise two components:

- Payment for damage to or loss of assets, such as buildings, trees and fences; and
- Compensation for the value of the land.

Assessments of the Commission are considered final unless the claim of public interest is challenged by the affected individual. This right to challenge the claim does not extend to an association, municipality, NGO, or corporate entity.

The *Expropriating Agencies* for the Bisri Project will be the Project Proponent CDR, the nine municipalities with land within the inundated area, and the District (*Ka'em-Makamiyah*) of Jezzine and Chouf. The nine municipalities are:

In the Caza of Chouf:

- Mazraat El Dahr; Bsaba, Mazraat El Chouf, Aamatour, Bater.

In the Caza of Jezzine:

- Midane, Benouati, Aariye, Bkassine.

Areas not covered by a municipality are directly administered by the Caza. Thus, the Ka'em-Makam (head) of the Jezzine Caza will be the administrative agency for land in Bisri, Harf, Ghbatiyeh, and Bhannine while the Ka'emMakam for Chouf will be the agency for Kirbet Bisri and Deir El-Moukhaless.

## 5.5 Laws related to usage of natural resources

Acquired water rights were recognized in the Order 320 of May 26, 1926, which stated that the water resources were exclusively the property of the State or the Public Domain. It was seen fit to assign a number of exceptional rules for the use of water. A major exception was recorded in Article 3 of Order 144 of June 10, 1925, which specifies the following:

Within the public domain, people who had rights of ownership or use under the old legal documents before the implementation of the Order are entitled to a fair and prior compensation for recovery of their rights for public use.

## 5.6 World Bank Safeguards Policies

#### 5.6.1 General

In World Bank-assisted projects, borrowers are expected to take all necessary measures to mitigate adverse social impacts, including those associated with land acquisition. World Bank Operational Policy 4.12, Involuntary Resettlement, provides essential guidance on objectives and principles that are applicable in projects generating land acquisition and resettlement-related impacts.

Every reasonable effort is to be made to avoid or minimize the need for land acquisition, and to minimize all resettlement-related adverse impacts. If land acquisition and associated adverse impacts cannot be avoided altogether, the principle objective of the RAP, and its implementation, is to ensure that all persons subjected to adverse impacts are compensated at replacement cost (as defined below) for expropriated land and any other lost assets, and otherwise provided with any other forms of assistance necessary to provide them with sufficient opportunity to improve, or at least restore, their incomes and living standards.

## 5.6.2 Key Principles

To achieve this objective, OP 4.12 establishes key principles to be followed in resettlement planning and implementation. Of particular relevance for the proposed project are the following:

- a) Wherever possible, project design and the RAP should be conceived as development opportunities, so that affected persons may benefit from the services and facilities created for, or by, project activities.
- b) All affected persons are entitled to compensation for lost assets, or to alternative but equivalent forms of assistance in lieu of compensation; lack of legal rights to the assets lost will not ban affected persons from entitlement to such compensation or alternative forms of assistance.
- c) Compensation rates as established in the RAP refer to amounts to be paid in full to the individual or collective owner of the lost asset, without depreciation or deduction for any purpose.
- d) When cultivated land is acquired, it is often preferable to arrange for land-for-land replacement. Where suitable alternative land is not available, or at the preference of the affected person, compensation in cash at full replacement cost is appropriate.
- e) Replacement house plots, sites for relocating businesses, or agricultural land should be of equivalent use value to the land that was acquired by the project.
- f) Compensation for land and other assets should be paid prior to the time of impact, so that new houses can be constructed, fixed assets can be removed or replaced, and other necessary mitigation measures can be undertaken prior to actual displacement. Adequate transitional support should be provided to affected persons or businesses required to relocate because of the project.
- g) Affected persons should be consulted during RAP preparation and project implementation; the RAP is publicly disclosed in a manner accessible to affected persons.
- h) The previous level of community services and facilities, and access to water or other physical resources, will be restored after resettlement.
- i) The borrower is responsible for meeting costs associated with land acquisition and resettlement, including for payment of compensation at replacement cost. Financial resources will be made available when required.
- j) The RAP will include adequate institutional arrangements to ensure effective and timely implementation of its provisions.
- k) Adequate arrangements for internal and external monitoring of RAP implementation will be established.
- Methods by which affected persons can pursue project-related grievances will be established as necessary, and information regarding these grievance procedures will be provided to affected persons.

## 5.6.3 Eligibility for Benefits

According to the World Bank definition, "affected persons" refers to all the people who, on account of the activities listed above, would have their (1) standard of living adversely affected; or (2)right, title, interest in any house, land (including premises, agricultural and

grazing land) or any other fixed or movable asset acquired or possessed temporarily or permanently; (3) access to productive assets adversely affected, temporarily or permanently; or (4) business, occupation, work or place of residence or habitat adversely affected.

OP 4.12 (Para. 15) further distinguishes among three categories of eligibility criteria for affected persons:

- (a) Those who have formal legal rights to land (including customary and traditional rights recognized under the laws of the country);
- (b) Those who do not have formal legal rights to land but have a claim to such land or assets provided that such claims are recognized under the laws of the country or become recognized through a process identified in the resettlement plan; or
- (c) Those who have no recognizable legal right or claim to the land they are occupying.

#### 5.6.4 Replacement Costs

"Replacement cost" is defined as follows: For agricultural land, it is the pre-project or predisplacement (whichever is higher) market value of land of equal productive potential or use located in the vicinity of the affected land, plus the cost of preparing the land to levels similar to those of the affected land, plus the cost of any registration and transfer taxes. For land in urban areas, it is the pre-displacement market value of land of equal size and use, with similar or improved public infrastructure facilities and services, and located in the vicinity of the affected land, plus the cost of any registration and transfer taxes. For houses and other structures, it is the market cost of the materials to build a replacement structure with an area and quality similar to or better than those of the affected structure, or to repair a partially affected structure, plus the cost of transporting building materials to the construction site, plus the cost of any labor and contractors' fees, plus the cost of any registration and transfer taxes. In determining replacement cost, depreciation of the asset and the value of salvage materials are not taken into account, nor is the value of benefits to be derived from the project deducted from the valuation of an affected asset. Where domestic law does not meet the standard of compensation at full replacement cost, compensation under domestic law is supplemented by additional measures so as to meet the replacement cost standard.

Where land acquisition is minor in scale and economic impact, compensation in kind or in cash often is sufficient as a means of impact mitigation. Where land acquisition is extensive, where land acquisition directly and significantly affects the affected persons' means of livelihood, or where land acquisition requires the physical relocation of affected households, additional mitigation measures are necessary. For the proposed project, persons deemed "significantly affected," and hence eligible for additional forms of assistance, include: persons losing more than 10 percent of their productive land area, persons whose livelihoods are directly and significantly affected regardless of extent of land loss, and persons required to physically relocate homes or businesses because of the project.

## 5.7 World Bank Procedures for Land Acquisition and Resettlement

To ensure that its key principles are put into practice in an efficient manner, OP 4.12 requires borrowers to follow procedural steps in planning and implementation. The initial step is to determine which GoL entity bears primary organizational responsibility for all

aspects of resettlement planning and implementation. CDR bears primary responsibility in the project. Other key procedural steps required by the World Bank include the following:

<u>Eligibility criteria and project cut-off date</u>: The borrower must establish project-specific eligibility criteria incorporating all persons deemed affected by the project and establishing eligibility for compensation or other assistance as a result of all project-related impacts. This information is described in the RAP text and is summarized in a separate Entitlements Matrix. To prevent opportunistic migration into the project area for the purposes of claiming compensation or other assistance, the borrower formally adopts a project cut-off date, and makes the cut-off date known within project-affected areas. Persons entering the project area, or initiating improvements to property, after the established cut-off date need not be considered eligible for compensation or other assistance.

<u>Valuation and compensation procedures</u>: The borrower establishes technical standards and operating procedures for valuation of expropriated land and other assets. Valuation methods must be based on the replacement cost criterion. Where cash compensation will be paid, the borrower establishes and discloses unit compensation rates, categorized by type or productivity of land, type of structure, and type of other fixed assets. The borrower also devises transparent processes for delivery of compensation to affected persons, without deduction for any purpose, prior to their loss of land or other assets.

<u>Arrangements for economic rehabilitation of affected persons</u>: For persons who are directly and significantly affected by the project, the borrower establishes means by which they may improve, or at least restore, their incomes or livelihoods. The form and extent of livelihoods assistance (supplemental to compensation for land or other assets) may vary, depending on the nature of the impact and the availability of feasible alternative mitigation measures. It is also important for the borrower to consider how affected persons may obtain opportunities to benefit directly as a result of the project. This may include opportunities for temporary construction employment, to contract for services during construction, to provide vendor service following highway construction, or other opportunities that may arise.

<u>Arrangements for relocation of displaced households or businesses:</u> In addition to compensation, the borrower provides transitional assistance sufficient to cover the costs of moving, temporary living subsidies until alternative structures are available, and payment for (or waiving of) any fees (registration or titling, utility hook-ups, other) imposed as a result of relocation. Where replacement housing is provided by the project in lieu of compensation, the borrower ensures that housing meets minimum standards for sanitation and safety, ensures provision of adequate community infrastructure and access to services, and takes measures, as necessary, to consult host communities receiving 'resettlers'' after resettlement.

<u>Financial and organizational arrangements</u>: A budget reflecting all costs for compensation, other assistance, administration, and contingencies is included in the RAP, which also clearly establishes financial responsibility and arrangements for fund flow. The RAP also includes a time-bound resettlement implementation schedule, keyed to the overall schedule for project implementation. The RAP defines roles and responsibilities for all organizations involved in resettlement implementation, and provides management arrangements for responding to unforeseen circumstances that may arise.

<u>Consultation and disclosure procedures:</u> Providing information to, and consulting with, affected persons is essential to a process intended to enable them to adapt to changed living conditions following land acquisition or resettlement. OP 4.12 requires borrowers to consult with affected persons during the RAP preparation process, and, through monitoring or other means, throughout the resettlement implementation period. The RAP, in draft and final versions, is disclosed in a manner accessible to affected persons.

<u>Resettlement monitoring arrangements:</u> OP 4.12 generally requires borrowers to make arrangements for both internal and external resettlement monitoring. Internal monitoring is undertaken by, or for, the primary implementing agency to track land acquisition, payment of compensation, and other aspects of implementation that may have a direct impact on overall project progress. External monitoring is normally undertaken by an entity independent of the implementing agency, and focuses on all aspects of resettlement implementation as they relate to fulfilment of RAP requirements and achievement of RAP objectives. External monitoring identifies problems as they arise in implementation, and monitors affected persons' views regarding implementation effectiveness. Periodic external monitoring reports are prepared and submitted to both CDR and the World Bank.

<u>Grievance procedures:</u> The borrower is required by OP 4.12 to ensure that affected persons are aware of, and have access to, effective means to raise grievances associated with land acquisition and resettlement. Grievance procedures can consist of customary arrangements for dispute resolution, where such can be expected to manage the range of issues associated with land acquisition or resettlement, or formal grievance arrangements established solely for project purposes, or a combination of both. The borrower's grievance procedures describe means by which grievances can be raised, organizational arrangements and performance standards for responding to grievances received means of appeal, and arrangements for recording grievances and system results.

## **5.8 Policy Provisions Specific to the Project**

As stated above, special policy provisions are necessary to meet required standards and procedures of OP 4.12. In some cases, this reflects gaps between OP 4.12 policy standards or procedures and GoL laws and regulations. In some cases, this reflects identified implementation performance gaps, where GoL laws and regulations are not effectively observed or enforced. These special policy provisions follow.

## 5.8.1 Establishing an eligibility cut-off date

Establishing and disseminating an eligibility cut-off date protects the interests of both GoL and the potentially affected people.

The 2014 household Survey, and based on the final expropriation file, has identified and counted the number of Lands owners, assets and occupants. *For this project, the cut-off date for eligibility was established as March 20, 2014*. Establishing the official project cut-off date at or near the end of the census survey, and clearly disseminating information regarding the cut-off date within the project area, provides the primary basis for determining who is eligible for compensation or other assistance. This protects GoL and the project from opportunistic migration into, or new construction in, the project area by persons seeking compensation or assistance. This also informs potentially affected persons

that compensation or assistance is not necessary for land occupied, or assets constructed or improved, after the cut-off date.

Because mistakes are sometimes made in the census survey, households with a legitimate claim to use or occupancy of land, or whose assets were missed or misrepresented, may establish eligibility for compensation or assistance. In such cases, CDR can attest that the claim in question is legitimate, and that the occupancy or use was established prior to the cut-off date. Persons who believe they have been unfairly denied eligibility for compensation or assistance may also avail themselves of the project grievance process.

#### 5.8.2 Compensation for land at replacement cost

Land owners, or persons with "legalizable" claims to land, who are affected by land acquisition in the project are eligible to receive compensation at replacement cost. Valuation for land (and other assets) has been conducted by CDR.

#### 5.8.3 Compensation for structures and other assets at replacement cost

All persons affected by loss of crops, productive trees, housing, ancillary structures, fences, water facilities, or other fixed assets are eligible to receive compensation at replacement cost. Compensation for structures and other fixed assets is paid without depreciation because of age or condition. Lack of legal title, permit or registration is not a barrier to compensation for structure and other assets.

As an alternative to compensation for housing at replacement cost, affected persons may be provided with direct replacement housing of an equivalent standard to prior housing, at a site with equivalent locational advantages. Such replacement housing is provided to affected persons with security of tenure comparable to their prior housing arrangements, and without imposition of fees or other transaction costs.

#### 5.8.4 Transitional assistance for displaced households

Any households affected by housing demolition caused by the project will be provided with transitional assistance, which will consist of a moving allowance sufficient to cover relocation expenses, a temporary living allowance sufficient to cover living costs for a reasonable period in which replacement housing can be purchased or constructed, and other assistance that may be needed to prepare a replacement site for construction or habitation.

#### 5.8.5 Transitional assistance for displaced businesses

Any person or commercial entity affected by temporary suspension of business because of loss of land or structures caused by the project will be provided with transitional assistance, which will consist of a moving allowance sufficient to cover relocation of all equipment, fixtures and inventory; an allowance to cover temporary income or profit losses for a reasonable period in which business can be restored, and payment for any other transaction costs associated with restoring operations.

#### 5.8.6 Assistance to squatters or others lacking title or legal rights

All affected persons are eligible for compensation at replacement cost for lost structures or other assets. Squatters or others lacking legal title to land, or who have no 'legalizable' claims to land, are provided transitional assistance in lieu of land compensation. The

transitional assistance may be financial (in the form of a supplemental adjustment allowance) and/or technical (e.g., assistance in locating alternative sites for residency or conducting business). In any such cases, the affected person is afforded the opportunity to restore residence, agricultural production, or business operations under terms comparable to those existing before displacement, and with reasonable security of tenure.

#### 5.8.7 Assistance to shareholders or labours

Shareholders or labours whose livelihoods are disrupted as a result of the project land acquisition are eligible for temporary living support. This support is proportional to the extent and duration of livelihood disruption.

#### **5.8.8** Assistance to affected members of vulnerable groups

Persons with specific disadvantages often face additional burdens or barriers in adjusting to significant loss of land (e.g., more than 10 percent of their productive land holding), loss of livelihood, or physical relocation. The project defines the following as vulnerable persons: the blind, elderly living alone, persons with physical disabilities, persons with mental disabilities, and orphaned minors (under 16 years of age). Vulnerable persons significantly affected by the project are eligible to receive additional assistance. The form and extent of assistance to be provided may vary depending on the form and extent of vulnerability in each locational context, or may be provided in the form of a vulnerability assistance allowance.

#### 5.8.9 Restoration of public or community facilities and services

Where the project construction requires demolition of public infrastructure, CDR ensures timely replacement, at a standard higher than, or at least equal to, the infrastructure that was lost. Where road construction may impede access to public or community services, including religious facilities, CDR undertakes timely measures to ensure that access is fully restored. To maximize the development impact of the project, opportunities to improve local infrastructure and access to services should be assessed and considered; there is little point in seeking to replace, to the same standard, infrastructure or facilities that are already substandard, obsolete, or over-utilized.

## 5.9 Discrepancies between Lebanese Law and World Bank Policy

From a comparative analysis of Lebanese resettlement policies and procedures and World Bank OP 4.12 safeguard policy on Involuntary Resettlement, the most significant issues upon which current local practice deviates from Bank requirements are the following:

- The extent of stakeholder consultations;
- The participation of PAPs in the resettlement process;
- The mechanism for the payment of compensation;
- The recourse to grievance redress mechanisms; and
- The treatment of those who occupy or use land without entitlement.

When differences exist between the Bank Policy on Involuntary Resettlement OP 4.12 and relevant Lebanese laws and regulation, the Bank Policy will prevail. The detail of these

deviations and the measures proposed to resolve them for the Bisri Project are given in Table 5-1.

Lebanese Expropriation Law	World Bank OP 4.12 Requirement	Proposed Gap-Filling Measures for Bisri
Stakeholder Consultations		
Expropriation is initiated by a Council of Ministers Decree signed by the President with no requirement for prior public debate.	The public, including potential PAPs, should be informed of the planned project as early in the project cycle as is feasible.	Stakeholder consultations have been held in several project affected villages on three separate occasions. Sessions have also been held for Greater Beirut water consumers, the main beneficiaries, and for institutional stakeholders.
		A Project Information Centre (PIC) will be established once the Expropriation Decree is passed.
		CDR will follow other provisions of the GBWSAP <i>Consultation and Communication Programme</i> issued at the outset of the project.
PAP Participation		
There is no mechanism for the participation of PAPs, and no requirement to inform PAPs until publication of the Expropriation Decree	PAPs must be informed, consulted and given the opportunity to participate in planning, implementation and monitoring of the expropriation process and resettlement.	The Public Consultation Sessions have elicited PAP comment and concern, orally and in writing. Where written comments have been made, written responses by the ESIA/RAP Consultant have been included in both the ESIA and the RAP.
		The ESIA/RAP Consultant has established a dedicated mobile phone number and email address that is publically announced in the Press and at sessions to which PAP queries and comments can be directed.

#### Table 5–1: Expropriation Procedural Gaps and How to Fill Them

Lebanese Expropriation Law	World Bank OP 4.12 Requirement	Proposed Gap-Filling Measures for Bisri
Compensation Terms		
Compensation is by a one-off cash payment made	All compensation is to be paid in full	• The `25% rule' will not be applied and all
via an Escrow account.	and at replacement costs, before the	land take will be compensated without
	land and /or assets expropriated are	reduction for added value before land take
With PAPs appealing, they will receive the 100%	taken over.	and at replacement cost.
of their awards and Land Take over is executed.		
	Alternatives to cash compensation are	
With CDR appealing, PAPs will receive the 90% of	to be offered where practical (i.e. land	
their awards and the balance is left upon the	swap, housing provision) and if	
appeal decision while Land Take over is executed.	preferred by PAPs.	
These is no musicing for comparation in lind	Resettled PAPs are also eligible for	
There is no provision for compensation in kind,	additional payments; e.g. moving	
land swaps, housing provision, or payment over time.	expenses, transport, small business	
ume.	development support, skills training, etc.	
Where access is to be provided, 25% of a plot		
may be taken for no compensation on the basis	The compensation offered for land	
the remaining 75% will be of increased value.	should be the full commercial value for	
	the entire area to be expropriated.	
Grievance Redress		
There is no just and robust procedure to fully	Develop a specific means of registering	In recognition that poor PAPs may be deterred
address grievance other than final appeal, the	and processing grievances at no cost to	from submitting Appeals by the cost, the
outcome of which is binding on all parties. A	PAPs.	project proponent will pay the Appeal
judge sits on the Appeal Committee and there is		application fee and the cost of legal
no higher appeal to the Court.		representation of those PAPs whose total
		landholding is less than 1,000 m <sup>2</sup> and/or their
Poor PAPs on low incomes are deterred from		total asset value is less than LL 10 million. The
appealing by (i) the requirement to be legally		mechanism to provide this will be via a grant to

Lebanese Expropriation Law	World Bank OP 4.12 Requirement	Proposed Gap-Filling Measures for Bisri
represented, and (ii) the appeal application fee.		local NGOS, CBOs and legal practitioners in exchange for <i>pro bono</i> services <sup>17</sup> .
(The provision for the Appeal Committee to take 0.3% of any additional award is no longer implemented).		
PAPs without Title		
There is no provision for directly compensating PAPs without title to the land or assets being expropriated. In such cases, compensation is given to the title holder and it is left to the title holder to pass it on to the PAP. Being outside the expropriation procedure, the PAP has no access to Appeal.	All PAPs to be compensated for loss of livelihood, loss of access to land and assets, whether or not they have title to the facilities used.	The 100% survey of PAPs resident within the inundated area without title has identified the improvements made to property – building renovations, soil improvement, own crops, etc., and these will be dealt with through ad hoc payments from CDR Expropriation Department. Almost all of those within this group are non-Lebanese, not only without title but also without a formal employment contract, work permit or residency.
		Where a PAP without title is due compensation, the award is made to the title-holder and the PAP signs to confirm his/her entitlement has been received. <sup>18</sup>

<sup>&</sup>lt;sup>17</sup> There are a lot of NGOs and CBOs in Lebanon. CDR will identify one or two NGOs which are willing to provide such services and sign a MOU with them prior to actual expropriation start.

<sup>&</sup>lt;sup>18</sup> In the case of the title holders of the property cannot be found or refuse to sign the compensation package, or do not want to claim the compensation at CDR, CDR will pay the compensation directly to affected people without any legal title based on the actual impacts.

# **6 COMPENSATION ENTITLEMENTS**

## 6.1 **Policy and Principles of Compensation Entitlement**

Resettlement and compensation are best approached as an opportunity to develop and improve living standards, and potentially stimulate economic growth rather than a project's requirement, obligation and target,

In accordance with Lebanese expropriation procedures, rates of compensation shall be determined by the Expropriation Commission (EC)upon the receipt of the approved-on Expropriation Decree that will be based on the completed Expropriation Files, that details the cadastral and ownership information by plot with a census counting all fixed and movable assets that will be lost to the project. Bank funded projects are expected to compensate all persons affected by the project and for all losses of assets and investments.

While eligibility for compensation will be detailed in the sections hereafter, the compensation shall be due for, but not limited to, the following:

- **Land** is valued at current local market rates, the factors that may affect its value taken into consideration, including but not limited to, size, shape, location within the valley, access, susceptibility to annual flooding and soil conditions;
- **Buildings** are valued based on its replacement cost by square meter, taking into consideration, materials, use, fixtures and interior decoration. Commercial premises are generally valued higher than residential properties;
- **Fixed Assets** such as poly-tunnels, stock-pens and irrigation systems, are valued at full replacement cost;
- **Un-harvested Crops** are compensated according to their full value at market, the calculation is different for field crops and perennial crops;
- **Business Evaluation** is based on audited accounts, or where unavailable, on evidence gathered from site inspection. Compensation includes provision for loss of business and clientele, loss of productive time, and the expenses associated with relocation;
- **Transition costs Transition costs** are based on the full costs incurred by relocating residences and/or business enterprises, at the full market value of time of moving.
- **Cultural assets** will be relocated on the project's expense in collaboration with DGA.

The EC will be scrupulous about including every relevant factor of time and/or cost incurred by PAPs. The rule of thumb is that claimants show documents or other *prima facie* evidence of the loss or injury suffered or to be incurred.

## 6.2 Compensation Rates

The Expropriation Department at CDR provided the ESIA Consultant with Compensation Costs General Standards for various lost assets. The information provider insists on the fact that the listed figures are to be considered for general guidance only, because it all depends upon the final assessment of the EC and their Field Inspectors who will inspect the properties and existing assets for fair valuing. Therefore, the below indicative rates and are used to estimate the overall operation of lands acquisition and lost assets compensation budget. It is worth noting that Bank funded projects are expected to compensate all Project PAPs for all incurred losses at the value of replacement cost. The actual compensation rates will be determined by Expropriation Commission based on the actual market prices of affected assets at the time of expropriation.

LAND		LBP/m <sup>2</sup>		
Accessible Natural Pine woodland		50,000		
Irrigated Agricultural field, Riparian to river		50,000		
Irrigated Agricultural field, <100m from river		40,000		
Irrigated Agricultural field, >100 m from river				
Abandoned agricultural land		40,000		
Other open land, good soil cover, flat		40,000		
Other natural woodland		40,000		
Natural bush vegetation, flat		40,000		
Other open land, poor soil cover, sloped		30,000		
Natural bush vegetation, sloped		30,000		
Other open rocky and steep slopes lands		20,000		
STRUCTURE		LBP/m <sup>2</sup>		
New house		500,000		
Basic house, concrete				
Old house renovated				
Storage room, concrete				
Old degrading house				
Old house				
Concrete shelter for Agricultural workers		50,000		
Shelter, wood, plastic		25,000		
Animal shed, concrete walls and floor		15,000		
Tent, cloth	1	10,000		
Land Attachments Assets	Unit	LBP		
Water ground tank, concrete	cubic meter	100,000		
Water tank, elevated, plastic on metal frame	cubic meter	600,000		
Metal mounted shelter square meter				
Metal overhead Pergola square meter				
Metal pipes linear meter				
Water channel, open, concrete linear meter				
Animal enclosure, wire netting, earth floor linear meter				
Metal wired fence linear meter				
Razor wire	linear meter	500		
Agricultural and Irrigation Equipments	square meter	20,000		

#### Table 6–1: Indicative Compensation Rates

LAND		LBP/m <sup>2</sup>		
Poly-tunnel, metal, plastic,	square meter	10,000		
FIELD CROPS		LBP/m <sup>2</sup>		
Rose		50,000		
Other Flowers		50,000		
Strawberry		20,000		
Tomato		20,000		
Lettuce		20,000		
Cabbage		20,000		
Grape Vine		10,000		
Sweet Pepper		10,000		
Basil		10,000		
Grains		5,000		
	LBP/Tre	LBP/Tree		
TREES	Young	Mature		
Pine	150,000	400,000		
Oak	150,000	400,000		
Poplar	40,000	75,000		
Cypress	40,000	75,000		
Cactus	40,000	75,000		
Willow	40,000	75,000		
	LBP/Tree			
TREE CROPS	Young	Mature		
Olive	300,000	750,000		
Mango	200,000	750,000		
Chestnut	200,000	750,000		
Date Palm	200,000	750,000		
Pistachio	150,000	300,000		
Almond	150,000	400,000		
Kiwi	150,000	400,000		
Loquat	150,000	400,000		
Peach	150,000	400,000		
Pomegranate	150,000	400,000		
Avocado	150,000	400,000		
Pear	150,000	400,000		
Orange	150,000	400,000		
Apple	150,000	400,000		
Fig	150,000	400,000		
Lemon	150,000	150,000 400,000		

LAND		LBP/m <sup>2</sup>
Apricot	150,000	400,000
Sumac	150,000	400,000
Pomelo	150,000	400,000

## 6.3 Entitlements

On an individual basis and under the Lebanese expropriation Law, compensation is paid in cash, provided it is adequate, and paid in time and in full. Compensation will be calculated based on replacement cost.

The Cut-off date has been set starting March 20, 2014. This will prevent further population influx to the reservoir area and cease construction licenses within the reservoir. The Cut-off date is the day when CDR and DGUP had published in the press the plots to be expropriated based on the Final Expropriation Files.

#### 6.3.1 Land Ownership

All of the plots required for the construction of Bisri dam and its appurtenances, including the conveyor line, and those that will be inundated by the reservoir, will be compensated to the owner at full market value as described above.

In respect of partial expropriation, three special cases are considered:

- a) **Fragmentation of Landholding:** A PAP whose landholding is reduced to an uneconomic size as a result of expropriation will be entitled to have the residual fragment acquired also and compensated for;
- b) Severance of Land holding: A PAP losing part of a landholding, and where the productive operation of one or both the residual elements of the holding is adversely affected by severance, will be entitled to additional compensation sufficient to allow for continued post-project use of the land at existing levels of productivity. The specific nature of the impact will vary in each case, thus case-by-case studies will be conducted;
- c) **Lands Made Unusable:** A PAP losing part of a landholding, where the residual holding is deemed unsuited for its previous use, or too expensive to return to a state in which its previous use can be maintained, will be entitled to have the whole land acquired and compensated for.

## 6.3.2 Assets

- a) **Residential Structures:** the owner of a dwelling shall be compensated for that dwelling and will be compensated at a rate defined by a valuation committee.
- b) **Non-Residential Structures and Private Infrastructure:** such as poly-tunnels, wells, water tanks, irrigation equipment and farm buildings shall be acquired at full replacement cost.

#### 6.3.3 Field Crops

The value of crops in the field will be assessed based on the average price for such produce over the past three years adjusted for inflation. The yield estimate for each crop will be derived from Ministry of Agriculture statistics for the agro-climatic zone and land classification. Wherever possible the construction programme will accommodate cropping seasons and productive lands acquired only after harvesting.

Vegetables, ground crops and shrubs will be compensated by area, taking into account the above valuing methodology.

#### 6.3.4 Perennial Crops

For perennial crops such as citrus, olive and other productive trees, compensation will be equivalent to the rate of net annual income for the plot, capitalised over a 20-year period. As such, the resulting value will be given by type of tree or crop.

For non-productive trees, the valuation will be based on the market value of the wood, taking into account the species and the size of the tree.

#### 6.3.5 Non-Residential PAPs

Of the 966 plots to be expropriated 621 (65%), are registered to a single owner. The other 35% are registered to multiple owners.

From discussions with Mukhtars in the affected municipalities, it may be safely assumed that where landowners, in total of 765, are permanently absent or otherwise unable to attend to expropriation matters, they have, through a formal Power of Attorney or less formally through family, delegated persons to act on their behalf. In the execution of the Expropriation Law the Expropriation Commission will be required to have sight of POAs or other letters of authority before accepting third party representation.

In Lebanon, a more significant problem will be that joint owners are unable to agree the proportion of land, and hence compensation, to which each is entitled. This needs not however delay expropriation as the compensation award, with or without Appeal, will, in accordance with normal practice, be lodged in an Escrow account where it will remain until such time as the dispute is resolved and each owner can sign to confirm they have received their rightful share.

For those absentee landowners who cannot be located, the procedure will be similar to that for those whose death had not been recorded with the Department of Land Registration. Notices will be placed in the national Press, in nearby villages and, if there is evidence to do so, in Lebanese diplomatic missions abroad. Again, the determined compensation will be retained in an Escrow account until a legally-authorised claimant comes forward. With no time limit on submitting an Appeal, the original award can still be challenged.

A landowner-survey has been undertaken and completed at the outset of the preparation of the present report. The latest Public Consultation Sessions has contributed great deal in reaching out many of these landowners by the Consultant. The findings of that survey has been presented in previous Sections of this report.

#### 6.3.6 Non-Owner Use

In addition to compensation for obvious assets such as land, buildings, trees, crops payments will also be made to tenants, employees and others who may suffer loss, each considered on case-by-case. This type of compensation will be based on the following:

a) **Loss of Tenancy Rights:** Any tenant with a legally valid tenancy will be entitled to compensation in accordance with Lebanese Laws and the World Bank Policy on Involuntary Resettlement OP 4.12 as well as the terms of the tenancy.

While the 2014 Households Survey has counted no Pre-1991Law Tenant, the only one Post-1991-Law Tenant will be given three-month payment at current payment and landlords will be instructed to return any deposit money and advances to these tenants.

- b) Mutual agreement tenancy or work accommodation : Estimated to total 42 households, as presented in Table 4.9, under World Bank OP 4.12, PAPs living under mutual agreement or work-related accommodation are entitled to compensations even where they have no formal tenancy agreement or land use rights, as is in most cases of Bisri residents. Any traditional rights or access rights through family and/or community linkages that are not formally documented will be assessed on the same basis.
- c) **Illegal Occupants** none of the surveyed 49 households declared itself as squatter. Therefore; such occupant category does not apply to the project.
- d) **Loss of Access to Common Property:** All PAPs losing access to common land, such as traditional grazing rights, will be entitled to a portion of the compensation available in proportion to their share. Such rights are absent within the project area.

#### 6.3.7 Loss of Income and Loss of Livelihood

Those who lose employment will be entitled to compensation for their loss of earnings and potential loss of livelihood. The more legally settled and longer the employment history of any worker is, the higher will be the compensation the worker will get. There could be number of employment categories as it follows:

- a) **Full time Employee**: Based on the latest Households survey, none of the 70 fulltimer employees, works based on a formal employment contract. In all cases, the Project will compensate full-time workers under no contract, at a rate of 10USD daily for a total of 156 days.
- b) **Part time / Occasional and Seasonal workers**: The Survey revealed a total number of 33 part time seasonal workers in the area of the project. These workers will be compensated at their current wage for a period of 3 months.

Transitional costs will be included as part of the compensation to help all the above PAPs in moving their movable goods and assets.

## 6.3.8 Consideration of Foreign Nationals

A high proportion of Bisri resident PAPs is foreign nationals working as farm labourers, predominantly Syrian, with some Kurds and a few Egyptians, together with Palestinians from the refugee camps in Saida<sup>19</sup>. Some Syrian seasonal workers have chosen not only to remain on site and not to return to the present turmoil of the on-going Syrian uprising but also to bring some of their relatives into the Valley fleeing the continuing civil unrests back home.

Among other objectives, the 2014 Jan-Feb Households Survey aims at updating the statistics and a better understanding of the foreign population socio-economic status, in Bisri Valley. Table 6-2 below summarizes the findings of the 2014 Social Survey with regard to the foreign population and Refugees distribution.

#### Table 6–2: Bisri Valley Foreign Population and Refugees Distribution

Valley Foreign Population	individuals	households
Other Arabs Non-Refugees	72	14
Other-Arab Refugees Registered with UNCHR	79	17
Other-Arab Refugees not Registered	23	4
GRAND TOTAL	174	35

The 2014 Social Survey revealed that there were at the time of the survey, 174 declared non-Lebanese residents. While 72 individuals have considered themselves non-refugees, the remaining 102individuals (79+23) have declared themselves war refugees; but not all these are registered with the UN High Commission for Refugees.

The remaining 72 residing non-refugees in the Valley, will either be compensated, as their Lebanese counterparts under the Lebanese Law or to the World Bank O.P 4.12 Policy on the Involuntary Resettlement. This depends on their residency, employment, tenancy, status etc as explained above.

#### 6.3.9 Other Costs

Dismounting, displacing and rebuilding the cultural assets: The costs for dismounting, displacing, rebuilding and lands cost to relocate Mar Moussa Church and Ste- Sophia Monastery and the Roman columns must be covered by the project<sup>20</sup>.

#### 6.4 Entitlement Matrix

As said earlier and under the World Bank funded Projects, all PAPs shall be entitled to compensation at replacement cost for affected assets or loss of livelihood and income.

<sup>&</sup>lt;sup>19</sup>While the 2010 Labour Law permits Palestinian refugees in Lebanon to work outside their camps, the provisions for issuing work permits have never been implemented.

<sup>&</sup>lt;sup>20</sup> The details of cost are included in the ESIA.

To prevent opportunistic migration into the Project Area, for the purpose of claiming compensation or other assistance, a Preliminary cut-off date of Eligibility to compensation has been set as of <u>March 20, 2014</u>. Establishing an official cut-off date for the project provides the primary basis for determining who is eligible and for what compensation and would protect the interests of both the GoL and the potential PAPs. Eligibility for compensation for the losses occurring and status of persons affected, with the compensation basis are presented in Matrix Table below. The compensation matrix has been developed based on the applicable Lebanese Laws and the requirements of the World Bank OP-4.12 Policy on Involuntary Resettlement.

#### Table 6–3: Entitlement Matrix

Eligible Persons		Nr of households/persons	Loss of:	Compensation Payable
Lebanese Nationals	Resident Landowners Living in the <u>area to</u> <u>be expropriated</u> and do rely on owned land for their livelihood	6/17	Land House Structure Trees Crops other assets livelihood	<ul> <li><u>PAPs shall be compensated at the replacement cost as estimated by the EC for:</u></li> <li>land loss and disturbance of livelihood;</li> <li>Transitional allowance for moving of household and belongings;</li> <li>income and loss of earnings;</li> <li>costs incurred for improving the property assets and land productivity;</li> <li>rehabilitation that is sufficient to enable PAP to re-establish in similar condition;</li> <li>allowances for continued post project use of any lands at existing levels of productivity;</li> <li>assistance of replacing and transition costs to new location for PAP's movable goods and assets.</li> </ul>
	Non-absentee Landowners where at least one of these two criteria applies: - Living in the <i>Project catchment</i> <i>area</i> - do rely on owned land for their livelihood	90/-	Land Structure Trees Crops other assets livelihood	<ul> <li><u>PAPs shall be compensated at the replacement cost as estimated by the EC for:</u></li> <li>land loss and disturbance of livelihood;</li> <li>income and loss of earnings;</li> <li>costs incurred for improving the property assets and land productivity;</li> <li>rehabilitation that is sufficient to enable PAP to re-establish in similar condition;</li> <li>allowances for continued post project use of any lands at existing levels of productivity;</li> <li>assistance of replacing and transition costs to new location for PAP's movable goods and assets.</li> </ul>
	Absentee Landowners	765/-	Land other assets	PAPs shall be compensated at the replacement cost as estimated by the EC for: - land loss ; - consequential loss of any land's asset.
	Total of Landowners	861/17		

Eligible Persons			Nr of households/persons	Loss of:	Compensation Payable
	Non	-Owner residents	8/47	House Structure Trees Crops other assets livelihood	<ul> <li>PAPs shall be compensated at the replacement cost as estimated by the EC for the housing tenancy: <ul> <li>those with Tenancy post-1991 contract at a rate of 3 months payment and landlord is instructed to return all in-advance money received to tenant;</li> <li>those with no Formal Tenancy Contract for the incurred costs for improvement brought to the land and property as valued by the EC as a case-by-case basis;</li> <li>'PAPs shall be compensated at the replacement cost as estimated by the EC for other than housing:</li> <li>any consequential loss of trees and crops and other land attachments;</li> <li>assistance to recover livelihood and rehabilitation.</li> <li>assistance of replacing and transition costs to new location for PAP's movable goods and assets.</li> </ul> </li> </ul>
SI	Labor residents	Non refugees	7/36	Job Full timer / Part timer and Shelter	<ul> <li><u>PAPs shall be compensated for Jobs loss as it follows:</u></li> <li>loss of income of full timer at a rate of 10\$ daily for total of 156 days.</li> <li>loss of income of part timer for 3-month-payment based on their currently received monthly wage.</li> <li><u>PAPs shall be compensated for shelter loss as it follows:</u></li> <li>those with Tenancy post-1991 contract at a rate of 3 months payment and landlord is instructed to return all in-advance money received to tenant;</li> <li>those with no Formal Tenancy Contract for the incurred costs for improvement brought to the land and property as valued by the EC as a case-by-case basis.</li> </ul>
oreigners-		Refugees	4/28	Shelter	Project will Provide assistance to get PAPs connected to the UNHCR.
For	Non Labor residents	Non refugees	7/36	Shelter	<ul> <li><u>PAPs shall be compensated for shelter loss as it follows:</u></li> <li>those with Tenancy post-1991 contract at a rate of 3 months payment and landlord is instructed to return all in-advance money received to tenant;</li> <li>those with no Formal Tenancy Contract for the incurred costs for improvement brought to the land and property as valued by the EC as a case-by-case basis.</li> </ul>
		Refugees	17/74		Project will Provide assistance to get PAPs connected to the UNHCR.
Total of residents in the Valley*			49/238		

\*the 49/238 Households/persons include the 6/17 Resident Landowners, as above. All Resident Lebanese Nationals are from 14 Owner and Non-owner households while all foreigners are from 35 households totaling the 49 households.

# 7 INSTITUTIONAL ARRANGEMENTS

## 7.1 CDR Expropriation Department (ED)

Within the Legal Affairs Division of CDR, the Expropriation Department (ED) Manager reports directly to the Legal Affairs Divisional Director. The ED works closely with the Projects Division from the initiation of the Expropriation Decree until the settlement of payments.

The primary tasks of the ED are to:

- Ensure expropriation tasks are completed in accordance with this RAP which is prepared based on relevant Lebanese Laws and the World Bank Policy on Involuntary Resettlement OP 4.12 embedded into the Loan Agreement;
- Provide technical assistance to the Expropriating Agencies;
- Liaise with the project engineers drafting the Expropriation Decree and with the consultants commissioned to prepare the Expropriation Files;
- Advise property owners and tenants of the documentary proof of entitlement to be submitted;
- Verify the details of the Expropriation Files;
- Steer the Expropriation Decree through Legal Affairs Division and CDR Board approval and subsequently Council of Ministers approval and issue; and,
- Monitor and evaluate the expropriation process and its outcomes.

The ED will continue to verify the Expropriation Files after Decree approval and will forward them to the Expropriation Commission (EC). As soon as the EC determines the indemnity for different assets, ED is notified of the Commission's decision, CDR deposits the determined indemnity value and the ED informs the beneficiaries of the deposition.

ED at CDR is well staffed and has long experience in dealing with expropriation and compensation involved in various construction projects including some Bank financed projects.

## 7.2 Required Documentation

Once approved by CoM, the Expropriation Decree is published in the Official Gazette and the details of the land to be taken published in two national newspapers for a period of 15 days. Thereafter, the Decree should be executed, i.e. the land taken over, within a period not exceeding eight years from the date of publication.

Annexes to the Decree should include:

- A plan of the entire project area;
- A detailed plan of the properties to be expropriated;
- A list giving each property registration number, its location, the names of all owners and right holders as recoded in the Real Estate Registry; and,

• A detailed list of the immovable content of the properties and detailed plans of buildings constructed prior to the publication of the decree.

The complete set of documents is made available for public access at relevant government offices and posted at the municipal offices in which the properties to be acquired are located.

The Expropriation Decree may cover any portion of land or building. It is up to the owner to request that the full property be expropriated, on the grounds the un-expropriated remainder would have lost its value, either because it has become unusable or because the remainder is too small to qualify for a building permit.

# **7.3 Expropriation Commission**

The amount of compensation to which an affected owner, tenant or other rights holder is entitled is determined by the Expropriation Commission established under the Expropriation Decree. Due to cadastral distribution, there will be two Commissions: one covering the Chouf Caza and another covering Jezzine Caza. The awards made by the EC are based on prevailing local property market rates.

The composition of the EC comprises:

- The chairperson, who is a judge or magistrate of at least the 10th degree;
- A qualified engineer;
- An independent observer with non-executive status;
- A property valuation professional;
- A clerk/secretary; and,
- A messenger<sup>21</sup>.

The prime responsibilities of the EC are:

- To undertake plot inspections and meet with plot owners and tenants;
- To determine all compensation for different assets and any economic prejudice arising from expropriation;
- To determine when adequate prior notice and public disclosure has been made;
- To decide on requests by owners for total expropriation and full compensation;
- To determine the value of small portions of land that cannot be used for building; and

<sup>&</sup>lt;sup>21</sup> The Messenger within the Expropriation Commission has the role of communicating the EC decisions in written to all parties concerned with the expropriation matters, The date of his communication is considered legally binding to all parties.

• To resolve disputes over the apportionment of compensation between shareholders.

During the deliberations of the EC, ED will be legally represented while individual owners, tenants and other rights' holders may represent themselves or be represented. The Expropriating Department within CDR's legal Affairs Division has adequate experience of land expropriation to manage and implement the process for Bisri dam.

# 7.4 Appeals Committee

All parties have the right to appeal within 30 days from notification. While the ED or PAPs may appeal an EC decision, the process of expropriation cannot be halted unless the fundamental validity of public interest is challenged. A decision of the EC may be appealed to the Appeals Committee by either the ED or by the individual rights holder, but not by public bodies, NGOs or municipalities. The Appeals Committee comprises:

- The chairperson, who is a judge or magistrate of at least the 6th degree;
- A qualified engineer; and
- A recognized expert in land Law and property valuation.

The Appeals Committee will also include an alternative for each nominated member together with a clerk and a messenger.

The decisions of the Appeals Committee are final and binding on both parties. The fee for appeal fee is L.L. 185,000 including stamp duty and insurance. The Expropriation Law also provides for a charge on the Appellant of 0.3% of the additional compensation sought, although in practice this has not been levied for some years.

The appellant must be legally represented at appeals hearings and the Committee must reach a decision within three months of the date the appeal is lodged.

## 7.5 Compensation Payment

On completion of all deliberations, CDR will transfer 100% of the agreed compensatory sum to an escrow account in a Bank from which those entitled to retrieve payment can do so. The compensation payments will include allowances for workers without title. Compensations shall be paid directly to PAPs, without a legal right, for cases that involve no disputes and where the Landowner is present. Otherwise the compensation amount will be deposited into an escrow account to be cashed by the *Right Holder*, then the Latter will have to pay the compensation to the untitled PAP who will sign confirming that his/her compensation had been received.

Once CDR has verified through certificate that the required compensation has been deposited, it proceeds to take possession of the property in question through formal notice served on the occupant. This notice requires that the occupant leave the place after a period not more than 15 days if the property has no building on it, or not more than 30 days if it contains a building. The decisions of the EC may be appealed to the Appeals Committee by either the CDR or an individual right holder within 30 days of notification of the EC valuation.

If the CDR appeals, 90% of the compensation is paid<sup>22</sup>. The 10% balance will be paid upon the Appeal Committee decision, while the land-take over decision is executed.

Where the PAP is appealing, 100% of the previously determined compensation is paid to the PAP and the land-take over decision is implemented. Where no appeal happens at all, 100% of compensation is paid and land take-over is executed. In case of lands containing buildings the 75% of the compensation is paid and the 25% balance will be paid upon the structure evacuation, under the time frames as mentioned above. The Expropriation Procedure for Lebanon is illustrated in Figure 7–1.

<sup>&</sup>lt;sup>22</sup> OP 4.12 requires that compensation reflects the full replacement cost which is determined based on the market value of affected assets plus the transaction costs. When CDR appeals, this means that CDR believes that compensation value determined by Expropriation Commission is higher than the replacement value. The Appeals Committee will need to do re-evaluation. In any case, the people affected will receive compensation at full replacement cost.

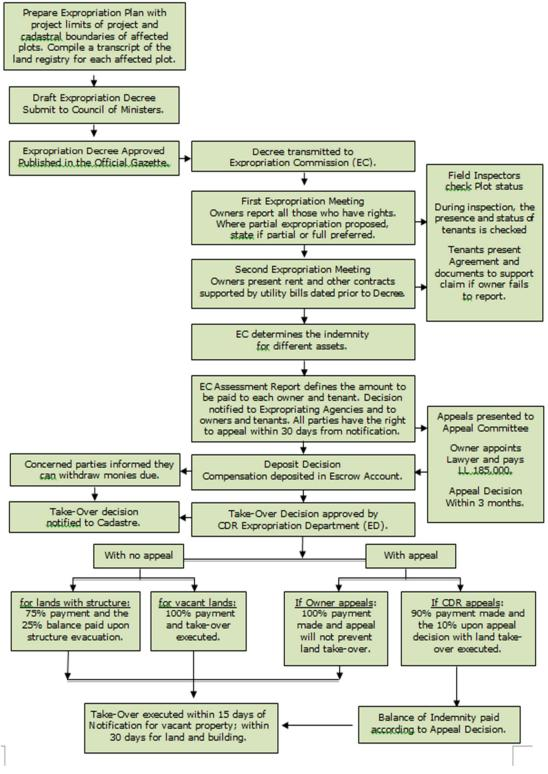


Figure 7–1: The Lebanese Expropriation Procedure

# **7.6** Directorate of Land Registration and Cadastre

The Directorate of Land Registration and Cadastre (DLRC), which is one of the Departments of the Ministry of Finance (MoF), manages the real estate properties, keeps updated and secured records of title deeds, registers and land maps, and administers the public properties of the government including its investment, lease or rehabilitation. The DLRC is also responsible for the supervision, monitoring and evaluation of expropriation and resettlement activities which will be undertaken in close cooperation with the CDR.

DLRC is well staffed and has long experience in cooperation with CDR to handle the expropriation and compensation issue involved in construction projects executed by CDR.

# 7.7 **Project Information Centre (Community Liaison Office)**

In accordance with the GBWSAP Consultation and Communications Programme<sup>23</sup>, the project proponent will establish a Project Information Centre (PIC) of PIU to provide community liaison and assist in:

- Day-to-day implementation of the RAP, including negotiation with PAPs;
- Dispensing contact details of real estate agents, Lawyers, NGOs, CBOs, and other relevant service providers;
- Facilitating, the submission of grievances and entitlement documentation;
- Acting as a repository of copies for all expropriation documents and disclosed reports;
- Advising PAPs by providing a range of required forms and documents, support and assistance to ensure RAP processes are as equitable as possible; and,
- Coordinating with municipalities and other government departments on matters pertaining to the RAP.

In order to allow for easy access to information concerning land acquisition and resettlement, the PIC will be upheld throughout the RAP process and will be located in Beirut. The centre will be equipped and staffed during regular office hours, capable of dealing with a wide range of concerns to PAPs and members of PAP communities relating to the Project, and/or be capable of identifying the relevant person to whom concerns should be addressed.

The PIC will therefore have direct contact with PAPs, individually or at group meetings. A female-officer will be assigned to deal specifically with women PAPs and another male-officer with groups and male PAPs. It will be important, though perhaps unlikely in the first few days, for these officers to be seen to perform at neutral agents between PAPs and those with a formal role in the expropriation process.

While it is more usual for a PIC to be located within the project area, the vast proportion of landowners are not resident within the BisriValley, but live, work or otherwise regularly visit Beirut. The capital is therefore the most convenient location for the present project. Even though the PIC will remain open for the duration of the expropriation and resettlement process, the needs of resident PAPs, those most directly affected and most

<sup>&</sup>lt;sup>23</sup> GBWSAP Consultation and Communications Programme, Dar Al-Handasah,

Doc. No. L12002-0100D-RPT-ENV-01 Rev 0, February 2012.

often lacking the resources to journey to Beirut, must be adequately addressed. It is therefore proposed that routine 'clinics', perhaps weekly or even more frequently at the beginning of the process, be held in some of the villages adjacent to the project area from which PAPs not predominantly land-owners, can obtain information and register their interests and problems.

# 7.8 NGOS and CBOS

Given there is limited vehicular access, no public transport, and a lack of public infrastructure throughout the project area, and the temporal presence of many of its residents, special needs of vulnerable groups such as the aged, the handicapped and infirm are minor. Notwithstanding this, the majority of those residing within the area directly affected by the project are among the poorest within the region, with little call upon land and/or assets. A total of five tenancies have recourse to the provisions of a pre-1991 Agreement but most only have recourse to the post-1991 Act. Many of the farm labourers are non-Lebanese and enjoy neither title to land not assets. Subject to the outcome of the on-going Social Survey, for Lebanese and Non-Lebanese PAPs displaced and unable to find re-employment locally, access to services such as health and education will become prime issues with which they require charitable assistance.

That many of the Bisri PAPs may only have, at best, inadequate access to these services at present is no reason not to improve future access. As stated previously, a fundamental tenet of World Bank and other international funding agencies policy is that resettlement and compensation must be viewed as opportunities to develop and improve living standards, and stimulate economic activity.

Lebanon is fortunate in having a number of national and regional NGOs that may be willing to assist PAPs with rehabilitation, vocational retraining, health, and youth development. These include but are in no way limited to Arc En Ciel, Dar Al-Amal, Caritas, Catholic Relief Services, the Druze Foundation, and members of the Lebanese NGO Forum. Local NGOs and CBOs within the Bisri area that may be asked to support disadvantaged families and individuals are listed in Table below. Their capacities will be useful throughout all stages of the RAP implementation. Their scope of work can be summarized below<sup>24</sup>:

- The RAP and relevant documents will be made available at their local centre.
- NGO/CBOs cannot appeal to the Appeals committee.
- Relevant NGO/CBOs will be asked to contribute to the monitoring and evaluation of PAPs after resettlement and compensation has taken place.
- NGO/CBOs will help PAPs relocate, move households or find re-employment.
- Given that compensation to PAPs will be made in Cash, there is a risk of spending this compensation not on land or building structures, but on other purposes. This is risky specifically for poorer PAPs who may lack financial management skills. At this point, NGO/CBOs can screen all the PAPs and flag the ones considered at risk, and offer them counselling services or *pro bono* legal advice.

<sup>&</sup>lt;sup>24</sup> CDR will sign a MOU with NGOs which will be involved in the RAP implementation prior to the actual expropriation start.

#### Table 7–1: NGOs and CBOs in the Bisri Area

Municipality	NGOs and CBOs
	Aamatour Women's Association
Aamatour	Aamatour Club
	Cultural Gathering Association
P. I.	• Tasleef
Bater	Cultural and Social Club
Bsaba	Youth Association of Bsaba
Ghbatiyeh	Ghbatiyeh Charitable Society
Progressive Women's Association	
Mazraat El Chouf	Association of Social Solidarity

## 7.9 Summary of Agency Roles and Responsibilities

A summary of agency roles and responsibilities for RAP execution is given in Table below.

Stage	Agency	Responsibility
Final Design/ Design Review	CDR	<ul> <li>Approve final design;</li> <li>Define land to be acquired;</li> <li>Prepare Resettlement Plan;</li> <li>Budget for rescue archaeology and building relocation.</li> </ul>
	PIC	Undertake Community liaison and support to PAPs.
Negotiation	ED	<ul> <li>Initiate the Expropriation Decree;</li> <li>Ensure expropriation tasks accord with the Lebanese Law;</li> <li>Liaise with project engineers drafting the Decree and the consultant preparing the expropriation files;</li> <li>Verify expropriation files.</li> </ul>
	СоМ	Approve the Expropriation Decree.
	EC	Determine all compensations;
	Municipal Councils	Assist PAPs with grievance redress.
	CDR	<ul> <li>Deposit determined indemnity values in escrow accounts;</li> <li>Takes possession of the property.</li> </ul>
Implementation	ED	Inform beneficiaries of deposition.
	CDR or PAP	• If required, appeal EC decision to Appeals committee.
	DLRC	
	ED	Implementation of RAP, Monitoring and Evaluation activities
	CDR/SC	
	Appeals Committee	Ultimate determination of disputes.

#### Table 7–2: Role and Responsibilities for RAP Implementation

# 8 IMPLEMENTATION PROGRAMME

## 8.1 **Programme Stages**

This section outlines the implementation programme for each of the seven stages of Expropriation Procedure according to the Lebanese Law along with Consultant's suggestions to improve the local practices:

- Notification;
- Valuation;
- Negotiation;
- Appeal;
- Grievance Redress Mechanism
- Completion; and,
- Implementation and Monitoring.

All of these stages need not be carried out in all cases. For example, if agreements are reached during negotiation, no appeal will be necessary. Similarly, there will be variations in the approach adopted during the last two stages, depending on land use classification. The following description of the programme structure is relatively detailed, to the extent that the intent and commitment of the project proponent to ensure the RAP is implemented as effectively as possible, is clearly expressed.

## 8.2 Notification and Disclosure

Notification and disclosure of the land and asset expropriation for the project has already commenced and will be implemented as follows:

- DGUP and CDR publicised the placing of affected plots 'under study' in the National Press;
- Plans showing the extent of proposed expropriation were posted in Aamatour, Mazraat El Chouf, Mazraat El Dahr and Bisri village halls;
- CDR, through the ESIA/RAP Consultant, held several Public Consultation Sessions in several affected villages to explain the project and outline, the proposals for expropriation, the mechanism for the assessment of compensation, and to elicit comments and concerns. Details of these sessions are given in appendices to both the present RAP and the ESIA;
- The Executive Summary of the present RAP was translated into Arabic and publicly disclosed to concerned municipalities and Mukhtars (Mayors)for review and comments;
- Then, the final round of Public Consultation Sessions was held, to explain to the public full details about the expropriation procedures and the compensation entitlements.
- CDR has submitted the present RAP to the Bank for review and clearance.

- Upon approval by the Bank, the RAP fully translated into Arabic, will be disclosed in the country, to relevant Ministries, other Government Institutions and concerned municipalities and Mukhtars (Mayors), the CDR website in addition to the World Bank's Infoshop website.
- Moreover; hard copies will be made available for public consultation at the Project Information Office, and elsewhere as deemed necessary.
- Formal notification of land plots to be expropriated and the owners affected will be published in the Official Gazette upon approval of the Expropriation Decree by CoM.

## 8.3 Land and Asset Valuation

The compensation rates of land and other assets were determined by the Expropriation Department of CDR based on indicative market prices. The actual compensation value payable will be re-assessed by the Expropriation Commission based on the market price at the time of actual land expropriation execution.

Following placement of initial public notification of acquisition in the Official Gazette, all PAPs will be given the opportunity to visit the Project Information Centre (PIC), where they will be informed of the valuation of their property and will be offered the opportunity to appeal the decision of the EC within 30 days of it being announced. PAPs can only appeal the valuation set for their land and assets; they cannot appeal the act of expropriation.

In determining the replacement cost of lost assets for which compensation should be paid the Expropriation Commission will make reference to the following:

- Plans of individual buildings, related structures and support services;
- Average replacement costs of different types of buildings and structures based on the quantity and type of materials used for construction;
- Prices of these items collected in different local markets;
- Costs for transportation and delivery of these items to acquire/replace land; and,
- Estimates of construction of new buildings, including labour.

The disclosed expropriation documents include information on the calculation of compensation for all types of affected assets, including the floor areas of expropriated residential accommodation and business premises. All compensations will be calculated and paid in Lebanese Pounds.

World Bank OP 4.12 requires resettlement procedures to provide prompt and effective compensation at full replacement cost for lost assets, with replacement cost defined as the amount sufficient to replace lost assets and cover transaction costs. The valuation process will therefore include:

- Measures to ensure PAPs are:
  - Informed about their options and rights;

- Consulted on, provided with choices from technically and economically feasible resettlement alternatives; and,
- Provided with prompt and effective compensation at full replacement cost<sup>25</sup> for lost assets directly attributable to the project; and,
- If the impacts include physical relocation, the project will ensure PAPs are:
  - Provided with assistance, such as moving allowances during relocation;
  - Provided with residential housing, or agricultural sites which are at least equivalent to the advantages of the old site;
  - Offered support after displacement, for a transition period, based on a reasonable estimate of the time needed to restore their livelihood and standards of living; and
  - Provided with land preparation, credit facilities, training, or job opportunities.

## 8.4 Appeal

After the Expropriation Commission has determined what it considers to be appropriate compensation, any PAP who still feels aggrieved with the award has recourse to the Appeals Committee. This is also open to CDR to appeal a high compensation award just as it is to a PAP to contend a low award. Appeals can only be lodged by those individuals directly affected by the Expropriation Decree (not public bodies, NGOs or municipalities).

As stated previously, the Appeal must be lodged within 30 calendar days of the EC issuing its valuation and the Appeals Committee has 3 months to make its decision, which is binding on all parties and not subject to higher appeal, such as the Court.

A significant deterrent to PAPs to enter into Appeal, particularly those with limited landholding, assets and/or financial means, is the LL185, 000 (about US\$125) fee for Appeal Registration and the requirement to be legally represented<sup>26</sup>.

In order to more closely align Lebanese Law with World Bank requirements and provide all PAPs with access to grievance redress, these fees and legal costs will be reimbursed for 'poor' PAPs, which for the present project have been defined as those whose total land holding does not exceed 1,000 m<sup>2</sup>, or total asset base does not exceed LL10 million (about US\$6,700). Since reimbursement by CDR would not be legal under Lebanese Law, the only mechanism through which this could be achieved is for the project to provide financial assistance to NGOs, CBOs and local practitioners for the provision of *pro bono* legal services that would include payment of the appeal application fee.

<sup>&</sup>lt;sup>25</sup>Replacement cost is the method of valuation that helps determine the amount sufficient to replace lost assets and cover transaction costs. In applying this valuation, depreciation of structures and assets are not taken into account. Where domestic Law does not provide compensation at full replacement cost, it is supplemented by additional measures to meet the replacement cost standard. If the residual of the asset being taken is not economically viable, compensation and other resettlement assistance are provided as if the entire asset was taken. The cost of alternative residential housing, housing sites, business premises, and agricultural sites can be offset against compensation for the corresponding asset lost.

<sup>&</sup>lt;sup>26</sup>The Expropriation Law also provides for the Committee to take 0.3% (three per thousand) of any additional compensation, but the Consultant is advised this has not been applied for several years.

With this additional safeguard for poor PAPs appealing the Expropriations Commission's valuation of their land and assets, the Bank's requirement for a more equitable and fair treatment for poorer PAPs is met.

## 8.5 Grievance Redress

If the PAP is not satisfied with his award and according to the standard appeal procedures, a representation to Appeals Committee may be made, but both the cost of representation and the time to receive a decision may be a significant deterrent, particularly to poorer PAPs.

As said earlier and at the aim of overcoming additional costs and delays in solving compensation disputes, often experienced in adopting the standard appeal procedures as explained above, a Grievance Redress Mechanism could be initiated once PAPs have been notified about his compensation value and before any Appeal recourse.

**If the PAP is satisfied** and there is no intent to submit a Grievance Redress complaint, the PAP will be required to visit the PIC and will be requested to sign a document agreeing to the compensation offer. Once a final agreement is signed, it will be forwarded for approval and subject to the completion process.

**If the PAP is not satisfied** and instead of engaging into the lengthy and costly Appeal Procedure, the Consultant here-in is proposing a *Grievance Redress Mechanism*(*GRM*). The Latter could be triggered by PAP, by registering his complaint, at the Local Authority that could be either the relevant municipality or Ka'emMakam (District).

The handling of complaints and grievances is an issue on which current Lebanese practice needs to be strengthened to satisfy OP 4.12 requirements. It is therefore incumbent upon CDR to institute an acceptable grievance redress mechanism.

For a special grievance procedure for Bisri to be adopted it must be:

- Readily accessible to all PAPs without discrimination of any type;
- Free from deterrents such as complexity of process and excessive cost;
- Easily incorporated within executive procedure without special legislation;
- Implemented without undue delay; and,
- Administered locally without creating another tier of bureaucracy.

In order to provide grievance redress in accordance with OP 4.12, the Bisri Project will adopt a procedure previously approved for CDR projects elsewhere in Lebanon<sup>27</sup>.

Aggrieved PAPs will present their claim to the Local Authorities, i.e relevant municipality or Ka'emMakam (District), which will then consult with CDR and the Independent Expropriation Monitor to establish if the claim is valid within 14 days from the date of claim. If it is, the PAP will be informed that he/she will be assisted and the local authority will negotiate with CDR an acceptable agreement to all parties. If no agreement is

<sup>&</sup>lt;sup>27</sup> Primarily the Cultural Heritage in Urban Development (CHUD) project.

reached, the PAP still has recourse, without prejudice, to the standards Appeals procedure instituted by Law.

Channelling complaints through Local Authorities addresses the problem of distance, cost and the need for legal representation PAPs otherwise face. The municipality, the Independent Monitor and CDR will maintain records of grievances and complaints, including minutes of discussions, recommendations and resolutions made. These records will be tabulated under the following column headings:

- Claim No;
   Previous Claimant Situation;
- Name of Applicant;
   Decision taken;
- Claim Registration No; Recommendations presented;
- Subject of Claim
   Comments

The suggested procedure for handling grievances will be as follows:

- The PAP will file his grievance to the Local Authorities in writing, signed and dated with the date of application. Where the PAP is unable to write, he/she should obtain assistance from the municipality or the Project Information Office and sign the letter with a thumbprint;
- The municipality will respond within fourteen days, during which any meetings and discussions with the PAP will be held. If the grievance relates to the valuation of assets, experts may be requested to provide a revaluation, and this may take longer than the fourteen days. In any case, the PAP will be informed his complaint is being considered;
- The Local Authority, on behalf of the PAP, negotiating with CDR and the Expropriation Commission, will then attempt to resolve the problem through dialogue within the same fourteen-day period.

## 8.6 Completion and Taking Over

For the Bisri project to be financed by the World Bank or an associated funding agency, the Lebanese Government via CDR has to oversight approval for expropriation from the Bank.

CDR will apply for oversight approval by submitting Site Expropriation sheets with complete information on the expropriation and awards for each lot and the Expropriation Monitoring Sheet, which has the status of an accountable document whose accuracy and completeness is certified by CDR to ensure that owners have received sufficient compensation for lost asset value, and that any illegal occupancy has been adequately handled so as to enhance, or at least not diminish, existing livelihoods in accordance with OP.4.12.

On completion of negotiations, each eligible PAP will sign a Compensation Statement together with the authorized CDR Representative. The Statement will record the precise loss of property (type, physical dimensions, and replacement value) or livelihood, state the compensation due for this loss to each property holder or household, and note

eligibility for any other compensatory programmes. The Compensation Statement will clarify mutual commitments as follows:

- For CDR; the commitment to pay the agreed compensation, including any non-cash; and,
- For PAPs; the commitment to vacate the land by the date entered on the Statement.

The format of payment statements will be easily understandable to PAPs. Compensation will be paid in full prior to the PAP vacating the land. Actual vacation will be monitored by CDR in cooperation with local authorities.

## 8.7 Addressing the Needs of Vulnerable Groups

Particular attention will be paid to the needs of vulnerable groups that may require assistance at any stage of the expropriation process, including negotiation, compensation payment and physically moving to new accommodation. Such groups may comprise persons living below the poverty line, the women and children, Lebanese and foreign farm workers and Property Tenants without Legal Rights.

Assistance measures, additional to compensation payments, will be determined case-bycase as the nature of their vulnerability is known. These measures are such as:

- Assistance with the compensation payment procedure (e.g., going to the bank with the person who feels threatened to cash the compensation cheque);
- Assistance during the post-payment period to securely deposit the compensation money and reduce the risk of misuse and/or robbery;
- Assistance during moving; providing a vehicle, a driver and physical assistance in relocating;
- Assistance during building; providing materials, labour, or building houses; and,
- Assistance with health care during moving and transition periods.

The treatment of vulnerable persons will be a major expropriation monitoring and evaluating indicator. Where appropriate, relevant NGOs/CBOs will contribute to the monitoring and evaluation of PAPS after resettlement and compensation has taken place.

From the earliest information on the composition of the PAP community it is clear there will be a number of women entitled to compensation in their own right as landowners, employees, or land users. Title to plots is often shared between several family members, and it is possible that women may be put under duress to sign their share over to male relatives to keep the value of the inheritance intact.

A specialist in women's issues will be included within the PIC staff, to ensure women PAPs are aware of their rights and entitlements, including being fully appraised of the assistance available to ensure their rights are exercised.

## 8.8 **RAP Implementation Monitoring and Evaluation**

Monitoring and Evaluation (M&E) of RAP implementation will be the key components by which the expropriation of land and assets for the construction of Bisri Dam, its

impounded reservoir and associated structures will be assessed as having complied with both Lebanese Law and the requirements of World Bank OP 4.12.

The primary M&E objectives will be as follows:

- To monitor compliance with RAP objectives and procedures;
- To identify specific situations or issues requiring remedial action, including the treatment of vulnerable groups;
- To evaluate medium and long-term impacts of land expropriation and resettlement on affected households, their asset base, livelihoods and living standards;
- To use the lessons learnt to inform legislative and institutional reform, environmental enhancement improvement and opportunities for economic development.

Monitoring and Evaluation will be undertaken by the Supervision Consultant working in close cooperation with the CDR Expropriation Department (ED) and the Directorate of Land Registration and Cadastre (DLRC) at the Ministry of Finance.

## 8.8.1 Implementation Monitoring

The monitoring element of the M&E programme will comprise:

Internal monitoring by CDR ED and DLRC

- Monthly checks on the progression of each of the 966 plots to be acquired from initial application and Expropriation Commission deliberation through grievance redress and Appeal to final payment and Taking-Over;
- Monitoring of RAP implementation against pre-determined performance goals,
- Separately monitoring the actual costs of land expropriation and resettlement.

Independent Monitoring by the External Monitoring Agency

- Verify the results of internal monitoring and confirm compensation payments have been settled prior to Taking-Over;
- Survey of a selected group of land owners from across all cadastral regions at three-month intervals, at the rate of 20 each month, to assess reaction to expropriation processes and procedures, rates of compensation, and ensure the adequacy of advice and support, the survey to continue until individuals report the amicable resolution of all outstanding issues;
- Survey of all non-land-owning PAPs and PAP families, covering tenants, farm labourers and share-croppers, some of which will be refugees and other vulnerable groups, to assess reaction to expropriation processes and procedures, rates of compensation, and ensure the adequacy of special advice and support to help find suitable housing and restore their livelihoods, to be undertaken at monthly intervals until they report all outstanding issues to have been amicably resolved;
- Survey of all non-land owning PAPs and PAP families that remain within the casas of Chouf and Jezzine to determine the extent to which their living standards and livelihoods have been re-established or improved, the survey to continue throughout the period of construction.

- inspections of land occupied by the construction contractor to check only plots for which expropriation is complete and all compensation has been paid are taken over;
- Review of complaints submitted to the Project Information Office (PIC); initiate a timely response from CDR ED in respect of those for late or delayed payments;
- Bring any problems identified or concerns expressed by PAPs to the attention of CDR and DLRC via *Monthly Expropriation Monitoring Reports*.

RAP implementation will also be monitored and supervised by the E&S Panel of Experts (POE)

- Review of monitoring reports and associated documents, including financial statements, site inspections and meetings with concerned authorities at fourmonth intervals or each time the POE assembles in Lebanon, whichever the more frequent;
- Preparation of an External Monitoring Report every six months summarising the findings and making any pertinent recommendations.

In the execution of the independent monitoring the Supervision Consultant will be expected to utilise the resources of local NGOs, CBOs and social-minded individuals from the affected villages to collect survey data and maintain contact with PAPs.

The general arrangement illustrating the interactions between organisations during expropriation process, the passage of information and monitoring reporting in respect of independent monitoring by the Supervision Consultant is shown in Figure 8-1.

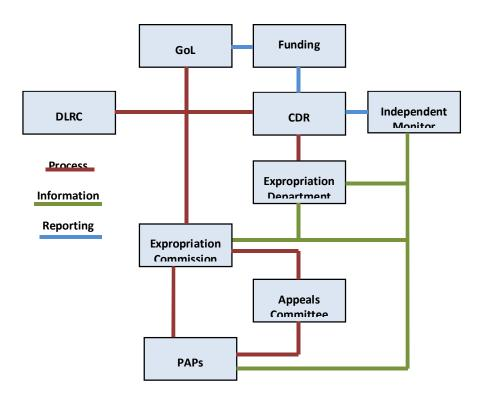


Figure 8–1: RAP Independent Monitoring Reporting Structure

## 8.8.2 Implementation Evaluation

The evaluation element of the M&E programme will include:

- Overall evaluation of compliance with the disclosed RAP;
- Evaluation of compliance with Lebanese Law and procedures, and with World Bank safeguard policies;
- Evaluation of expropriation and resettlement procedures as implemented;
- Evaluation of the impacts of resettlement standard of living and livelihood reestablishment and improvement; and,
- Identification of additional measures to enhance positive impacts and mitigate residual negative impacts.

The key evaluation indicators would include but not limited to the following:

- a) Compensation: has all compensation been paid in the correct amounts to the correct persons?
- b) Assistance: have all agreed forms of assistance been provided in full to all eligible persons?
- c) Livelihoods: have the livelihoods or incomes of all significantly affected persons been improved, or at least restored, in comparison to predisplacement levels?
- d) Relocation and living conditions: Have the households that were forced to relocate obtained satisfactory alternative housing, with generally comparable living conditions?
- e) Access: has access to water and other natural resources, and access to infrastructure and services, been maintained or restored for all affected communities?
- f) Grievances: what are the overall patterns and number of grievances received and have they all been resolved?

Evaluation will be undertaken by the Supervising Consultant and be subject to detailed review of the E&S POE, who will relate their results at high level meetings with concerned authorities by World Bank missions. At a time approximately half-way through the period of dam construction, as determined from the contractor's approved schedule a *Mid-Term Review* shall be undertaken. The scope of this will be determined from an assessment of progress one month before it is carried out, but the overall goal will be to evaluate whether or not expropriation and resettlement are proceeding as planned, and to address any outstanding problems and remedy delays apparent at the time.

Not less than 6 months before the reservoir is expected to commence filling, or earlier if all expropriation and resettlement issues have been finalised, the Supervision Consultant and the E&S POE shall produce a *Full-Time Review*, a detailed report reviewing all the available data and confirming that all eligible PAPs have received their entitlement, that agreed support was provided, that for those PAPs still reside within the area, the degree

to which previous housing conditions and livelihoods have been restored, and that there are no outstanding grievances.

#### 8.8.3 Implementation Monitoring and Evaluation Reporting

RAP implementation report will be undertaken at several levels as shown in Table 8–1. All reports will be submitted to CDR who will circulate them to the World Bank, IDB, Saudi Fund, MOE, DGUP, DGA, MOF, E&S POE, and others concerned as appropriate. The primary reviewing organisation will be the World Bank.

 Table 8–1: RAP Implementation Monitoring and Evaluation Reporting

Report	Responsibility	Submission
Internal Monitoring Monthly Progress Report	CDR-ED and DLRC	The first day of the next calendar month one month after the Date of Loan Effectiveness, and monthly thereafter.
External Monitoring Report	External Monitoring agency	Every six month
RAP implementation Mid-Term Evaluation Review	CDR-ED, DLRC, External Monitoring Agency	At the halfway point in the current approved construction programme
RAP implementation Full-Term Evaluation Review	CDR-ED, DLRC, External Monitoring Agency	Six months or more prior to the current approved construction completion date.

The timing of the Mid-Term and Full-Term Review will vary with changes to construction programme.

The prime reporting media, the *Monthly Expropriation Monitoring Reports* issued by the Supervision Consultant will be structured as appropriate to include all the issues that need to be discussed. As general guidance, the following is proposed.

- Executive Summary and Primary Recommendations
- Chapter 1: Expropriation of Land and Non-Residential Assets;
- Chapter 2: Disbursement of Compensation and Take-Over;
- Chapter 3: Expropriation of Residential Structures;
- Chapter 4: Disbursement of Compensation and Take-Over;
- Chapter 5: Vulnerable Groups and Requests for Special Assistance;
- Chapter 6: Project Information Centre liaison Activities;
- Chapter 7: The Management of Potential Risks;
- Chapter 8: Conclusions and Recommendations.

# 8.9 **Project Implementation Schedule**

Table below predicts the time the Resettlement Action Plan needs to be implemented in its entirety starting from the preparation of the expropriation files to the Expropriation, Compensation, lands Take over and Monitoring of activities, showing who would be involved for what activity.

Activities	Responsible institutions	Actual or predicted time	
Landholding and Asset Census	Dam Designer	January 2014	
Social Surveys	ESIA/RAP Consultant	February-April 2014	
Public Consultations	ESIA/RAP Consultant	April 2014	
Disclosure of RAP	ESIA/RAP Consultant	May 31, 2014	
Publication of Expropriation Decree	СоМ	After CoM has confirmed financing is secured. (Predicted January 2015)	
Publication of EC's Assessment Report	EC	After completion of EC valuation procedures (Predicted April-May 2016)	
Assessment open for Appeal	ED, PAPs and AC	30 days from publication of EC's Assessment. Decision with 3 months.	
Land Evacuation	CDR supported by the relevant authorities	Total time frame predicted for land take to be 22-24 months from publication of Expropriation Decree. (Completion predicted February-May 2018).	
Resettlement	CDR supported by the relevant authorities	15 days after payment for vacant land, 30 days after payment for land with buildings.	
Initiation of construction	CDR and Contractor	May 2016	
Internal RAP monitoring	CDR, ED and DLRC	One month after the Date of Loan and bi- annually thereafter until land take and resettlement completed.	
External RAP monitoring	External Monitoring agency	Six months after the Date of Loan and every six months thereafter until land take and resettlement completed.	

## Table 8–2: Project Implementation Schedule

# 9 PUBLIC CONSULTATION AND INFORMATION DISCLOSURE

## 9.1 Public Consultations Process

Extensive public consultations were carried out with various stakeholders at various locations. The purpose of public participation and consultation for this RAP study was to create awareness on the project and involve those persons in the study who are likely to be affected positively or negatively, and involve also other stakeholders by giving them opportunities to express their views and concerns about expected and perceived impacts and about the most suitable ways for mitigating negative effects and enhancing positive project effects.

Consultations were held at 3 stages: One in spring 2012, the second in winter 2013 and the third in April 2014 (see details in Appendix A). All these meetings were advertised in the national press and via flyers to concerned municipalities. The ESIA/RAP Consultant established a dedicated mobile phone line and email address via which information on the meetings and the project could be obtained.

At the February 2013 Public Consultation meetings issues related to the Lands acquisition and the procedures for land and asset expropriation were discussed with PAPs who attended those meetings. The floor was then opened to attendees to air their comments and concerns.

The sessions were held in different venues, for instutional stakeholders, local PAPs in the villages in the vicinity of the proposed Bisri dam, and Greater Beirut residents. The village sessions were scheduled at weekends and early evenings week-day for Beirut Water Consumers to allow the maximum number of concerned people to attend.

The locations, number of people that participated and the consultation methods are summarized in Table 9-1.

	Date / Time	Location	Number of Persons	Methods
suo	Saturday 26 April 2014, 3 pm	Mazra'ated-Dahr Municipality	10	
hal tatio	Saturday 26 April 2014, 10 am	Bisri Church Hall	43	
Final Consultation	Friday 25 April 2014, 3 pm	Mazra'atEchouf Municipality	28	Each session commenced with the introduction by the
ē	Friday 25 April 2014, 10am	Aamatour Municipality	15	Project Proponent in which the scope, objectives and an update about of GBWSAP advancement were
sbu	Saturday 9 February 2013, 2:30pm	Mazra'atEchouf Municipality	35	shared with the audience. The Consultant (Dar Al- Handasah), then gave a power point presentation,
IA/RAP Findings Dissemination	Saturday 9 February 2013, 10am	Aamatour Municipality	28	covering in addition to the ESIA final findings, all matters that are related to the Expropriation of lands
P Fil	Wednesday 6 February 2013, 5pm	Hadat Municipality	10	and assets, Expropriation Procedure, Compensation
/RAP ssemi	Saturday 2 February 2013, 3.30pm	Mazra'ated-Dahr Municipality	15	Entitlements Appeal and Grievance Procedures and finally the indicative compensation rates for various
ESIA/ Dis	Saturday 2 February 2013, 10am	Midane Municipality	36	lost assets.
ES	Wednesday 30 January 2013, 10am.	CDR, Central Beirut	13	The floor was then opened to attendees to air their
S	Saturday 5 May 2012, 10am	Beirut Municipality	43	comments and concerns. Attendees were encouraged also to note their questions and concerns on papers
sion	Tuesday 24 April 2012, 10am	Hadath Municipality	25	distributed to the audience to that purpose. A large
Sessions	Saturday 21 April 2012, 11am	Qartaba Municipality	28	visual stand showing the whole area to be expropriated with the number of plots that are
	Thursday 12 April 2012, 10am	Dmit Municipality	46	affected was displayed. The proceedings of all sessions were in Arabic.
Scoping	Tuesday 10 April 2012, 10am	Mazraat El Dahr Municipality	23	
•,	Tuesday 3 April 2012, 10am.	CDR, Central Beirut	16	

## Table 9–1: Summary of Consultation Sessions

The consultations intended to create a sense of commitment towards implementing the RAP for the project. With due consideration of gender, consultations were carried out through various methods including individual interviews, consultation meetings, and informal and formal group discussions. The process of consultation was conducted as follows:

- 1. Meetings and consultations were held with people in the project area. The meetings and consultations were designed in line with local land use conditions. Specific efforts were made to identify and include women in consultation sessions. Representatives from the news media and NGOs and CSOs also attended these sessions. The groups identified during the survey and consultation process included:
  - People affected by land acquisition
  - People to be physically displaced
  - Residents in the project area and surrounding communities
  - Tenants and labours
  - Refugees
  - Government officials
  - Community leaders
  - Representatives of NGOs, CSOs, and media

At the start of the meetings and interviews an introduction to the project was conveyed to the subject. The introduction covered the following:

- Background and rationale of the project
- Expected works to be executed, including duration
- Expected areas to be affected by the project and land acquisition
- Procedures of land acquisition and compensation standards
- WB procedures and requirements, highlighting safeguards
- Rights of people adversely affected by the Project
- Objective of the interview, namely to discuss the needs and concerns of the affected people and comply with WB guidelines in planning and project execution.
- Discussion of Mitigation measures and of Compensation that may be given to affected people.

# 9.2 Issues raised and responses provided of third round consultation

- As mentioned above, the third round of public consultations was held in the four main villages within the project site catchment, to which were invited PAPs from the other concerned villages too. The importance of these sessions, with respect to the Resettlement Plan, is that they come immediately after the finalization of the lands expropriation files, where the expropriation limits and extent are well defined. As such the ESIA/RAP Consultant was in a position to share and discuss with PAPs the final Plan for Resettlement that is based on final project figures.
- To ensure a more involving participation of the public invited to these session, the Arabic Executive Summary of the RAP was distributed, ahead of time of these consultations, to the concerned Municipalities and Mukhtars of all concerned villages, for public disclosure. That helped the attendees to these meetings to be better aware and informed about matters related to the Resettlement Action Plan.
- During these sessions the Consultant has presented and explained to the audience all the matters that are related to the RAP such as: extent of lands acquisition and their impact over people, their settlement and livelihood, the eligibility for compensations, the expropriation procedures that will apply and finally the preliminary compensation standards rates for the lost assets.
- Just after the Consultant presentation the floor was opened to the audience comments, questions and to share all their concerns about the project
- The issues raised and the responses given are summarized in the attached Tables into Appendix A of this report.

## 9.3 Consultation arrangements during implementation

The project proponent will continue consultations throughout the period of land expropriation and beyond; from a Project Information Centre (PIC)<sup>28</sup> where PAPs and other concerned persons will be able to consult project documents, find contact details of real estate agents, Lawyers and other service providers, and lodge comments, queries and complaints. The PIC will continue to operate throughout the period of construction and until the reservoir is at least 80% filled. The location of the PIC should be in a village adjacent to the project and in close proximity to the optimum number of PAPs. The

<sup>&</sup>lt;sup>28</sup>PIC is part of the PIU.

project implementation process provides three primary means for PIU to interact with PAPs:

- A field-based external monitoring process will occur twice in each year of implementation. The external monitoring process includes solicitation of information and views from affected persons (on a sample basis) and from local leaders regarding the effectiveness of the implementation of the Environmental and Social Management Plan. Affected persons may also bring implementation issues to the attention of project management through interaction with the external monitors;
- Affected persons may bring implementation issues or problems to management attention through the grievance management system; and
- The PIU will also take steps to directly consult with affected persons and ٠ communities during the project implementation process. Prior to the initiation of the land acquisition process, the PIU will conduct meetings within each affected village or settlement. This meeting is to inform residents again about the project and its proposed timetable for implementation, expected local impacts, compensation arrangements and rates, eligibility of affected persons for other forms of assistance, and the grievance redress mechanism, and to respond to concerns or preferences expressed by local residents. Within the first two years of project implementation, the PIU will meet again with affected persons in each affected village or settlement. In this meeting, the PIU will solicit views regarding the status of project implementation (especially with regard to resettlement-related activities), and will respond to issues or concerns raised by residents. For each meeting, the PIU will maintain a written summary of proceedings and issues raised, and the necessary follow-up actions that may have become necessary as a result.

## 9.4 Information disclosure and local access to information

The project PIU will take steps to ensure that affected persons and communities can obtain relevant information relating to the project in general and the land acquisition and resettlement arrangements in particular. As a first step, the safeguards documents and RAP will be available to the public, in English and Arabic. Additionally, summary contents of the RAP, including compensation rates for all categories of land and assets, eligibility criteria for all modes of assistance, and information regarding the project grievance procedures, will be posted in an accessible and prominent place in the project area. Where literacy is low, public reading of the RAP summary will be arranged. During implementation, external monitoring reports will be prepared. External reports are also disclosed to the public, with copies available to the public.

# **10 RESETTLEMENT COST AND BUDGET**

This section includes itemized cost estimation for all land acquisition and resettlement activities. The costs, under the present report, do cover not only those resulting from the expropriation activities in the areas upstream the dam, but also those incurred by same activities in the area below the dam for the purpose of constructing the dam water conveyor line down to Awali Hydro-Power Plant.

## **10.1 Basis of Costs**

The indicative rates listed under Section 6 of the present Report, are used here-after along with affected lands, structures and various assets, as quantified under Section 4,to estimate the preliminary cost of the whole Resettlement Operation.

## **10.2 Valuation of Lands Acquisition**

The cost of <u>land acquisition</u>, to be covered by GoL, was estimated at \$120million for around 570 ha of lands. Table below breaks down the total cost by type of existing land and use.

		Own	ership	Unit cost	Total cost
Land use and cover	Total m <sup>2</sup>	Public (m <sup>2</sup> )	Private (m²)	LBP/m <sup>2</sup>	LBP
Irrigated Agricultural Fields at minimum distance of 100m from river	1,480,000	51,874	1,428,126	40,000	57,125,040,000
Other open rocky and steep slopes lands	990,000	31,515	958,485	20,000	19,169,700,000
Natural bush vegetation flat	1,050,000	322,610	727,390	40,000	29,095,600,000
Accessible Natural Pine Woodlands	820,000	42,015	777,985	50,000	38,899,250,000
Natural bush vegetation sloped	1,310,000	82,089	1,227,911	30,000	36,837,330,000
Total	5,650,000	530,102	5,119,898	Total (LBP)	181,126,920,000

## Table 10–1: Estimated Lands Valuation

Total (USD) 120,751,312

## **10.3 Valuation of Structures**

Table 9-3 below presents the valuation of compensating the structural assets that are expected to be lost due to the project. It is worth noting that the below estimates exclude the costs that will be incurred by relocating Mar Moussa Church and rescuing of other archaeology ruins as these will not be part of the Resettlement activities.

Structural Asset	Nr	m²	LBP/m <sup>2</sup>	TOTAL LBP
Basic housing, concrete	36	1,899	100,000	189,900,000
Old house	2	345	50,000	17,250,000
Concrete shelter for Agricultural workers	11	1,105	50,000	55,250,000
New house	14	2,159	500,000	1,079,500,000
Basic housing, concrete	9	372	100,000	37,200,000
Old house renovated	3	371	100,000	37,100,000
Storage room concrete	18	1,101	50,000	55,050,000
Animal shed, concrete walls and floor	2	194	15,000	2,910,000
shelter wood, plastic	15	665	25,000	16,625,000
Old degrading house	24	1,822	50,000	91,100,000
Mar Moussa Church	1	95	-	-
TOTAL	135	10,128	TOTAL (LBP)	1,581,885,000
		тот	AL (USD)	1,054,590

#### Table 10–2: Estimated Structural Assets Valuation

## **10.4 Loss of Field Crops**

Table below estimates costs of compensation for the lost field crops as these were quantified based on the detailed expropriation file. Nevertheless, it is worth noting that, according to CDR, and under the Lebanese, Law Field Crops are not compensated for and as such the Consultant suggests as provision to be made that construction works not to be started until field crops season is completely over. Therefore; Field Crops below total cost will not be counted for in the total Resettlement Budget.

#### Table 10-3: Estimated Costs for Field Crops

Field Crops	m <sup>2</sup>	LBP/m <sup>2</sup>	TOTAL LBP
Strawberry under Poly-tunnels metal - plastics	40,000	20,000	800,000,000
Rose and other Flowers under Poly-tunnels metal - plastics	27,000	50,000	1,350,000,000
Open Field crops (Tomato, Lettuce , fava bean, cabbages and others)	200,000	20,000	4,000,000,000
Total	267,000	TOTAL (LBP)	6,150,000,000
	то	TAL (USD)	4,100,000

## **10.5 Valuation of Trees**

The total estimated cost for compensating the total number of trees to be cut nears the \$25 Million. Table below details the total cost broken down into trees type and species.

FOREST TREES	No. of	f Trees		Rate 7 Tree)	Total Am	tal Amount (LBP)	
	Young	Mature	Young	Mature	Young	Mature	
Pine	3413	6501	150,000	400,000	511,950,000	2,600,400,000	
Oak	3635	15081	150,000	400,000	545,250,000	6,032,400,000	
Poplar	169	3688	40,000	75,000	6,760,000	276,600,000	
Cypress	22	361	40,000	75,000	880,000	27,075,000	
Cactus	15	124	40,000	75,000	600,000	9,300,000	
Willow	145	4993	40,000	75,000	5,800,000	374,475,000	
TREE CROPS	Young	Mature	Young	Mature	Young	Mature	
Pistachio	5	0	150,000	300,000	750,000	-	
Almond	91	587	150,000	400,000	13,650,000	234,800,000	
Kiwi	42	188	150,000	400,000	6,300,000	75,200,000	
Loquat	124	211	150,000	400,000	18,600,000	84,400,000	
Peach	658	1829	150,000	400,000	98,700,000	731,600,000	
Pomegranate	4648	2655	300,000	400,000	1,394,400,000	1,062,000,000	
Olive	1235	6090	150,000	750,000	185,250,000	4,567,500,000	
Avocado	1175	1001	150,000	400,000	176,250,000	400,400,000	
Pear	89	533	150,000	400,000	13,350,000	213,200,000	
Orange	6167	12155	150,000	400,000	925,050,000	4,862,000,000	
Apple	851	751	150,000	400,000	127,650,000	300,400,000	
Fig	125	389	150,000	400,000	18,750,000	155,600,000	
Lemon	287	278	150,000	400,000	43,050,000	111,200,000	
Apricot	8	174	150,000	400,000	1,200,000	69,600,000	
Mango	85	85	200,000	750,000	17,000,000	63,750,000	
Chestnut	0	8	200,000	750,000	-	6,000,000	
Date Palm	6	49	200,000	400,000	1,200,000	19,600,000	
Sumac	54	0	150,000	400,000	8,100,000	-	
Pomelo	9	0	150,000	400,000	1,350,000	-	
OTHER TREES	5679	24346	150,000	400,000	851,850,000	9,738,400,000	
SUB-TOTAL	28,737	82,077	-	4,973,690,000		32,015,900,000	
GRAND TOTAL (Number)		110,814		GRAND TOTAL (LBP) 36,989,59		36,989,590,000	
				GRAND	TOTAL (USD)	24,659,727	

#### Table 10–4: Estimated Costs for Compensating for Trees

## **10.6 Other land Attachment Assets**

There are some other Land attachment assets to be lost with the Lands Acquisition. These assets shall be compensated for, incurring a total compensation cost that will be included into the Resettlement Budget as it follow.

Other Land attachments	Unit	Quantity	Unit rate LBP	TOTAL LBP
Water ground tank, concrete	cubic meter	985	100,000	98,500,000
Water tank, elevated, plastic on metal frame	cubic meter	910	600,000	546,000,000
Poly-tunnels, metal and plastic	square meter	40,000	10,000	400,000,000
Agricultural and Irrigation Equipments	square meter	227,000	20,000	4,540,000,000
Animal shed, concrete walls and floor	square meter	2,220	15,000	33,300,000
Metal overhead Pergola	square meter	115	1,000	115,000
Metal pipes	linear meter	65	1,000	65,000
Metal wired fence	linear meter	1,680	7,000	11,756,500
Water channel, open, concrete	linear meter	990	15,000	14,850,000
		GRAND T	OTAL (LBP)	5,644,586,500
		GRAND T	OTAL (USD)	3,763,058

## Table 10-5: Estimated Costs for Other Land Attachment Assets

## **10.7 Summary of Resettlement Costs**

Table below presents the summary of all incurred costs for implementing the RAP, as presented in the above sections. The total estimated cost comes to about \$171 million USD, to be covered by GoL, and that is distributed into three costing categories, as it follows:

- i. Compensation costs that stand for all the incurred costs due to compensating all lands and assets losses. These are obtained from total costs as estimated under Tables from 10-1 to 10-5 above;
- ii. Other costs that result from compensating people in helping them to restore their livelihood and income conditions in addition to Resettlement Monitoring and Benefits Sharing programs. The basis of these other costs are as it follows;
  - <u>Resettlement and livelihood re-establishment</u>: the provisional estimates assume \$45K/Lebanese household, \$25K/Non-Lebanese household for total of 14 and 35 households respectively (Section 4);
  - <u>Benefit Sharing through BVCF</u>: Initial funding plus estimate of establishment costs;
  - <u>RAP Monitoring and Evaluation</u>: Estimated man-month inputs.

iii. and finally miscellaneous cost that is obtained by adding 10% on the previous total costs to account for all other miscellaneous costs.

#### Table 10–6: Total Project Resettlement Budget<sup>29</sup>

Compensation Costs	Total USD
Compensation for Lands to be taken	\$120,751,312
Compensation for Structures to be demolished	\$1,054,590
Compensation for Field crops losses*	\$0
Compensation for Trees losses	\$24,659,727
Compensation for other Lands attachment losses	\$3,763,058
Total for all Compensations	\$150,228,686

\* Construction works shall not be started until field crops season is over.

Other Costs	Total USD
Assistance with resettlement and livelihood re-establishment	\$3,000,000
Benefit Sharing Programme	\$1,500,000
RAP Monitoring and Evaluation	\$500,000
Total for all Other costs	\$5,000,000

Miscellaneous (10%)	\$15,522,869
GRAND TOTAL (USD)	\$170,751,555

Finally; this is worth noting that the above items costs exclude the following:

- Archaeological Rescue: Bilateral aid contributions;
- Mar Moussa Church: Relocation and architectural salvage of building materials from the inundated area to expand church facilities;
- RAP M&E: GOL/CDR costs;
- RAP M&E: WB/funding agency oversight costs;
- Any cost associated with construction and supervision.

All resettlement funding will be channelled from Ministry of Finance to CDR. CDR will pay the compensation directly to the people affected.

<sup>&</sup>lt;sup>29</sup> The administration cost will be covered by PIU budget and not included in the RAP.

# **APPENDIX A**

**RECORDS OF PUBLIC CONSULTATIONS** 

## Introduction

During the execution of the Greater Beirut Water Supply Augmentation Project, thee separate public consultation exercises have been held, as follows:

- April 2012 Presentation of the results of the PDESIA, to disseminate the results of the study of the three dam options (Janneh, Damour and Bisri) and to outline the scope of the ESIA and RAP to be undertaken on the preferred option. Sessions held in the vicinity of each dam option, for Beirut water consumers, and for institutional stakeholders
- January/February 2013 Presentation of the results of the ESIA for the proposed dam in the Bisri Valley on the basis of the design promulgated in the 2011 Updated Feasibility Report and on the preliminary assessment of land expropriation requirements. Sessions were held in five concerned municipalities in the vicinity of the dam and for institutional stakeholders.
- April 2014 Presentation of the ESIA prepared on the basis of the revised design of 2013 and on fuller survey of land expropriation requirements. Concurrently with the ESIA presentation, the results of the RAP were also presented. based on responses from previous sessions and the degree to which land within each municipality was being expropriated, four sessions were held in concerned municipalities.

This appendices presents the results of these consultation sessions starting with the most recent. For the 2012 and 2013 consultations, the following are presented:

- A short introduction to the sessions;
- Attendance copies of the original sheet completed by attendees together with a translation of their names and the organisations they represented;
- Comments copies of the original comment sheets together with a translation of the comments and the responses prepared by the Consultant;
- Presentation copy of the MS PowerPoint presentation (in Arabic); and,
- Handouts a copy of the handout given to attendees at the commencement of each session (in Arabic).

For the April 2014 sessions, the following are given:

- Signed receipt sheets for the deliver of both ESIA and RAP Executive Summaries (in Arabic) to all concerned municipalities and villages prior to the public sessions;
- Details of the Press advertisement of the sessions prior to their presentation;
- Attendance copies of the original sheet completed by attendees together with a translation of their names and the organisations they represented;
- Comments A translation of the comments received at the sessions;
- Comments received from municipalities and villages in response to the circulation of ESIA and RAP Executive Summaries;
- Comments received by the Consultant subsequent to the sessions on the projectdedicated phone line and email address established specifically for the purpose;
- presentation and handout copy of MS PowerPoint presentation (in Arabic)
- Log of Calls and mails from the Public to GBWSAP-Dedicated Phone and Email.

For the April 2014 sessions in the concerned villages, where the RAP was the prime topic of discussion, the ESIA/RAP Consultant prepared a special presentation display panel on which to show the land it was intended to expropriate together with a 'quick-reference' list of cadastral plot numbers by cadastral region.



Display panel being consulted by early arrivals at the Bisri village session.

**APPENDIX A1** 

**APRIL 2014 PUBLIC CONSULTATION SESSIONS** 

#### Introduction

Following revisions to the ESIA and RAP consequential upon changes to Dam design, land expropriations requirements, completion of the household survey and the establishment of indicative costs, further sessions of public consultation were held as follows:

Date	Location	Time	Venue	Attendees
	Aamatour	10.00am	Municipality Hall	
Friday 25 April	Mazraat El Chouf	3.00 pm	Municipality Hall	
	Bisri	10.00am	Church Hall	
Saturday 26 April	Mazraat El Dahr	3.00 pm	Municipality Hall	

In addition to the attendees noted above and given on the list of attendees, listed above, the following were also present to undertake the presentations and respond to comments from the floor:

Organisation	Persons
ESIA/RAP Consultant	4
CDR	2
World Bank	1
Dam Design Consultant	2

Attendees were predominantly male. Those females that did attend were as follows:

Location	Number	Details
Aamatour	None	-
Mazraat El Chouf	2	1 municipality office employee 1 young daughter with her father
Bisri	4	1 wife accompanying her husband 2 sisters
Mazraat El Dahr	None	-

One month prior to these sessions, on Wednesday 26 February, copies of plans showing the extent of proposed expropriation together with a list of plot numbers was posted in each of the four meeting venues for public reference. The scale of these diagrams was such that plot numbers could easily be distinguished. During each of the sessions, the ESIA/RAP consultant erected special display panels showing the previously. At two locations, Mazraat Al Chouf and Bisri, the original diagrams were still in place but considerably faded. At the other two sites the municipality had removed the diagrams from the walls but kept them available for public reference. At all four sites on the day of the sessions new copies of the plans were given to each municipality for future public reference.

Each of the four sessions followed the same general format:

- Distribution of hand-outs and attendance sheet;
- Short introduction by CDR;
- Introduction by ESIA/RAP Consultant, explaining the purpose of the session, introducing those present from CDR and the consultants, and explaining the current status of the project;
- PowerPoint slide presentation of ESIA study and its outcome;
- PowerPoint slide presentation of the RAP, with specific details of land expropriation procedures, grievance redress and indicative rates of compensation;
- The majority of each session was then open to receive comments and concerns from the floor.

The comments received are given below. In addition, two of the municipalities (Mazraat El Chouf and Bisri) submitted pre-prepared comments, while one of the attendees at Bisri, a lawyer representing several landowners, drew up a petition at the end of the session to which several landowners appended their signature. A small number of people, refused to sign the attendance sheet, while some other refused to acknowledge their comments in writing.

The overall attitude of all four audiences was strongly opposed to the construction of Bisri Dam. At Aamatour, barely has the introduction to the session been completed when for several minutes the meeting descended into uproar as attendees stood and shouted their opposition. At the other three sessions the presentations were received more politely, but at each, mild uproar again resulted when the indicative rates of compensation, everywhere considered far too low by attendees, were displayed. As was always anticipated, the majority of comments raised from the floor concerned land expropriation and asset compensation.

While Figures, here below, show how these meetings were notified to the public via the national press, the Tables that follow report the details of these venues.

التاريخ: ١٤/٠٣/٢٠		سم الصحيفة/المجا
الشرب	مشبروع زيادة تغذية منطقة بيروت الكبرى بسياه	
المرس .	وضع محيط الموقع المقترح لسد يسري تحت ا	
ر، باللغان مع ورارة الملك والعيان والوسط المده الطويل	مياه الضالحة للشرب لمنطقة بيروت الكبرى، أطلق مجلس الإنماء والإعما	بهدف تامين مصدر مستدام لل
يب حاجات مسان بيرون الحبري على المدين الموين.	نطقة بيروت الكيري بعياء الشرب" بهذف تعويض العجز الماني الحالي وتا من المربع الكبري بعياء الشرب" بهذف تعويض العجز الماني الحالي وتا	لبنان، مشروع "زيادة تغديه
جرين والمنوف . ٢٠١٤/٢/٥ على وضع منطقة المشروع تحت	بة، إنشاءً سد ويحيرة مانية على فهر الأولي في منطقة بسري في قضاءي للمنشأت وتحديد المقارات المطلوبة للاستملاك، وافق المجلس الأعلى للن	من مكونات المشروع الأساس
	للمتشات وتحديد العقارات المصوبة تدسمدت وادي المجس اوحي س	
	-2.1771 2. 12. N	الدرس. وتتبع متطقة المشروع إلى اله
	مستعلى المستري السير .	وللبيع منصفة المسروع أني اله
		人 市 在 市 名
الطور - بسابا - خربة بسري.	ف إمارعة الضير - مزرعة الشوف - دير المخلص - باتر - عه	115.
اتي - الغياطية.	ن ایسر ور الحرف – المیدان – عار اور – یکاسین – بحثین – بنو	الشو
اتي - الغياطية.	·	uta i
اتي - الغياطية.	ن اسري الحرف – الميدان – عاراي – بكاسين – بحلين – بنو رغب بالاطلاع على الغرائط التي تظهر حدود المنطقة الموضوعة تحت	جزير من المعلومات ولمن ي
اتي - الغياطية.	ن إسري –الحرف – الميدان – عاراي – بكاسين – بطنين – بنو رغب بالاطلاع على الفرائط التي تظهر حدود المنطقة الموضوعة تحت يتصل أو زيارة مراكز كل من:	جزير لمزيد من المعلومات ولمن ير (www.cdr.gov.lb) أو ا
اتي – الغباطية. الدرس، يمكن زيارة موقع مجلس الإنماء والاعمار الالكتروني	ن اسري الحرف – الميدان – عاراي – بكاسين – بحلين – بنو رغب بالاطلاع على الغرائط التي تظهر حدود المنطقة الموضوعة تحت	جزير لمزيد من المعلومات ولمن ي ( <u>www.cdr.gov.lb</u> ) أو ا

A - 4 of 122

The Translation into English of the above announcement is shown here after.

Designating the Project Area around the Proposed Bisri Dam under Study

At the aim of securing sustainable and long term potable water supply to the Greater Beirut Area, the Council for Development and Reconstruction (CDR) in collaboration with the Ministry of Energy and Water (MEW) and the Beirut and Mount Lebanon Water Establishment (BMLWE), has launched the Greater Beirut Water Supply Augmentation Project (GBWSAP) to overcome the shortages in public water supply on the long run.

The Project fundamentally consists of constructing a dam that intercepts Awali river to form a water impoundment in the valley between Chouf and Jezzine Districts.

The Directorate General of Urban Planning has designated the area of the Project as being under study starting the <u>20 march 2014</u> and this is further to the finalization of the Detailed Design of the dam and the associated structures and the identification of the land plots to be taken by the Project.

District	Cadastral Region			
Chouf	Mazraat Echouf, Mazraat Edahr, Deir El-Mkhaless, Bater, Aamatour, Bsaba, Khirbit Bisri			
Jezzine	Bisri, Harf, Midane, Aarye, Bkasine, Bhannine, Benwati, Ghbbatiyeh			

The whole area of the Project is distributed over the following cadastral regions:

For more information and for those willingly to consult the maps showing the limit of the area being designated under study, please visit the CDR website at <u>www.cdr.gov.lb</u> or to visit the following centers:

- Directorate General of Urban Planning (central Office or the regional Chouf and Jezzine Offices)

Council for Development and Reconstruction

Starting the date of this announcement all the plots Assets Survey in the area of the Project shall be considered completed (Project Cut-off date).

COUNCIL FOR DEVELOPMENT AND RECONSTRUCTION
CDR/PR4.1A2
Rev.00

مجلس الإنمياء والإعميار	
إدارة التخطيط والبرمجة	
التاريخ ٢٠ آذار ١٤٠٢	

مشروع زيادة تغذية منطقة بيروت الكبرى بمياه الشرب / وضع محيط الموقع المقترح لسد بسري تحت الدرس : <u>PROJECT</u>

#### I- NETCOM

	MEDIA	NO. OF INSERTIONS	DAY (1) & DATE	DAY (2) & DATE	DAY (3) & DATE	SIZE
1.	NAHAR	2	THU 20/03/14		SAT 22/03/14	4 COL. X 5.5
2.	LIWA'A	1		FRI 21/03/14		4 COL. X 5.5
3.	HERALD TRIBUNE					
4.	LE MONDE					

#### II- MEDIA MARKET LEADERS (MML)

	MEDIA	NO. OF INSERTIONS	DAY (1) & DATE	DAY (2) & DATE	DAY (3) & DATE	SIZE
1.	MUSTAQBAL	1	THU 20/03/14			4 COL. X 5.5
2.	DIYAR	1		FRI 21/03/14		4 COL. X 5.5
3.	AL-BALAD	1			SAT 22/03/14	4 COL. X 5.5
4.	L'ORIENT LE JOUR					
5.	HAYAT					
6.	ASHARQ AL AWSAT					
7.	AL-RIYADH (RIYADH)					
8.	AL-ANBA'A (KUWAIT)					
9.	AL-KHALIG (U.A.E.)					
10.	OKAZ (JEDDAH)					
11.	AL SEYASSAH					
12.	AL-RAY- AL AM (KUWAIT)					
13.	ALQABAS					

#### III- ALLIED

	MEDIA	NO. OF INSERTIONS	DAY (1) & DATE	DAY (2) & DATE	DAY (3) & DATE	SIZE
1.	SAFIR	1	THU 20/03/14			4 COL. X 5.5
2.	ANWAR	1		FRI 21/03/14		4 COL. X 5.5
3.	ASHARQ	1			SAT 22/03/14	4 COL. X 5.5
4.	DAILY STAR					

#### III- AL-ADIB

	اعلانات استملاك عائدة لمنطقة الشمال	NO. OF INSERTIONS	DAY (1)	DAY (2)	DAY (3)	SIZE
Ĩ.						

رئيس إدارة التخطيط والبرمجة

رور

نسخة إلى : دائرة المناقصات لنشر الإعلان على صفحة الإنترنت العائدة للمجلس نسخة إلى إدارة التخطيط والبريجية - إدارة المشاريع – إدارة التمويل - المكتب الإعلامي – القلم

OF LEG DOMENT

دامه مشروع زيادة تغذية منطقة بيروت الكبرى بمياه الشرب موقع مقترح لسد بسري، ومتعاد معامده معامده معاهده معاملة بيروت الكبرى بمياه الشرب موقع مقترح لسد بسري، ودوده المالية المالية المعامية المالية المعامية المالية المعامية المالية المعامية المالية المعامية المالية المعامية المعامية المالية المعامية المالية المعامية المعامية المعامية المعامية المعامية المعامية المعامة المعامية المعامية المعامية المعامية المعامية

#### **Session 1: Aamatour**

## 25 April 2014

	الزمان: ٥٥/٤/٤٠٠			
		ول الحضور		
	البريد الإلتروني	الهاتف	المؤسسة	الإسم
		-1/Va× 39	dellarenter-internet	che polo
		70 74 7480	246	25000
		03/708524	= ) 200	قي ن عد الم الح الل
	0	03/200654	و'اروالا غال	· Forte no
	salin, Jolen @ U.Sj. Edil. lb	78/829114	S) Ve	si d
		051310670	Ealto The	La Tr al até
		31389525	1. Ju	بإخرار ترتقا
		03/355297 6	1-	
		03/8/3303	en/ a) 12	100000
		20228284	C/ 13 EJUD	معرالم.
need	1 Sant Contraction of the second seco	21916286	2.5.12	
- / -	telle -> le weg it of	03/282811	E shall	قت ظريس مر
16 mm/ 4	619	V-/AZIAZS		120101
2	Maramour Abox The Bra D Ere Com	14-1-47-	ATC WING	Ténguise
	robert, bounafed a daral Randesoft on	03/312663	Uparia july	ciel a
		03/892746	ulba ja july	5 Ecc
	majide hachematermail		- Julianis 11 Sti	pilo h
	mfadela auto eda. lb	- KIOCKICZ	Fulle	2505
	/	. × leenten	الحاعة الولية زيرد	HUI P
		03/970317	1)19	

Name	Company / Position	المؤسسة	الاسم
Ali Hasan Mourad	Owner	مالك	علي حسن مراد
Zoukan Abdel Samad	Head of Municipality / Owner	رئيس البلدية / ملاك	ذوقان عبد الصمد
Saed Fayez Moursel	Ministry of Public Works	وزارة الاشغال	سعيد فايز مرسل
Salim Salem	Owner	ملاك	سليم سالم
Anwar Fouad Abou Chakra	Landowner	ملاك مجاور	انور فؤاد أبو شقرا
Akram Rafea Abou Chakra	Owner	ملاك	اكرم رافع أبو شقرا
Walid Hasan Abou Chakra	Participant	مشارك مستمع	وليد حسن أبو شقرا
Makram Abed Al-Samad	Landowner	ملاك مجاور	مكرم عبد الصمد
Wafic Abou Chakra	Participant	مشارك مستمع	وفيق ابو شقرا
Hikmat Abou Chakra	Landowner representative	وكيل املاك	حكمت فارس
Abbas Abou Chakra			عباس أبو شقرا
Maamoun BAdia Abou Chakra	Landowner representative	وكيل املاك	مأمون بديع أبو شقرا
Majid Hachem		وزارة الداخلية والبلديات	مجيد ہاشم

Name	Company / Position	المؤسسة	الاسم
Jihad Abou Chakra	Municipality Member	عضو بلدية	جهاد أبو شقرا
Nassar Abou Chakra	Owner	ملاك	نصار أبو شقرا

# Summary of issues raised at Aamatour Session

Zoukan Abdel Samad	•
Head of Municipality/Landowner	Response
The main affected people from Bisri dam are the farmers.	Farmers will be compensated for the loss of their lands, assets and livelihoods according to Lebanese Law and RAP. While loss of agricultural employment and income will be unavoidable, new economic opportunities will result. A Benefit Sharing programe <sup>30</sup> will be established to support small scale development activities in the surrounding villages managed by local people.
People are worried about the side effects of the dam. (i.e: In France, the collapse of a dam killed lots of people)	Dam Safety Plans have been formulated based on Dam Breach modelling and inundation analysis undertaken by the dam designer. The dam breach report includes an Emergency Action Plan with details of implementation. The detailed designs of the dam have also been reviewed by an international panel of experts on dam safety.
The project is refused by several Aamatour citizens; therefore it is important to find alternatives.	An Analysis of Alternatives has been undertaken and based on a multi-criteria comparative assessment Bisri dam was recommended to be the priority scheme for Greater Beirut Water Supply Augmentation.
People of Aamatour and the region should not face the consequences of supplying Greater Beirut citizens with water. Amatour citizens are themselves facing water shortage and need water as much as Beirut.	It is common practice to move water from rural areas with plentiful resources to urban areas that suffer shortages. Surrounding villages in Chouf and Jezzine will benefit from improved infrastructure such as sanitation and from the economic opportunities provided by future development. A Benefit Sharing program will be established to fund projects in the surrounding villages.
Maamoun Badia Abou Chakra Landowner representative	Response

## and Client Responses

<sup>&</sup>lt;sup>30</sup> The details of the Benefit Sharing program will be further developed in consultation with local communities. An operation manual will be prepared to guide the implementation of the Benefit Sharing program, including the eligible activities, institutional arrangements of implementation, financial management, and procurement.

Zoukan Abdel Samad	Response
Head of Municipality/Landowner	Keshouse
From the very beginning, the project is being refused by most of the citizens in the area. The land to be expropriated constitutes a property of material and sentimental value.	Compensation to landowners will be undertaken according to Lebanese Law and the provisions of World Bank Operating policy OP 4.12, both of which are described in the RAP, which when approved will be disclosed publically.
The Project will be done without any compensation that gives material entitlement to the landowners and their heirs and without compensation to the community benefiting from the land, especially the Municipality of Aamatour which is entitled to collect taxes.	There are established project-specific eligibility criteria incorporating all persons deemed affected by the project and establishing eligibility for compensation or other assistance as a result of all project-related impacts. All these were included into the Compensation Matrix in the RAP. If the PAP remains unsatisfied with the compensation offered, there is a Grievance Redress Mechanism that provides for independent review.
	It is proposed to establish a Benefit Sharing Program to share Project benefits with local communities. It is also expected that contractors will favour local residents with employment opportunities that will be generated by the Project.
It deprives the area of a valley and a plain that are favorable for the environment, for agriculture and more.	This is understood, and the project has investigated environmental degradation, the results of which are accepted by the Ministry of Environment and will be mitigated appropriately as per the Environment and Social Management Plan (ESMP).
Will this project be able to compensate the profit of 90 million L.L/ year that my pine trees provide?	All lost assets will be compensated on the basis of Lebanese Law and World Bank OP 4.12 as described in the RAP. All land and assets will be compensated at current market prices.
Hikmat Abou ChaKra Landowner representative	Response
I refuse the project since it is the main source of income for farmers.	Farmers will be compensated for the loss of their livelihoods, lands and assets according to Lebanese Law and RAP. While loss of agricultural employment will be unavoidable, new economic opportunities will result.
	Where land acquisition is extensive, affects a person's means of livelihood, or requires the physical relocation of households, additional assistance will be made available.

Zoukan Abdel Samad Head of Municipality/Landowner	Response
I wonder if the dam has really been studied environmentally and whether it has been approved internationally especially that the Project is a massacre to the trees and crops animals, reptiles, birds, and fish, as well as the community and their livelihoods.	The ESIA identifies a wide range of potential environmental and social impacts, and proposes measures to avoid mitigate or manage each during both construction and subsequent operational life. Extensive environmental quality monitoring and reporting is proposed to ensure the adequacy of these measures.
Emphasize more on the environmental aspect especially that the dam side effects is considered to be a massacre.	. A Biodiversity Management Plan has also been proposed for the rescue of any species that might need this.
	Livelihoods will be compensated for according to the provisions of the RAP.
Study desalination as an alternative.	Desalination was one of the considered alternatives. While it may be feasible, it has many disadvantages, such as requiring a heavy industrial plant located on the coast, the generation of large quantities of highly saline brine that will impair seawater quality, and a significant increase the cost of water to consumers.
Ali Hasan Mrad	Response
Landowner Are there going to be access roads from the villages to the dam area? Severance needs to be considered.	There will be a service road to the dam. The need for additional roads will be considered by the Master Plan for catchment development. But all land needed for the project and associated facilities have been covered by this RAP.
Why is the price of agricultural lands less than 100 m and more than 100 m from the river the same price?	The rates given are indicative of existing market price for the purpose of estimating RAP budgets. It will be the responsibility of the Expropriation Commission to set the fair and appropriate values of land based on site inspection.
The last two slides showing prices lack kidney beans.	Kidney beans are not listed separately but they are included under the Grains

## Session 2: Mazraat El Chouf

## 25 April 2014

## مشروع "زيادة تغذية منطقة بيروت الكبرى بمياه الشرب"

إستشارات العامة - المكان: بلدية مررحة التو الزمان: ٥٠/٤/٢٥

الحضور	cloly.
	0.9

جدول الحضور						
البريد الإلتروني	الهاتف	المؤسسة	الإسم			
Riwa-EHerbas @dargroup.co	01-7900-3	ELLIS 9 1/2	5t, 521	1		
Citter Clarge Stan Justin			a scolo	2		
Mia Nasr @ dergrop. com	01_790 003	E/ 1/2	عَانِعَ	3		
- all and the state			- Discus	4		
	70-038976	المرية فرعد الثون	عا يزا ذلا	5		
/	08-848755	ardies	11:50,10	6		
	70 320230	- Cipos	أنوب بوكريم	7		
	05 320296	selère	2 Jos cicie	8		
	03 892746 0	212 juni 12	jes avi	9		
rebet boundful Starolkandasak.com	03312663 0	ching by	cept get mal	10		
	70 320426	Salst	Giel and &	11		
	03 601703	0,155	Topil a silis	12		
	.XISNXV50	ne tère	Etes starle	13		
	4/492,2,	andicit	icis syr	14		
	V. YATSE	is l'és	Giel Grin	15		
	and a	F		16		
haisam bk & gmail.com	V. /AS. EVE	145 Juges	To fot jup	17		
	LO /YCING	13 Xe 5/32	filing ite	18		
	VA. IIV XI	Espe and the	م المتر بداريخ	19		
	villa, KCC	مقاعم	- sell fi	20		

# مشروع "زيادة تغذية منطقة بيروت الكبرى بمياه الشرب" إستشارات العامة – المكان:

الزمان:

	بدول الحضور	<b>,</b>		
البريد الإلتروني	الهاتف	المؤسسة	الإسبم	
	XV. 19.KV	al a	- sellabre	21
	XXXXXXXXX	(. 600	cisel (1970	22
	1, VINKOT	موطر	-sell les	23
	03.623491	23/5	neilizer	24
	03242481	The	is free	25
	05350233	ette	1222/19	26
	= 10 · VD 0 -	este	(aliser)	27
	1 All All	128	- Dis juices	28
	-7/20/2 5. 77V	DE	وقريات	29
marwan Qwestlake VB. com	03-959590	in	ch's ilze	30
	71-883113	علول .	ester Co, 12	31
4	2	amy 1,15	12210,010	32
/			7 4 7	33
				34
				35
				36
				37
			1	38
				39
				40

Name	Company/Position	المؤسسة	الاسم
Youssef Zibyan			يوسف ذبيان
Afif Zibyan			عفيف ذبيان
Ayda Zibyan	Mazraat Al-Chouf Municipality	بلدية مزرعة الشوف	عايدا ذبيان
Bechara Azam	Municipality member	عضو بلدية	بشارة عزام
Ayoub Bou Karoum	Employee	موظف	ايوب بو کروم
Ghassan Bou Karoum	Retired	متقاعد	غسان بو کروم
Mohamad Youssef Al- Beaini	Trading	تجارة	محمد يوسف البعيني
Ghandi Youssef Al-Beaini	Trading	تجارة	غاندي يوسف البعيني
Farouk Ahmad Zebyan	Retired	متقاعد	فاروق احمد ذبيان
Jihad Ajab	Municipality Clerk	كاتب البلدية	جهاد عجب
Chafik Al-Beaini	Municipality member	عضو بلدية	شفيق البعيني
Youssef Bou Karoum			يوسف بو کروم
Haitham Abou Karoum	Municipality member/ Owner	عضو بلدية / ملآك	ہیثہ أبو کروم

Name	Company/Position	المؤسسة	الاسم
Ali Zebyan	Farmer/ Owner	مزارع / ملآك	علي ذبيان
Walid Bou Karoum	Mukhtar/ Owner	مختار البلدة / ملآك	وليد بو كروم
Nabil Al-Beaini	Retired	متقاعد	نبيل البعيني
Adnan Al-Beaini	Employee	موظف	عدنان البعيني
Marwan Al Beaini	Employee	موظف	مروان البعيني
Rajaa Al-Beaini	Employee	موظف	رجا البعيني
Shawki Al-Beaini	Owner	ملآك	شوقي البعيني
Saed Bou Karoum	Owner	ملآك	سعید بو کروم
Afaf Bou Karoum	Owner	ملآك	عفاف بو کروم
Rajab Zibyan	Owner	ملآك	رجب ذبيان
Afif Zibyan	Inheritance	ميراث	عفيف ذبيان
Youssef Zibyan	Inheritance	ميراث	يوسف ذبيان
Marwan Zibyan	Owner	ملأك	مروان ذبيان
Tarek Bou Karoum	Owner	ملأك	طارق بو کروم
Elie Abou Rejaili	Dar Al-Handasah	دار الهندسة	ايلي ابو رجيلي



Consultation Session underway in Mazraat El Chouf Municipality

25 April 2014.

# Summary of issues raised at Mazraat El Shouf Session

and Client Responses				
Ali Zebyan	Response			
The dam will not benefit the village since the project aims to improve Greater Beirut area only.	It is common practice to move water from rural areas with plentiful resources to urban areas that suffer shortages. Surrounding villages in Chouf and Jezzine will benefit from improved infrastructure such as sanitation and from the economic opportunities provided by future development. Also, a Benefit Sharing programme will be established to fund those projects in the surrounding villages.			
The fertile land, which is the main source of income for farmers, will be destroyed by the construction of the	Agricultural land will be compensated according to its value established under Lebanese Law and World Bank OP 4.12.			
dam.	For persons directly and significantly affected by the project, there will also be provision for the restoration of incomes or livelihoods.			
	Where land acquisition is extensive, affects a person's means of livelihood, or requires the physical relocation of households, additional assistance will be made available.			
Shawki Al Beani	Response			
Landowner	kesponse			
Lebanon is in need of dams and the people are willing to accept the project only if it benefits the area and its people (such as provide electricity to Jezzine)	Bisri Dam will include additional provision to generate hydropower to the national grid and a Benefit Sharing programme will be established to spread the benefits to the areas most affected.			
Is still possible to change the project?	Yes. The objective of public consultation is to note the comments and concerns of the affected population and to take these views into account during project design, construction and execution.			
Haitham Abou Karoun Municipality member/ Landowner	Response			
The project opposes the government law which states that people should remain attached to their lands and properties.	The RAP stipulates that every reasonable effort is to be made to avoid or minimize the need for land acquisition and resettlement. Where they are unavoidable, the RAP lays out the policy and procedures to ensure persons subjected to adverse impacts are fairly compensated for all lost land and assets, and otherwise provided with other assistance to provide sufficient opportunity to at least restore their incomes and living standards.			
The proposed dam project should stipulate benefits for the village of Mazraat Al-Chouf since the properties that are up for expropriation are mostly	All surrounding villages in Chouf and Jezzine will benefit from improved infrastructure such as sanitation and from opportunities provided by future development. A Benefit Sharing programme will be			

# and Client Responses

owned by the local community.	established to fund those projects in the surrounding villages.
Walid Adib Bou Karoum Mukhtar/ Landowner	Response
There was no mention of a seawater desalination project given that we own a long stretch of coast on the Lebanese border.	Desalination was one of the considered alternatives. While it may be feasible, it has many disadvantages, such as requiring a heavy industrial plant located on the coast, the generation of large quantities of highly saline brine that will impair seawater quality, and a significant increase the cost of water to consumers.
The town of Mazraat Al-Chouf is supposed to benefit from water and electricity; and we insist on this.	Bisri Dam will include provision to generate hydropower and deliver it to the national grid.
The creation of the dam constitutes a great loss for agriculture since this is the best land we have in terms of agriculture + natural beauty + compensations are much lower than the	Farmers will be compensated for the loss of their livelihoods, lands and assets according to Lebanese Law and RAP. While loss of agricultural employment will be unavoidable, new economic opportunities will result.
value of the land.	Where land acquisition is extensive, affects a person's means of livelihood, or requires the physical relocation of households, additional assistance will be made available.
Shawki Al-Beaini Landowner	Response
The landowners' consent or lack thereof depends on the services supplied by the dam. If it will not supply electricity to the surrounding villages, what is the use of the dam?	Bisri Dam will provide both water and electricity. While this will not go directly to local consumers, it will free up resources currently dedicated to Greater Beirut for distribution to more rural communities.
If it will not supply water to the people who need it, why should we build it?	
Representatives of landowners from Mazraat Al-Chouf and Aamatour should be added to the Expropriation Commission to discuss fair remuneration for the land.	The Purpose of the Public Consultations is to convey PAPs concerns to the Project Proponent and to voice their ideas. Moreover, and as explained to public consultations audience the Expropriation Commission will include one independent observer to ensure that no-biased compensations will be decided.
Nabil Chahine Al-Beaini Landowner	Response
I object to constructing the dam at this particular site because the land that will be expropriated, especially the plain, has been our ancestral land for 400 years.	All views will be considered by the project proponent and funding agencies.
Therefore, we ask that the dam be	
moved somewhere else.	

Instead of serving Beirut, kindly supply services to Mazraat Al-Chouf and the neighboring villages to encourage people to stay and cultivate the land instead of migrating.	All surrounding villages in Chouf and Jezzine will benefit from improved infrastructure such as sanitation and from opportunities provided by future development. A Benefit Sharing programme will be established to fund those projects in the surrounding villages.
Saed Bou Karoum	Response
Landowner	Kesholise
The dam should be moved from its current location to a site below Moukhtara – Ain Qani which will provide the needed water supply to the neighboring villages and prevent expropriation of agricultural land.	The proposed dam location has been studied from all standpoints including geology, seismology, water tightness, etc. The site below Moukhtara-Ain Qeni is very karstic, therefore water leakage at this site is expected to be very high.
I own and operate a park during the summer and that it constitutes my livelihood.	For persons who are directly and significantly affected by the project, there is provision to at least restore, their incomes or livelihoods.
	Where land acquisition is extensive, affects a person's means of livelihood, or requires the physical relocation of households, additional assistance will be made available.
	Privately owned green areas without public access cannot be considered as a park.
Mohamad Al-Beaini	Besperge
Mohamad Al-Beaini Landowner	Response
	ResponseWater from Bisri Dam will help release currently oversubscribed resources for less fortunate areas. The benefit Sharing programme will also focus on community projects such as water and electricity supplies.
Landowner While the city of Beirut is supplied with water for 3-4 hours per day, while our town, Mazraat Al-Chouf, is supplied with water for an approximate 3-4 hours,	Water from Bisri Dam will help release currently oversubscribed resources for less fortunate areas. The benefit Sharing programme will also focus on community projects such as water and electricity
LandownerWhile the city of Beirut is supplied with water for 3-4 hours per day, while our town, Mazraat Al-Chouf, is supplied with water for an approximate 3-4 hours, twice a week.Create a special committee of landowners for Mazraat Al-Chouf and Aamatour given the proportion of landowners, in order to follow up on all	<ul> <li>Water from Bisri Dam will help release currently oversubscribed resources for less fortunate areas. The benefit Sharing programme will also focus on community projects such as water and electricity supplies.</li> <li>The Purpose of the Public Consultations is to convey PAPs concerns to the Project Proponent and to voice their ideas. Moreover, and as explained to public consultations audience the Expropriation Commission will include one independent observer to ensure that</li> </ul>
LandownerWhile the city of Beirut is supplied with water for 3-4 hours per day, while our town, Mazraat Al-Chouf, is supplied with water for an approximate 3-4 hours, twice a week.Create a special committee of landowners for Mazraat Al-Chouf and Aamatour given the proportion of landowners, in order to follow up on all details.Farouk Ahmad Zebyan	<ul> <li>Water from Bisri Dam will help release currently oversubscribed resources for less fortunate areas. The benefit Sharing programme will also focus on community projects such as water and electricity supplies.</li> <li>The Purpose of the Public Consultations is to convey PAPs concerns to the Project Proponent and to voice their ideas. Moreover, and as explained to public consultations audience the Expropriation Commission will include one independent observer to ensure that no-biased compensations will be decided.</li> </ul>
LandownerWhile the city of Beirut is supplied with water for 3-4 hours per day, while our town, Mazraat Al-Chouf, is supplied with water for an approximate 3-4 hours, twice a week.Create a special committee of landowners for Mazraat Al-Chouf and Aamatour given the proportion of landowners, in order to follow up on all details.Farouk Ahmad Zebyan LandownerI agree with everything that was mentioned in the explanation. I support	<ul> <li>Water from Bisri Dam will help release currently oversubscribed resources for less fortunate areas. The benefit Sharing programme will also focus on community projects such as water and electricity supplies.</li> <li>The Purpose of the Public Consultations is to convey PAPs concerns to the Project Proponent and to voice their ideas. Moreover, and as explained to public consultations audience the Expropriation Commission will include one independent observer to ensure that no-biased compensations will be decided.</li> <li>Response</li> <li>Your comments are noted with many thanks.</li> </ul>
LandownerWhile the city of Beirut is supplied with water for 3-4 hours per day, while our town, Mazraat Al-Chouf, is supplied with water for an approximate 3-4 hours, twice a week.Create a special committee of landowners for Mazraat Al-Chouf and Aamatour given the proportion of landowners, in order to follow up on all details.Farouk Ahmad Zebyan LandownerI agree with everything that was mentioned in the explanation. I support the construction of the dam.Marwan Zebyan Landowner	<ul> <li>Water from Bisri Dam will help release currently oversubscribed resources for less fortunate areas. The benefit Sharing programme will also focus on community projects such as water and electricity supplies.</li> <li>The Purpose of the Public Consultations is to convey PAPs concerns to the Project Proponent and to voice their ideas. Moreover, and as explained to public consultations audience the Expropriation Commission will include one independent observer to ensure that no-biased compensations will be decided.</li> <li>Response</li> </ul>
LandownerWhile the city of Beirut is supplied with water for 3-4 hours per day, while our town, Mazraat Al-Chouf, is supplied with water for an approximate 3-4 hours, twice a week.Create a special committee of landowners for Mazraat Al-Chouf and Aamatour given the proportion of landowners, in order to follow up on all details.Farouk Ahmad Zebyan LandownerI agree with everything that was mentioned in the explanation. I support the construction of the dam.Marwan Zebyan	<ul> <li>Water from Bisri Dam will help release currently oversubscribed resources for less fortunate areas. The benefit Sharing programme will also focus on community projects such as water and electricity supplies.</li> <li>The Purpose of the Public Consultations is to convey PAPs concerns to the Project Proponent and to voice their ideas. Moreover, and as explained to public consultations audience the Expropriation Commission will include one independent observer to ensure that no-biased compensations will be decided.</li> <li>Response</li> <li>Your comments are noted with many thanks.</li> </ul>

	sanitation and from opportunities provided by future development. A Benefit Sharing programme will be established to fund those projects in the surrounding villages.
Participation of the municipality in the valuing committee.	The composition of the various commissions and committees is laid down under Lebanese law. Local municipalities have a role in the special grievance Redress procedure formulated for this project at the behest of the World Bank. They will therefore play a major role in achieving the levels of compensation PAPs to which PAPs feel entitled.
Roads should be created to connect towns and reap economic benefit. We need water and electricity from the dam.	The need for new roads will be considered by the Master Plan for catchment development. Water from Bisri Dam will help release resources for less fortunate areas. The Benefit Sharing programme will focus on community projects such as water and electricity.
A percentage or amount should be supplied and added to the revenue of the municipality instead of using part of the town properties (e.g. telephone and electricity).	A Benefit Sharing Program will be created to spread the benefits of the project to local communities. Initially this will utilise the capital funds for the project, but later will continue through continued revenue from primary beneficiaries and other sources.
Where will the archeological monuments be transferred? Identify the location before proceeding with expropriation.	The directorate of Antiquities will be responsible for rescue archaeology and the project will fund all necessary activities to preserve heritage remains.
Establish the location to which fertile soil will be transferred and the beneficiaries.	The transfer of fertile soil to less-fertile areas is a proposal already included in the ESIA.
Propose a different location between the towns of Mazraat Al-Chouf, Aamatour and Moukhtara.	The proposed dam location has been studied from all standpoints including geology, seismology, water tightness, etc. The site below Moukhtara-Ain Qeni is very karstic; therefore water leakage at this site is expected to be very high.
Mazraat Al-Chouf Municipality	Response
The expropriated properties constitute the most productive land and the principal source of livelihood of many of the landowners. The compensation that we will receive for our land will not cover the deficiency	Farmers will be compensated for the loss of their livelihoods, lands and assets according to Lebanese Law and RAP. While loss of agricultural employment will be unavoidable, new economic opportunities will result.
that will occur after expropriation.	Where land acquisition is extensive, affects a person's means of livelihood, or requires the physical relocation of households, additional assistance will be made available.
The Bisri site is environmentally vital and is unique in the Chouf region.	The ESIA identifies a wide range of potential environmental and social impacts, and proposes measures to avoid, mitigate or manage each during design, construction and subsequent operation. Extensive environmental quality monitoring and reporting is proposed to ensure the adequacy of these

	measures.
The Bisri site is located on a seismic risk zone and the presence of a lake increases the threat in this concern.	Protection against seismic effects have been incorporated into dam design to the maximum it is possible. Dam Breach modelling and inundation analysis have been undertaken by the dam designer. This work includes an Emergency Action Plan.
The area is home to an archeological Roman city buried underground, some monuments of which are still visible above ground.	The DGA will execute and archaeological rescue plan in accordance with their responsibilities under Lebanese law.
The Mazraat Al-Chouf town will not benefit neither from the dam's water nor from the generation of electricity.	All surrounding villages in Chouf and Jezzine will benefit from improved infrastructure such as sanitation and from opportunities provided by future development. A Benefit Sharing programme will be established to fund those projects in the surrounding villages.
The water level elevation and expropriation of a 50 meter zone on the borders of the lake include hills that are significant for investment.	The ESIA Consultant has recommended the development of a Master Plan for the Development of the Bisri Lake Shoreline and Surrounding Areas.
Many towns people were born in this area; thus the area is of sentimental value to them.	The comment is noted.
It is worth mentioning that there are other sites that are not fit for agriculture where the project can be built, including, for example, the valley located between the towns of Aamatour and Al-Mazraat and the valley of Damour.	The proposed dam location has been studied from all standpoints including geology, seismology, water tightness, etc. many other possible sites are very karstic; therefore water leakage at this site is expected to be very high.

# Session 3: Bisri

# 26 April 2014

# مشروع "زيادة تغذية منطقة بيروت الكبرى بمياه الشرب"

إستشارات العامة - المكان: كَنِي مَ سِينَ بْسَرِي الزمان: ٢-> ٤ ٢٤ >

جدول الحضور

البريد الإلتروني	الهاتف	المؤسسة	الإسم	
	. × / × 7. 718	مختا بالدة شوتم	aiser lies,	1
	03363744	Sing victor laite	are p' lin vind	1
	01296677	The The	N/N KR	1
	31770250	Ju a sel	シンレンド	4
	031759787.	- Vinte	Gue le site	
	03/ 438694	al 2 y lippl	ditor porter vier	
	21 914880	(220	OLV JREVIL	
	70/824 379	Gyleansile	it is or wing	
	70/ 543 732	2 re el inp	ad sole ici	
	76/358786	CVENIS/2	and size ite	1
	W/ALCIE Out	3. Y/asserv	stud hade	1
	×/nothog N/Aunc	Some in in city	CUBIT Plant	1
	VIAL-NIC	Er Sites	P. Cui	1
	03/ 418 774	With the Lui the	الخفرية بشر المغيثر	1
	07/452747	55.22,62	ne cie	1
	03/358734	ald Wie Walls	in ite singl	1
	76/614757	20Ta/ 2 10	(b) is intil	1
	03721129	edi Ale in	(bp) 250	1
	70 373490	pullen 240	- Uli JFi	1
acie do parkata gmail	com 20/810400 ist	Scientile of Ve	Vac strangela	2

# مشروع "زيادة تغذية منطقة بيروت الكبرى بمياه الشرب"

Juniouns Iliali: 17/3/31.	إستشارات العامة – المكان: لس
---------------------------	------------------------------

جدول الحضور				
البريد الإلتروني	الهاتف	المؤسسة	الإسم	
Fraziella, aquad, chipat @ Gmail.	01/280630	ette à conte	blickselestild	21
Azisabbaaha D Gmail. com.	04/ 226159 111	- i go italle	isle slogeti	22
del subragine warma cont.	3/8/1/193 2511	ible - alle	inere ile	23
usef Sanan @ gwail.com	70/542479	cited 2016	ili ili isis	24
	02/793450	55- 0): El 5 2 2 De	aies and and	25
	0 3/369707	مستنتم عقارات ديرعنى	pie lesip	20
	12 19 00 911	dering able circul	- Judicolo de	21
	03/800482	al 12 2 - 2 6	their big is	28
Jafa Kadi @ amailicon	-1- 1	الله في فرم ع	Te - ince star	2
idels Kadi 2 gmail. com	02/775791	Jours to the	alch my light	3
APPONANCO GMAIL CON	m3 583037	1 23 1000	- Religeri	3
	03/984 2 55	1 stra-alle	Creber oslis	3
madelic Igmait an	031787022	1920 - 10mli	ایا جربل عواد	3
1	07/800185 Jul	4- in 10- , 215 : 10-	مارون المحال كم	3
and t	V CLO CYV	E EL NO	a correctul	3
AW I	1 ( 2 / 2 / 2	2.200	012-1-1	3
		1	e selet	3
Netter	0× 11.44 VI	JY -41.20 1/2	Perpire 1000	3
HA B	-2/26-7011	et Us	i vies too tin	3
1 An He	X1202010	alle	120 - 59 990 894	4
1000	1111-0-50-10			

Name	Company / Position	المؤسسية	الاسم
Rafic Abou Atmeh	Mukhtar - Machmouchy	مختار بلدة مشموشي	رفيق أبو عتمة
Engineer Micheal Abou Atmeh	Engineering Consultant	مكتب استشارات هندسية	المهندس ميشال أبو عتمة
Jamil Jebran	Owner	ملك	جميل جبران
Emil Mourad	Binwati Municipality	بلدية بنواتي	أميل مراد
Toni Youssef Habib	Engineer	مهندس	طوني يوسف حبيب
Remond Gergy Bou Sleiman	Government Security Agent	امن الدولة	ريمون جرجي بو سليمان
Fady Gergy Bou Sleiman			فادي جرجي بو سليمان
Joseph Gergy Bou Sleiman	Ministry of Telecommunication	وزارة الاتصالات	جوزيف جرجي بو سليمان
Ghassan Gergy Bou Sleiman	Ogero	هيئة أوجيرو	غسان جرجي بو سليمان
Toni Gergy Bou Sleiman	Ministry of Telecommunication	وزارة الاتصالات	طوني جرجي بو سليمان

Name	Company / Position	المؤسسية	الاسم
Maroun Houbaika	Mukhtar – Al-Midan	مختار الميدان	مارون حبيقة
Maroun Abou Samra Al- Khoury	Vice head of Municipality – Al- Midan	نائب رئيس البلدية – الميدان	مارون ابو سمرا الخوري
Shafic Boulos	Mukhtar Bisri	مختار بسري	شفيق بولس
Priest Peter Al-Khawand	Bisri Priest	خادم رعايا	الخوري بيتر الخوند
Chafic Eid	Mukhtar - Bisri	مختار خربة بسري	شفيق عيد
Engineer Marwan Amine	Ministry of Public Works	وزارة الاشغال العامة	المهندس مروان امين
Student Eid Khatar	Sagesse School	مدرسة الحكمة	التلميذ عيد خطار
Jihad Khatar	Employee / Owner Kherbet Bisri	موظف – ملاك خربة بسري	جهاد خطار
Chaker Sinan	Owner – Al-Midan	ملاك بلدة الميدان	شاکر سنان
Marie Dominic Awad Farhat	Owner – Marj Bisri – Al-Midan	ملكة في مرج بسري - الميدان	ماري دومينيك عواد فرحات
Krazella Awad Chebat	Owner – Marj Bisri	ملاكة في مرج بسري	كرازييلا عواد شباط
Nazira Awad Sabagha	Owner – Marj Bisri – Al-Midan	ملاكة في مرج بسري - الميدان	نظيرة عواد صباغة
Jean Houbaika	Owner – Aamatour – Al-Midan	مالك – عماطور - الميدان	جان حبيقة
Youssef Chaker Sinan	Owner – Al Midan	مالك – الميدان	يوسف شاكر سنان
Louis Afif	Owned by Deir Al-Mukhales	ملك دير المخلص – بحنين	الاب لويس عفيف
Henry Al Sayegh	Investor - Deir Dhanin	مستثمر عقارات دیر بحنین	هنري الصابغ
Youssef Boutros Al Ajeil	Owner – Aamatour and Bhanin	مالك في عماطور وبحنين	يوسف بطرس العجيل
Tanous Boutros Al Ajeil	Owner Aray	مالك في عاراي	طانوس بطرس العجيل
Wafaa Maarouf Saad	Owner – Marj Bisri	مالكة في مرج بسري	وفاء معروف سعد
Adel Salim Al Kadi	Owner – Marj Bisri	مالك في مرج بسري	عادل سليم القاضي
Antoine Wehbeh	Owner / Mukhtar	مالك ومختار	انطوان وهبة
Ghada Gerges Harb	Owner – Aamatour	مالكة – عماطور	غادة جرجس حرب
Elie Charbel Awad	Owner – Al-Midan	مالك – الميدان	ايلي شربل عواد
Maroun Sleiman Karam	Owner – Aamatou, Bkasin, AL- Ghabatiyeh	مالك عاماطور – بكاسين – الغباطية	مارون سليمان كرم
Elias George Assaf	Owner – Bchary	مالك بشري	الياس جورج عساف
Asaad Btaich			اسعد بطیش
George Nadim Abou Samra	Owner – Mazraat Al-Daher	مالك في مزرعة الضهر	جورج نديم ابو سمرا
Chadi Akel	Owner	مالك	شادي عقل

Name	Company / Position	المؤسسية	الاسم
Lawyer Charbel Gerges Harfouch	Owner	مالك	المحامي شربل جرجس حرفوش
Remon Habib Abou Samra	Owner – Al-Harf	ملاك - الحرف	ريمون حبيب ابو سمرا
Wissam Akel	Owner – Al Harf, Al-Midan	مالك (الحرف – الميدان)	وسام عقل
Najib Akel	Owner – Al Harf, Al-Midan	مالك (الحرف – الميدان)	نجيب عقل
Maroun Akel	Owner – Al Harf, Al-Midan	مالك (الحرف – الميدان)	مارون عقل



**Consultation Session underway in Bisri Church Hall** 

26 April 2014

# Summary of issues raised at Bisri Session

and Client Responses		
Sleiman Bou Seiman	Response	
I am against the project especially that people live from this land and educated their children from it.	The Purpose of the Public Consultations is to convey PAPs concerns to the Project Proponent and to voice their ideas. You comment is noted.	
I am vehemently opposed to the project.		
George Nadim Abou Samra	Response	
Landowner	kesponse	
What were the feedbacks of other public consultations and is still the possibility to stop the project?	Opinion is variable. The Purpose of the Public Consultations is to convey PAPs concerns to the Project Proponent and to voice their ideas.	
Charbel Harfouche Lawyer	Response	
Building the dam is not considered to be fair for people living from this land (especially that many of the people living	For persons who are directly and significantly affected by the project, there is provision to at least restore, their incomes or livelihoods.	
in the area are poor and overcame many wars thus need this land for survival).	Where land acquisition is extensive, affects a person's means of livelihood, or requires the physical relocation of households, additional assistance will be made available.	
Create a company of shares as the best solution for fairness in compensation- creation of a joint-stock company, like Solidere, whereby landowners are given shares in the company capital and funding parties given shares based on their financial contributions. Fairness predicates the participation of landowners by holding company stock, collecting dividends and trading on the stock exchange.	This idea for a joint-stock company may have merit but encompasses a range of legal issues beyond the scope of the present ESIA and RAP. Your comment is noted and has been passed to the project proponent for further consideration.	
Adel Salim Al Kadi	Response	
Provide yearly compensation for all farmers in the affected area.	All surrounding villages in Chouf and Jezzine will benefit from improved infrastructure such as	
Create an agenda for improving and enhancing the Jezzine/Chouf area instead of supplying Greater Beirut.	sanitation and from opportunities provided by future development. A Benefit Sharing programme will be established to fund those projects in the surrounding villages.	
Create an organization to protect the dam and water quality.	The dam will be designed with a degree of earthquake projection and an Emergency Action Plan will be put in place. Water quality monitoring will be routine throughout dam operation will improve the quality of inflowing streams.	

# and Client Responses

.....

The study did not stipulate payment of	An Environmental and Social advisory panel will be
annual compensation for developing the	appointed to provide independent review of, and
area around the dam	guidance on, the treatment of environmental and
The study did not stipulate the creation of a body to monitor the protection of the dam from pollution and preservation of fishery resources.	social issues associated with planning, design, construction and operation of Bisri dam and reservoir from the date of their appointment to a period expected to be not less than 3 years into dam operation.

Jamil Jebran	Response
Landowner	Kesponse
I: Seismic Risk	Protection against seismic
The planned dam is to be constructed over the Room fault line and an "earthquake of high magnitude" is expected.	effects have been incorporated into dam design to the maximum it
Certain historical literature and ancestral accounts passed down through generations tell of a strong earthquake that occurred in the mid-6th century (probably the year 556) which resulted in a massive collapse that blocked the riverbed and prevented the flow of water for fourteen months, thus creating the fertile, sedimentary Bisri plain irrigated by the river and the springs issuing from its banks.	is possible. Dam Breach modelling and inundation analysis have been undertaken by the dam designer. This work includes an Emergency Action Plan. The detailed
The villages of Mazraat Al-Mathaneh and Khirbit Bisri were built on the debris left by the aforementioned earthquake. Any flash flood that leads to the dam collapsing will have as a consequence the destruction of the greatest part of the two villages and may carry them away entirely.	design of the dam has been reviewed by an international panel of experts on dam safety that has examined the issue of seismic risk in detail.
A flood occurred in the early seventies due to abundant, late rainfall. It caused considerable destruction on the outskirts of Mazraat Al-Mathaneh and mudslides that buried Al-Awali power plant (Boulos Arqash plant).	
The dangers created by the collapse of the dam due to an earthquake are not limited to the volume of water rushing down suddenly. One must consider the soil, rocks and trees that will be carried by the sudden onslaught, which will raise the water level even further. The riverbed would be too narrow to hold it all in and the banks would collapse. This increases the risk that the villages of Kherbet Bisri and Mazraat Al-Mathaneh will be carried away, given that, as we mentioned earlier, they stand on the debris left by the earthquake in ancient times, and will surely destroy the two power plants located along the riverbed, downstream from the dam.	
The explanations offered by the engineer responsible for designing the dam and its earthquake resistance were somewhat reassuring.	
Early warning and population evacuation plans in the event of a collapse, however, were vague. Indeed, the Lebanese State lacks an adequately equipped service or facility to handle natural disaster management. Moreover, the measures established in the study for the maintenance of the dam were merely theoretical.	

# II: Archeological Monuments

There are visible archeological monuments along the banks of the river, from its source to Moltaka Al-Nahrayn, including: the Eshmun Temple; Abu Al-Hisn Fort (probably a remnant from the Crusades) located on a hill in the riverbed, and a stone bridge standing nearby, opposite Deir Al-Mukhales; a historical mill in the village of Kherbet Bisri, which was recently classified by virtue of a decree; the Church of Our Lady of Bisri; the Mar Moussa Church; the convent of St. Sofia; an old Roman temple and historical bridge at Moltaka Al-Nahrayn.

The area, from the village of Kherbet Bisri to Moltaka Al-Nahrayn, is certainly the site of buried archeological monuments because the Bisri plain was densely populated before and after the earthquake of old. This is evidenced by the visible vestiges of religious monuments (the temple at Moltaka Al-Nahrayn) and is further corroborated by the tales of senior members of the community who say that people from the coast would come to the temple in horsedrawn carriages by way of a path adjacent to the riverbed.

The DGA will execute and archaeological rescue plan in accordance with their responsibilities under Lebanese law.

Heritage preservation, as distinct from archaeological rescue, will be implemented to relocate Mar Moussa Church, St. Sophia's Monastery and similar structures throughout the valley.

# **III:** Expropriation

Expropriation is, of course, subject to the law. Nevertheless, some comments are necessary on the conducted study that will constitute the actual basis for the expropriation decree.

- Valuation of the land based on its distance from or proximity to the river is not sufficient to establish its value. The type of land (flat or steep), type of soil (fertile sedimentary, sandy or rocky), whether the land is irrigated or not, and the type of crops actually cultivated on it are all factors that should be taken into account to determine its value. Therefore, the stipulated prices are far below the real value of a flat, sedimentary, fertile, irrigated, cultivated citrus orchard. Furthermore, the prices stipulated for equipment are lower than their actual cost.
- Compensation is due to resident and non-resident landowners and covers the land, tenancy, built structures, trees, crops, etc. However, if there is proof of sharecropping, investment or similar contracts, the content of such contracts should be examined to apportion compensation accordingly.
- Compensation should be made in cash exclusive of any other previous payment mode (payment in treasury bonds). The study does not state whether the money for compensating expropriation is available or not. This is a cause for concern among rightful beneficiaries, especially given that it has been years since a budget was ratified in Lebanon.
- No matter how fair the compensation, forcibly taking a property by expropriation, in particular lands which are mostly inherited, involves not only considerations of material gain but sentimental value that should be taken into account.

Allowing landowners to uproot or cut down trees, uninstall equipment and perhaps transferring soil, all within a certain period (e.g. 6 months) from the date on which the Expropriation Commission's decision is issued, may alleviate the sentimental damage. The compensation rates provided are indicative based on existing market prices and the actual levels of compensation will be determined by the Expropriation Commission on the basis of land and asset inspections and evaluations.

One of the key tasks of the Commission is to examine all claims relating to contracts, agreements, bills and other documents. Share cropping agreements will certainly be accepted for consideration.

The ESIA has identified the presence of archaeological remains and cultural heritage and there will be a programme of rescue archaeology and heritage relocation prior to filling the reservoir in order to preserve their cultural heritage and any other meaningful asset to the local people memory.

Landowners will be allowed to remove whatever assets they wish to retain, including plants and soil without affecting compensation payments.

# IV: Post-Construction

In addition to seismic risk, climate and overall environmental changes will have a considerable impact, least of all the rise in humidity, insects and diseases resulting from stagnant water and the discharge of wastewater, especially given that the towns and villages along the riverbanks lack sewage networks and treatment plants.

Growing tourism due to the dam and lake will create tremendous human, health, pollution, noise and other pressures on an environment that used to be rural, quiet and wholesome. The environment will lose its characteristics and will change forever.

We are not entirely confident that the various State services (Directorate-General of Urban Planning and other such) will take measures to ensure proper management of the land surrounding the dam and lake. We would prefer for the Council for Development and Reconstruction to contact the competent administrations to develop as of the present a comprehensive management plan that would enter into effect upon the issuance of the expropriation decree or, at least, before the land take decision. The same applies for studies on the flow of water downstream from the dam, allocation of water for land irrigation, forestation and other plans on distributing the benefits of the project. These should be ready and disseminated to the community by land take. A sole management should be created for the dam, lake and basin as a whole. Local committees should take part in this management. Dividing responsibilities among State administrations, especially under the current situation, will result in no accountability, failure to implement the set plans, neglect of maintenance and undermining the natural, environmental and community resources, and perhaps the collapse of the dam, even without the contribution of an earthquake.

The ESIA identifies a wide range of potential environmental and social impacts, and proposes measures to avoid mitigate or manage each during both the period of construction and subsequent operations. Extensive environmental quality monitoring and reporting is proposed to ensure the adequacy of these measures.

The ESIA Consultant has recommended the development of a Master Plan for the Development of the Bisri Lake Shoreline and Surrounding Areas.

Maroun Hobeika Mukhtar	Response	
Will there be compensation for the sand quarries?	Yes. Compensation for those plots to be expropriated will include consideration of any and all commercial activities undertaken.	
The town of Al-Midan (Jezzine Caza) lacks a sewer network. A study was previously conducted by the Ministry of Energy and Water, but has not been implemented yet.	In order to protect water quality in Bisri reservoir it is intended to fast-track the installation of sewerage and sewage treatment across all villages within the catchment.	
There are sewer projects in several towns and area, but no treatment plants; mostly, sewage is discharged into the Bisri River.		
A public road project connecting Al-Midan to the town of Bisri has been studied and planned, and a Presidential decree issued in its regard. The road is 6 kilometers	The needs for new roads will be a major element of the proposed Master Plan for the development of the upper catchment area.	

long and its established width is 12 meters. The road is highly vital; it connects Jezzine and the upper South to Marj Bisri. The project should be carried out to connect and facilitate access from and to Marj Bisri through Deir Al- Mkhaless, Joun and the coastal highway to the capital city of Beirut. The road will not be blocked by snow during the winter. It facilitates summer and winter travel to the coastal highway and is shorter than the Room – Saida road and the Beirut main road by 30 kilometers.	
George Nadim Abou Samra Landowner – Mazraat Al-Daher	Response
The project is inequitable; a different location should be sought for the project.	The objective of public consultation is to note the comments and concerns of the affected population and to take these views into account.
Marie Dominique Awad Farhat Landowner – Marj Bisri – Al-Midan	Response
We request that compensation per square meter be reconsidered because it is very low.	The compensation rates provided are indicative based on existing market prices and the actual levels of compensation will be determined by the Expropriation Commission on the basis of land and asset inspections and evaluations.
We request that the dam be kept clean, i.e. that dedicated infrastructure be created in neighboring towns.	BMLWE shall maintain the dam the reservoir shoreline and operational monitoring.
We also request that the surrounding area be well maintained in terms of planting fruit and natural tree cover.	
Is it possible to build ponds instead of a dam since it will be constructed on an earthquake prone site?	A series of ponds would not offer the storage potential of a dam and hence fail to satisfy the demand for water that has to be served.
Shafic Boulos Mushtar, Bisri	Response
Deteriorating water quality and sewerage	Sewerage schemes will be executed in all villages discharging into the Bisri valley. Monitoring of water quality will be undertaken throughout dam operation.
Lack of oxygen	Dam design provides for multi-level releases to allow for deeper water to be circulated and oxygen levels maintained.
Discharge of mineral water; manganese, iron, sulphur, arsenic, phosphorus, ammonia, etc.	It is assumed the questioner refers to the potential for water pollution. Water pollution studies have previously been undertaken and water quality

	monitoring will extend throughout the period of dam operation. Current water quality is such that it can be rendered suitable for public consumption with conventional treatment, i.e. without special treatment.
Testing showed traces of organophosphate pesticides – Lindane and Dieldrin – the use of which is internationally prohibited	The project will fund a programme administered by MOE to monitor water quality and find and curtail any remaining sources of any potentially polluting substances.
Rise in diseases and multiplication of mosquitoes	The proliferation of mosquitoes is a potential threat to any standing water body. Mitigation is primarily achieved through efficient design that does not allow high water levels to overtop reservoir sides, and yet permits efficient shoreline drainage, both aimed at reducing mosquitos breeding sites. Bankside vegetation will be managed.
Odors and impact on the environment	Odour currently arises in the vicinity of sewage discharge into the river from surrounding villages. CDR's proposals for fast-tracking the execution of sewerage schemes in all catchment villages will prevent this type of odour in the future.
Salinity downstream from the dam will rise and negatively impact agriculture and the population – insects will increase	Compensatory discharges from the dam will be sufficient to maintain existing irrigation efficiency and prevailing ecological conditions.
Rise in seismic risk; what will happen to the community living downstream from 125 million cubic meters of water? What measures will be taken to reduce	Dam Safety Plans have been formulated based on Dam Breach modelling and inundation analysis undertaken by the dam designer. The dam breach report includes an Emergency Action Plan with
these risks?	details of implementation.
Document prepared by Lawyer at the end of the Session and signed on behalf of 25 landowners	Response
We propose that a law on the	
construction of the Bisri dam be issued via a joint-stock company whereby landowners obtain their compensations and entitlements based on shares in the proposed company, allowing them to collect dividends and trade the stock exchange to protect their rights and as fair distribution of entitlements resulting from the project.	This idea for a joint-stock company may have merit but encompasses a range of legal issues beyond the scope of the present ESIA and RAP. Your comment is noted and has been passed to the project proponent for further consideration.
construction of the Bisri dam be issued via a joint-stock company whereby landowners obtain their compensations and entitlements based on shares in the proposed company, allowing them to collect dividends and trade the stock exchange to protect their rights and as fair distribution of entitlements resulting	but encompasses a range of legal issues beyond the scope of the present ESIA and RAP. Your comment is noted and has been passed to the project

community and future generations, given that the area has been underserved since before independence. One should take into account the chronic state of deprivation and the need to revive the area but not at the expense of the local community by giving them the lowest compensations possible through the traditional approach; rather, the community should be allowed to share in the considerable profits that the State and the administration stand to make off of their land which is proposed for expropriation in exchange for minimal return.	<ul> <li>World Bank Operating policy OP 4.12, both of which are described in the RAP, which when approved will be disclosed publically.</li> <li>The compensation rates provided are indicative based on existing market prices and the actual levels of compensation will be determined by the Expropriation Commission on the basis of land and asset inspections and evaluations.</li> <li>All surrounding villages in Chouf and Jezzine will benefit from improved infrastructure such as sanitation and from opportunities provided by future development. A Benefit Sharing programme will be established to fund those projects in the surrounding villages.</li> </ul>
The Jezzine community, particularly the landowners here present, wishes success to the endeavor to create the Bisri dam construction company by virtue of a law that stipulates the establishment of such a company, without full objection to the currently proposed mechanism.	This idea for a company may have merit but encompasses a range of legal issues beyond the scope of the present ESIA and RAP. Your comment is noted and has been passed to the project proponent for further consideration.
Shafiq Eid Mukhtar, Kherbet Bisri	Response
The appended map does not allow us to identify in detail the expropriations and projects downstream from the dam where our village is located. We ask to be provided with a detailed map showing the number of each property affected by expropriation.	Larger scale maps on which it is possible to identify individual plots and their numbers were displayed at the public consultation sessions. Copies of these maps for public reference have been given to the municipalities where consultation sessions were held. The expropriation map is also available at CDR website: www.cdr.gov.lb
On the outskirts of our village, or perhaps within the scope or in the vicinity of expropriations, is located a historical mill that was recently classified as an archeological site (please find attached a copy of the classification decree). No reference was made in this regard in the executive summary. Please clarify.	The ESIA/RAP Consultant has reported the presence of the mill to the consultant preparing the Expropriation File. So far as we are aware the transmission pipeline corridor is some 50 m from the mill. In any case, all lands and assets will be inspected prior to the deliberations of the Expropriation Commission.
Valuation of land based on its proximity to the river is not a reasonable or scientific method for establishing land price. The type of soil, the type of land, whether irrigated or not, etc. should constitute the criteria adopted in determining the sum paid for	The rates given are indicative based market prices for the purpose of estimating RAP budgets. It will be the responsibility of the Expropriation Commission to set the fair and appropriate values of land based on site inspection.

It is well known that the site where the Bisri dam will be built is a high-seismicrisk zone. The construction of the dam will increase the risk multifold. The executive summary merely confirmed the rise in seismic risk - which is expected and its great potential magnitude, and simply mentioned general guidelines on protection against the consequences of earthquakes which will inevitably worsen if the dam were to collapse as a result. This threatens the very existence of our village and may lead to the village being destroyed and carried away, for the precise reason that it is built on the debris left by past earthquakes which are said to have occurred in the mid-6th century.

Therefore, we should be informed of the practical measures that you will take to prevent the collapse of the dam in the event of an earthquake and the population safety, prevention and rescue procedures in case the dam collapses. At present and for the foreseeable future, the State does not have any qualified service or staff for rapid intervention in the event of natural disasters.

Whatever the adopted methods and established plans, we will have, after the dam is constructed, to live in our village in constant fear and concern about the occurrence of a disaster that is prone to wipe out our village and, perhaps, its residents, too. Dam Safety Plans have been formulated based on Dam Breach modelling and inundation analysis undertaken by the dam designer. The dam breach report includes an Emergency Action Plan with details of implementation.

# Session 4: Mazraat El Dahr

# 26 April 2014

# مشروع "زيادة تغذية منطقة بيروت الكبرى بمياه الشرب"

إستشارات العامة – المكان: باللي مزرعه اللي الزمان: ٢٦ / ٤ / ٤٠٠> جدول الحضور

البريد الإلتروني	الهاتف	المؤسسية	الإسم	-
	01-863533	ale vin 1's	1, 5, 5, 0, 1)	1
Chaline . m. eic/ a holm	inil- 60 01-297858	all mail	we ap ( )	2
	70/270140	1 1 1	me Cilo	3
	03/301634		us ere ist	4
	03/297858		ucose a upli-	5
	03/140699		lie	6
	03/998836		The all	7
	03/500949		me cill	8
	70/845289		us place sul	9
Fredette		(addication	- uc cu b	10
	- /	- jelacis-		11
				12
				13
				14
				15
				16
				17
				18
				19
				20

Name	Company / Position	المؤسسة	الاسم
Elias Al-Haddad	Dar Al-Handasah Taleb	دار الهندسة طالب	الياس الحداد
Chahine Naim Eid	Vice Head of Municipality	نائب رئيس البلدية	شاہین نعیم عید
Safi Eid			صافي عيد
Asaad Wadia Eid			اسعد وديع عيد
Fadi Eid			فادي عيد
Charbel Eid			شربل عید
Chadi Eid			شادي عيد
Chadi Isam Eid			شادي عصام عيد
Hasib Eid	Head of Municipality – Mazraat Al-Daher	رئيس البلدية – مزرعة الضهر	حسيب عيد



Consultation Session underway in Mazraat El Dahr Municipality

# 26 April 2014

# Summary of issues raised at Mazra'at El Dahr Session

and Chefft Responses		
Chahine Naim Eid	Response	
Vice Head of Municipality		
Wonders whether there is enough time to invest in snail farming before the Expropriation Decree.	The Project Proponent formally adopts a project cut- off date after which persons settling in the project area or initiating improvements to property may not be considered eligible for compensation or other assistance. For Bisri, the cut-off date is 20 March 2014.	
The Bisri dam project should not only supply Greater Beirut with water but also Bisri.	All surrounding villages in Chouf and Jezzine will benefit from improved infrastructure such as sanitation and from the economic opportunities provided by future development. Also, a Benefit Sharing programme will be established to fund those projects in the surrounding villages.	
A modern economic feasibility study undertaken for the construction of a farm on the land located within the scope of the project reveals an annual income of USD 4,500-5,000 for 1000 sqm of land, i.e. a minimum USD 45,000-50,000 in income per year for 10,000 sqm. We will begin construction within a month of the present date. Therefore, we find that the compensation schedule is unfair and should be reconsidered to set the prices based on the productive value of the land, which has always constituted the livelihood of the community of Mazraat Al-Dahr. I hereby propose that the project be reexamined to take into account the value of the agricultural land which, no matter how high the compensation and no matter its value, will remain, as the heritage of our ancestors, priceless, because it was the reason why they resisted in the face of adversity and was the source of their livelihood throughout their lives. We will today be economically and morally affected and no amount of money can compensate for the land that we love and which we have farmed and cultivated.	The rates given are indicative based on the existing market prices for the purpose of estimating RAP budgets. It will be the responsibility of the Expropriation Commission to set the fair and appropriate values of land based on site inspection.	

# and Client Responses

hope that it does not end up depriving Lebanese Law and the provisions of World Bank	our children of an indispensable and	Operating policy OP 4.12, both of which are described in the RAP, which when approved will be disclosed
--	--------------------------------------	--

Asaad Nadia Eid	Response
Some people are wondering whether compensation will apply for Bisri citizens.	Those loosing land or other assets, or whose livelihood is affected by the project will be eligible for compensation as identified in the RAP.
	Compensation will be undertaken according to Lebanese Law and the provisions of World Bank Operating policy OP 4.12, both of which are described in the RAP, which when approved will be disclosed publically.
Suggest employing locals in operating the future dam.	Construction contractors are encouraged to prioritise the employment of those residing within the project area.
Hasib Eid	
Head, Municipality–Mazraat Al- Daher	Response
It is important to make sure the relocation of the church will involve Mazraat el Dahr citizens.	The relocation of Mar Moussa Church has been discussed with the Diocese of Saida which in turn has discussed the issue with the municipality. The
People along with the municipality should have their say in moving the church.	relocation was also discussed during public consultation in the Municipality, whereby the 4 proposed locations have been discussed and the best option recommended based on a multi-criteria analysis.
Asaad Wadia Eid	Response
I am currently conducting a study for an agricultural and farming project on the property that I own in Sabil Bisri, which will be implemented in June 2014. Is the date set in the study, 20 March 2014, a dividing point between the currently expected compensation and the amount I will incur in the future – which will amount to a considerable difference?	20 March 2014 is the cut-off date currently established by CDR after which persons settling in the project area or initiating improvements to property may not be considered eligible for compensation or other assistance. It is possible this date will change, but at the present time this cannot be confirmed.
What is the benefit to the town of Mazraat Al-Dahr in terms of irrigation, electricity or other such?	While surrounding towns and villages will not receive water or electricity directly from the dam, they will benefit from improved infrastructure such as sanitation and from the economic opportunities provided by future development. Also, a Benefit Sharing programme will be established to fund projects such as renewable energy and community facilities throughout surrounding villages.

**PowerPoint Presentation** 

# المقتمون المقتمون

كما حصر للجابة عن استنتم: **الذكتور سهيل سرور -** الذي سيقوم بدور رئيس الجلسة **الذكتور جون دايفي -** قائد فريق تقييم الاثر البيني والاجتماعي

ا**لمُتَدِ عاصم فيداوي-** مدير مشروع *زيادة تغذية منطقة بيروت الكبرى بالميا*ه لدى مجلس الإنماء والإعمار.



der al-handasah

Objectives of this session

der al-handesah	مشروع زيادة تغذية ملطفة بيروت الكبرى يالمياه دراسة تقييم الأكر النيلي والإجلماعي		🏔 🔕 🏔
Outline			العتاوين
	الرمنيع العالى لامنانات البياء		نتائج تقييم الأثر البيني والإجتماعي
	ممالجة مشكلة شخ المباء على المدى النسبير والمتربسط		
	معالجة مشكلة شخ المواه على المدى البعود		
	مراحل المشروع		
	موقع المشروع		
	ىىد يىبرى		
	الإستخدام الحالى للأراطني		
	إعتبارات خاصئة		
	المشاورات والأراسات المتغميمية		
	الأثار المتوقمة والإجراءات للأخفيف منها		
	تمعنيم هواك المشتروع		
	متطلبات مزاقبة الجودة البيائية	_	
	استشارات العائمة		
	المسح الإجتماعي الإقتصبادي		خطة إعادة الإسكان
	منبع المقارات و المساحات المتأثرة		
	ألية التعويضات ومستحانها		
	ألبة الإستملاك وإعادة الإسكان		
	المراحل الزمنية		
	مؤشر اللعريجنات المادية		
	إنقاذ المواقع الأكرية		4

عرض ملخص عن <b>نتائج تقييم الأثر البيني والإجتماعي</b> للمشروع وفقاً للمرسوم رقم ٨٦٣٣ الصادر من وزارة البينة (ف ٢٠١٢)، وقانون البينة رقم ؟؟؟.	٠
عرض ملنّص عن ا <b>لعقرات الخاضعة للإستملاك وشرح عمليّة دفع التّعويضات</b> للأشداص المعنيّين.	٠
<b>الحصول على تطيقاتكم و</b> آرا <b>نكم</b> بشأن المشروع، <b>وتسجيل إقتراحاتكم</b> لأخذها بعين الإعتبار في المراحل النّهاتيّة للتراسة.	•

عرض ملخّص عن المستجدّات الأخيرة للمشروع.

Ø.

4

.....

أهداف النَّدوة أهداف النَّدوة اليوم هي:

🏯 🗕	مشروع زيادة تغنية ملطقة بيروت الكيرى بالمياه دراسة تغزيم الإكثر أنبلى والإجتماعي	er el-handesah
عالجةً مشكلة شخّ النهاد فل المدى اليعيد	Vater Stress	ddressing V ong-term)
لمعالجة مشكلة شح المياه على	<b>المدى اليعيد</b> ، أوكل الى مجلس الانماء والاعه	مار وبالتعاون مع
وزارة الطاقة والمياه ومؤسس	، مياه بيروت وجبل لبنان، مشروع: <b>"زيادة</b> ا	تغذية منطقة
بيروت الكبرى بالمياه" AP	GBW	
أهداف المشروع هي:		
▲ تدفير الدراء مل المدي ال	بيد <b>لمنطقة بيروت الكبرى</b> .	
• تومير المياه على المدى ال		

der sichandeseh	مشروع زيادة تغذية ملطقة بيروت الكيرى يالمياه دراسة تغييم الأثر البيلي والإجتماعي	<u></u>	۲	æ
Present Water	Supply Situation	دات المياه	الحالي لامدا	الوضع
	المتوفرة سنوياً لتلبية احتياجات المواطنين.	<ul> <li>ن في كمية المياه</li> </ul>	لبنان من <b>نقص</b>	ہ یعاني
ع ان يصل العدد الي ٢,٣	نان في العام ٢٠١٠ بـ ١ <b>٫٩مليون</b> ومن المتوق	ت الكبري وجبل لب	. سکان بیرو	ہ اتر عد

- مليون بحلول العام ٢٠٣٥. • حاليًا يتلقى سكان بيروت الكبرى المياد من جعيًا عبر محطات المعالجة في ضبية، وآبار النامور، وهذة مصادر
- التورية. التورية: محمد المراجع ا
- و ولكن الإهدادات غير كفية بحيث تنتفى بعض الاسر المياد لأقل من ٣ ساعات يومياً خلال فصل الصّيف في منطقة بيروت الكبرى.
  - لذلك يلجأ العديد من الأسر الى مصادر بديلة:

() الأبار الإيترازية والتي أصبحت تستخدم بشكل مفرط وغانياً ما تكون غير قانونية وذلت جودة مئرذية. (ب) شراء العياد العقولة بالصهاريج العاندة للنطاع الخاص، منها ما هو غير صداح للشرب (ج) مياه الشرب العقيقة ذلت الكلفة العالية ومنها ما لا تعظى بتراخيص من وزارة الصحة.

۲۰۲۵ ۲۰۲۵ العوز الداني الواجب تغطيته (مليون م\*) 205 155 195 المسر، مرازنة مياه اشفة التي اصليم ارزارة الطقة براميراه لمنطقة بيرين الثيرين التاريخ المسلح بين ۱۱ ۲۰۰

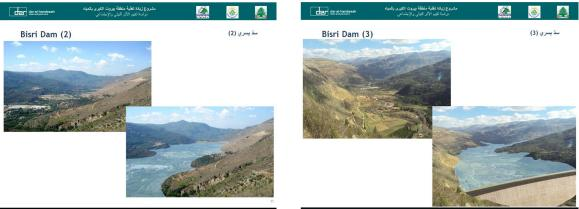
<u>\*</u>

der al-handasah	مشروع زيادة تظية ملطقة بيروت الثيرى بالمياه دراسة تقييم الأثر البيلى والإجتماعي		۲	<u></u>
Phases of the	e project	8	حل المشروع	مرا
	تَالية:	وع الى المراحل ال	مهام المشرر	تتقسم
	ىات استشاريّة لتحديد نطاق المشروع (٢٠١٢) ا			
	جعة تقنيّة، بينيّة، اجتماعيّة، واقتصاديّة للبدائل	مرا		
	دراسة تحليليّة للبدائل ب			
	تحديد الخيار الأولوي للمشروع القيام بمسح إجتماعي			
	القيام بمسح إجتماعي ودَة تقييم الأثر البيئي والإجتماعي للموقع من	u de la		
	اً خطَّةٌ إدارة بيئيَّةُ ومُسُودَة خطَةً إعادة الإسكان •			
عايمة (۲۰۱۳)	اقشة نتائج تقييم الأثر البيني والإجتماعي مع الـ •	جلسات استشاريّة لم		
	تقييم الأثر البيني والإجتماعي النّهاني وخطّة إعادة الإسكان			
				7



dar al handasah	مشروع زيادة تغذية منطقة ببروت الكبرى بالمياه دراسة تقيم الأثار البيلي والإجتماعي		۲	<u>Å</u>
Project Area	(2)		شروع (۲)	موقع المن
يق الندّ المقرع. وفي الندّ المقرع	من المن المن المن المن المن المن المن ال	جری النبر النبر	-	

dar al-handasah	مشروع ثريادة لغلايه ملطقه بيروت الكبرى بالمياه دراسة تقييم الأثر البيلي والإجتماعي	· 🏔 🔕 🛔
Bisri Dam (1)		سدَ يسري (1)
حجم التَشْغَلِ الطَّبِيعي: ١٢٥ والنَّذَ ٢٤؟ هكتاراً عند الإستىلاك بما تتضمّن خطوط على بعد ٥٠٠ متراً من البحيرة ين هم بالإجمال عمّال موستون	ليون م؟ السرة الحارة السرة الحارة الترب قرية هي وجود عند تليل التجرية ولا وجر التجرية ولا وجر	







der al-handesah	دراسة تقييم الأثر البيلي والإجلماعي		۲	美
Land use(1)		للأراضي (1)	نخدام الحالي	الإسن
Legend New Part and Baskstork Vegetation Open FastErlaw Open Lad Promotion Programme Baskstork Vegetation Programme Baskstork Vegetation Discourses Disc	مور کلو یعدله میں زران فرار ایری دویت غیر دولت میں میں زواند میں زواند			
Ţ	CONTRACT OF	کی		

ة تغذية منطقة بيروت الكبرى بالمياه تليم الأثر البيلي والاجتماعي

der al-handasah

Land use(")

🏩 📀 🍂	dar al-handasah	مشروع زيادة نظية ملطقة بيروت الكبرى بالمياه دراسة تقييم الأثر النبلي والإجتماعي		۲	æ
الإستخدام الحالي للأراضي (٣)	Special Consid	erations		ات خاصَة	اعتبار
	ساسيّة لأرض الموقع	عليها الأخذ بعين الإعتبار المعطيات الأ		ر اسة هندسبً لخّص بالتال	
		ت بعين الإعتبار في التّصاميم الهندسيّة			
		جر أسقل السدّ		المياہ السّط ت المياہ في	
The man			و الثَّقافي	ث التّاريخي	🗖 الإرد
The state of the s			الحيواني	ع النّباتي وا	🗖 التَّنوَ
			ي	<i>بير الأرا</i> ض	🗖 تحض

النَّموَ المستحثَ جراء بناء السَّدَ



l-handasah <sup>dpertners</sup>	مشروع زيادة تغلية منطقة بيروت الكيرى بالمياه دراسة تقيم الأثر البيلى والإجتماعي	۲	æ

*إعتبارات خاصة* تدفَقات المياه اسفل السدّ

Special Considerations Downstream Abstractions

# سوف تؤمِّن تدفَّقات المياه من البحيرة الى منطقة أسفل السدّ التَّالي:

وقبر المياه اللَّازمة للاستخدامات المطلوبة أسفل السد (كالرّيّ بالترجة الأولى، بالإضافة الى استعمالات اخرى).

الحفاظ على التّنوع البيولوجي والموانل الطنيعيّة. وقد تمّ تصميم السّدّ للسّماح لمتطلّبات التُدفق البيئي وفقاً للممارسات الفضلى للمعايير الدوليّة.

وقد تم إدراج هذه التّدفقات البيئيّة في إجراءات تشغيل السدّ.

dar al-handasah Mair and partners	مشروع زيادة نغنية منطقة بيروت الكيرى بالمياه دراسة نقيم الأثر النيلى والإجتماعي	<u>k</u> 🛞
Special Consid Water Quality		اعتبارات خاصّة جودة المياه السَطحيّة
	ن الین الین پة	تم أخذ عينات على طول نهر بسري و جون وأماكن مختلفة على مدار أكثر م بمين أماكن مختلفة على مدار أكثر م وقد تمت دراسة تنائج هذه العيّنات الم أكد الخبراء من يماتية معالجة المياه المرّب أكد الخبراء من الماتية معالجة المياه المرّب محملة الوردانية لمعالجة المياه . وتشمل هذه المحملة الإندازة البينية والإجتماع وتشامل خلمة الإدارة البينية والإجتماع رصد دوري لنوعية المياه في البحيرة

ولعد توري موعيد المياه في الجيره.
على أن يقوم مجلس الإنماء والإعمار بإعداد مخطط توجيهي يعنى بإدارة المياه المبتدلة للقرى الواقعة في الحوض الأعلى.



كنيسة مار موسى



تمَّ القِبَام بعد من المشاورات والدَّراسات مع الأَحْصَّاتَيَيْن خلال تَحضير تقييم الأثر البيَّني والاجتماعي وخطَّة إعادة الإسكان:

مسح میدانی عام

٥ مسح ميداني يعنى بالموارد الماذية والثقافية لقد تمت عمليات تفتيش في الموقع و عُقدت استشارات مع المديرية العامة للأثار.

- مسح إيكولوجي تمهيدي ومفصّل
  - مسح إجتماعي أول ونهائي
- إستشارات مع أبرشية صيدا فيما يختص بكنيسة مار موسى
- dar al-handasah <u>A</u> . 鑫 Potential Impacts & الآثار وإجراءات التَّخفيف منها (٢)

Mitigation Measures (\*)

المسألة	الأثر المحتمل	إجراءات تخفيف الأثار
1	خسارة التّربة الخصبة	نقل التّربة الخصبة من موقع المشروع إلى أراضٍ مجاورة أقلّ خصوبة
الزّراعة	أعمال الريّ في أسفل المدّ	لقد تمّ تصميم المندّ لتأمين إحتياجات المزار عين من مياه الرّيّ بالإضافة إلى كافَة الاستخدامات أسفل المدّ
التَّنوَع الحيويَ والموائل الطَبيعيَة	تضاؤل الموائل المانيَّة	تأمين المدرّجات للأسماك وغيرها من الممرّات وحماية أملكن وضع البيض.



Ø.

4

.**.** 

اعتبارات خاصَة النَّنْوَع النَّباتي والحيواني

der eichendeseh

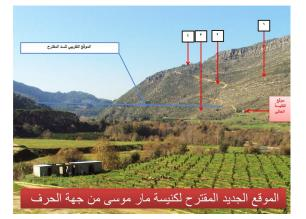
Special Considerations

Ecological Diversity

de	dar al-handasah	وع زيادة نظية منطقة بيروت الكبرى بالمياه دراسة تقييم الأثر البيلي والإجتماعي	<b></b>	٤
	ential Impacts igation Measu		إجراءات التَحْقيف منها (١)	الآثار المحتملة و
	نها هي التّالية:	اجراءات المقترحة للتخفيف م	ملة النَّاتجة عن المشروع والإ	أهمّ الآثار المحت
	ن الأثار	الإجراءات المقترحة للتَخفيف م	الأثر المحتمل	المسألة
	، تبعاً للقوانين اللبنانية	التَّعويض عن استملاك الأراضم	الأرض لبناء المدّ والبحيرة وطرق الوصول	
		وخطة إعادة الإسكان	الأراضي المنتجة	إستملاك العقار ات
	رى	نقل الأثار وحفظها في مواقع أخ	الإرث التّاريخي والثّقافي	
		مراقبة ارتفاع الترسّبات والحفاذ للبحيرة	خسارة في السّعة التّخزينية	التّرسّيات
		تمّ تصميم المدّ وفقاً للمعايير المطل كما وقد تمّ التّدقيق بالتّصاميم الهند، واللّجنة الّتي تعنى بسلامة السد.	خطر الزّلازل	تجميع المياه
	إلى منطقة بيروت الكبرى	تأمين محطَة لمعالجة المياه الوافدة	تردي جودة المياه	



er terstjanderan otential Impact itigation Measu		مد النَّخفيف منها (٣)	کی 💽
	إجراءات تخفيف الأثار	الأثر المحتمل	المسألة
ب المعنية لوضع مخطّط	التنسيق مع وزارة البيئة والأطراف	تلوث البحيرة والبناء العشوائي	
المحاذية لها لتشمل	توجيهي لضفاف البحيرة والمناطق	جرّاء النمو المستحثّ	
شاطات المسموحة حول	إرشادات تتعلق بعمليّات البناء والنّ	271 272 4 411184	
	البحيرة	نشاطات ترفيهية وسياحية	
صّرف الصّحّي في	وضع شبكات ومحطّات لمعالجة ال		إدارة الحوض الماني العلوي
	القرى المجاورة	تردي جودة المياه بسبب	
	خطّة مراقبة نوعيّة المياه	تدفّقات الصّرف الصّحي المنزلي، الصّناعي،	
		والزَراعي في البحيرة	
	إرشاد للمزار عين		





dar al-handasah	مشروع زيادة تغذية منطقة بيروت الكبرى بالمياه دراسة تقييم الأثر البيلي والإحتماعي		۲	Â
Benefit Sharing		وع	فواند المشر	تقاسم

- من أجل تحقيق تندية منصفة لجميع الأشخاص المتنين بالمشروع، بدرس المشروع المكانية انشاء صندوق للمجتمع المحلّي في محيط المنذ والبحيرة انشر فواند المشروع خارج حدود مجموعة مستهلكي إمدادات المياه في بيروت الكبرى.
  - وقد تشمل المشاريع المتوقع تمويلها ما يلي:
    - وضع خطط لإعادة التشجير
       وضع مخطَطات كهرمانية محلَية
       قاعات إجتماعات
  - قاعات اجتماعات تشجيع للشرن والحرف الثقلينية تعمل الشياحة البيتية والمرافق التعلينية وضع مختلطات المائين أو والنسب تشجيع مخلطات الأري في الأسلان العاشة
  - إنّ الآلية التي سيتم إفتراحها تعتمد إلى حدّ كبير على ما أنتم كمستفيدين تريدون أن تحققوا من هذا
- ان موجع مع مرجع مرجع مرجع مع بني مسير على حجو مع مسيوى مرجون فرحو من م إذا كان لديكم أيّة أفكار تعنى بالإطار المؤسّساتي أو نوع المشاريع المقترح تمويلها، يرجى رفعها في وقت لاحق أو الاتصال بنا لمناقشتها بشكل مفصل

der al-handesah	مشروع زيادة نغلية ملطفة بيروت الكبرى بالمياه دراسة تقليم الأثر النيلي والإجتماعي		۲	淾
		 - اكتسبةما	الحديد المقتر	Itanis

### لموقع الجديد المف

		المواقي	المقترحة	
فاصر المقارية	موقع رقم ١	موقع رقم ۲	موقع رقم ٣	موقع رقم ٤
زة الإنحدار	)	۲	٣	£
للللة خلابة	٣	۲	1	٤
يهولة الوصول	١	۲	٣	٤
بهولة إعداد موقع البناء	١	۲	٤	۲
باجة موقع البناء لحيطان دعم	1	٣	۲	٤
رب الموقع من بلدة مزرعة الضّهر	۲	٣	١	٤
حاجة إلى إستملاكات إضافيَّة	٤	£	٤	1
رافر المساحة الكافية لإنشاء منطقة خدمات محيطة	١	٣	۲	£
للامة الموقع ضد أي إنهيار بنيوي للمد	ź	٣	1	٣
بهولة و تكاليف صلية إعادة البناء	١	۲	£	٣
مجبوع	19	77	25	۳۳

der al-handasah	مضروع زيادة نظية ملطنة بيروث الكيرى بالمياه دراسة تقييم الأتر البيلي رالإحتماعي	۲	Å
Public Consulta	ation	ات العامّة	استشار
بطَة إعادة الإسكان على	، استشاري دراسة تقييم الأثر البيني والإجتماعي وذ	التَّالي:	
	لماق الدّراسة في آذار ٢٠١٢ انج الدّراسة في شباط ٢٠١٣		

٢ حيثتي **برنامج الإستشارات العامة الحالي** من قبل استشاري دراسة تقييم الأثر البيني والإجتماعي وخطّة إعادة الإسكان على الذهر القالي:

الحضور المقترح	المكان	الزمان
الأشخاص المتأثّرين بالمشروع	دار عمّاطور	الجمعة ٢٥ نيسان العاشرة صباحاً
الأشخاص المتأثرين بالمشروع	بلديّة مزرعة الشّوف	لجمعة ٢٥ نيسان الثانية من بعد الظهر
الأشخاص المتأثّرين بالمشروع	قاعة الكنيسة في بسري	السبت ٢٦ نيسان العاشرة صباحاً
الأشخاص المتأثرين بالمشروع	بلدية مزرعة الضتهر	لسبت ٢٦ نيسان الثالثة من بعد الظهر

٣- بعد تسليم النقرير الأنهاني وخطّة إعادة الإسكان، سيتَم إنشاء مركز مطومات للمشروع حيث سيتدكَّن الأشخاص المتأثرين بالمشروع من: - الإضّلاع على المستندات والخرائط

der al handasah	مضروع زيادة تغذية ملطقة بيروت الكيرى بالمياه دراسة تقييم الأتن البني والإجتماعي		<u>چ</u>
Environmenta Monitoring Re		الجودة البيئيّة	متطلبات مراقبة
		جِيَة التَنفيذ والتَأكَد من:	قبل البناء
			يطبيق إستراني -جودة المياه ال
			-تسبية الترسّب
	نقلها	البيولوجيّة والحيويّة و	-إنقاذ الأجناس
		أثار ونقلها من مكانها	
	انية وخطّة إعادة الإسكان	ات وفقاً للقوانين اللبنا	-إستملاك العقار
			أثناء البناء
<ul> <li>البناء السليمة، وخطّة الإدارة</li> </ul>	على تخفيف التَّلَوَث والضَّجيج، والتفيَّد بتوجيهات	ومرحلة البناء للحرص	مراقبة بينية أثناء
			البنتة

يعد الميناء مراقبة بيتية بد سرحلة البناء للتألك من الإلتارام بخطّة الإدارة البينيّة والتُشغليّة. والتّركيز على سلامة السة، جودة السياه، والتفكّق البيني أسفل السة.

der al-handasah	مشروع زيادة تغلية منطقة بيروت الكيرى بالعياء دراسة تقريم الأثر البرلي رالإحكماني	۵	<u>æ</u>
	خطة إعادة		
	الإسكان		
	ا لإ سكان		

المالية         <	عدد العقارات والمسا	حات المتأثرة بحس	سب القضاء					
مارز ما النبي 300         حتى         حتى         حتى         حتى           مارز ما النبي (2000)         500         500         500         500         500           مارز ما النبي (2000)         500         500         500         500         500         500           مارز مالنبي (2000)         500	لقضاء		الملطقة العقارية	العقارات الفاضعة	العقارات المطلوب إستملاكها	العقارات الخاضعة للإستملاك	المطلوب إستملاكها	نسبة الأراضي الفاضعة للإستملاك
مزرعة تعتير         20         30         30         40           مرزرعة تعتير         21         40         6         40         40           بترعة تعتير         21         40         6         40         40         40           بترعة تعتير         25         40         6         3.0         40         40           بترعة تعتير         26         5         4         6         3.0         40           بترعة تعتير         26         5         5         5         3.0         40           بعرع ولترعز للفناه تعتير         30         5         5         5         3.0         40           بعرع ولترعز للفناه تعتير         50         5         5         3.0         40         40           بتريز         10         7         60         5         3.0         40         <				310	279	31	160	31%
لَشُوفُ المُروفُ المُوفُولُ المُوفُولُ المُوفُولُ المُولُولُولُ المُرفُولُولُولُولُولُولُولُولُولُولُولُولُولُ			مزرعة الشوف	277	225	52	120	23%
بیتی         ماه         ماه<			مزرعة لضهر	55	36	19	42	8%
بیتی         ماه         ماه<	لشوف		لحرية يسرى	13	4	9	18	3%
المالي         المالي         المالي         المالي         المالي           والم على الشارة الشول         والم على الشارة الشول         والم على الشارة الشول         والم على الشارة الشول           والم على الشارة الشول         والم على الشارة الشول         والم على الشارة الشول         والم على الشارة           والم على الشارة الشول         والم على الشارة الشول         والم على الشارة الشول         والم على الشارة           والم على الشارة الشارة         والم على الشارة         والم على الشارة         والم على الشارة           والم على الشارة         والم على الشارة         والم على الشارة         والم على الشارة           والم على الشارة         والم على الشارة         والم على الشارة         والم على الشارة           والم على الشارة         والم على الشارة         والم على الشارة         والم على الشارة           والم على الشارة         والم على الشارة         والم على الشارة         والم على الشارة           والم على الشارة         والم على الشارة         والم على الشارة         والم على الشارة           والم على الشارة         والم على الشارة         والم على الشارة         والم على الشارة           والم على الشارة         والم على الشارة         والم على السارة         والم على الشارة           والم على الشارة         والم على السارة         والم على السارة         والم على الشارة           وال				14	6	8	8.8	2%
موسع فلم عرف شرف المرابع         عنها المرابع <th< td=""><td></td><td></td><td>لىلى</td><td>9</td><td>5</td><td>4</td><td>6.8</td><td>1.3%</td></th<>			لىلى	9	5	4	6.8	1.3%
مورع قلرعي للشاء الشراب         عدم على على المالي         المالي <th< td=""><td></td><td></td><td></td><td>3</td><td>0</td><td>3</td><td>2</td><td>0.4%</td></th<>				3	0	3	2	0.4%
موری         دی         دی <th< td=""><td>مجموع الفرعي لقضاء الشوف</td><td></td><td></td><td>681</td><td>555</td><td>126</td><td>358</td><td>69%</td></th<>	مجموع الفرعي لقضاء الشوف			681	555	126	358	69%
موری         دی         دی <th< td=""><td></td><td></td><td>المبدات</td><td>80</td><td>70</td><td>10</td><td>48</td><td>946</td></th<>			المبدات	80	70	10	48	946
بسري 14 12 62 74 10 10 10 10 10 10 10 10 10 10 10 10 10			الم ف	69			46	9%
لارلى 6 2 1 د <u>الغليلي 4 1 3 3 1 4 1 يارلى 13% 44.</u> يلوان 14 19 27 يلوان 20% 20% 20% 20% 20% 20% 20% 20% 20% 20%				74	62	12	44	9%
لارلى 6 2 1 د <u>الغليلي 4 1 3 3 1 4 1 يارلى 13% 44.</u> يلوان 14 19 27 يلوان 20% 20% 20% 20% 20% 20% 20% 20% 20% 20%			بحثين	28	15	13	10	2%
مران ہو . 0.2% مران ہو . 0.5% مران م بکسین کے 15% 15% 15% 15% 15% 15% 15% 15% 15% 15%	جزين		الغباطية	4	1	3	6	1.2%
مران ہو . 0.2% مران ہو . 0.5% مران م بکسین کے 15% 15% 15% 15% 15% 15% 15% 15% 15% 15%			بنواتى	27	19	8	4	0.8%
مجموع الله عند الم 2 0.3 2 0.3 0.15 0.3 2 0.3 0.15 0.3 0.15 0.3 0.15 0.31% 0.31% 0.31% 0.31% 0.31% 0.31% 0.31%			عارًا مي	1	0	1	0.95	0.2%
			بكاسين	2	0	2	0.3	0.1%
100% <b>517</b> 180 786 966 <b>د</b> منطقة المثار ع	مجموع الفرعي لقضاء جزين			285	231	54	159	31%
	جموع الإستملاكات ضمن	منطقة المشروع		966	786	180	517	100%



🏯 🗕 🛓	مشروع زيادة نظرة منطقة بيروت الكيرى يالمياه دراسة كتيرم الأنز البيلي والإجتماعي والإجتماعي
الإستملاكات وإعادة الإس	کان
نقاط التباين	إجراءات التخفيف المقترحة لمد فجوات التباين
استشارات الهينات الفاعلة للمشروع	<ul> <li>بستثارات عامة قد تحقد في البلدات المثانو؟ حول منطقة المشروع وفي العاصمة بيروت؛</li> <li>سوف يشنا القيمين على المشروع مركز مطومات خاص بالمشروع.</li> </ul>
التواصل مع الأشخاص المتأثرين بالمشروع	<ul> <li>بستارات جاءة قد حدت لإسطادح رأن الائتخاص المتكرين بالمشروع.</li> <li>اختل الشتروع عن هذهاي التو اصل مع العامة اينا عمي حيلت الاستشارات جاءة التي نعد (1996-1998-1994). وقد الحربة الذير المد العام (1996-1998-1994).</li> <li>www.edr.gov.lb - BSWA 12002@dargroup.com</li> </ul>
نطاق التعويضات	<ul> <li>كل العقل ال سوف تعرض بحسب كلفة الإستيدال كلمة،</li> <li>إن التعريفات سوف تعلج كلمة استحقيها وذلك فإن نقية قرار وضع اليد حلى أي حقار أو أصول.</li> </ul>
إستنناف قضايا الإجداف	<ul> <li>بغية تمكين الأشخاص المتكرين بالمشروع، فو أصحاب النخل المحتود، من استنتف اي قرار استملاك يرونه مجمعاً، سوف يؤم المشروع بتعليق التكاليف القلاونية لمثلبات استنتائهم.</li> </ul>
تعويضات للمتضررين غير المتمتعين بالحقوق القانونية	<ul> <li>سوف يتم تعويض هذه الفنة من الأشخاص بحسب التكاليف التي تكبدوها لتحسين ظروف السمكن/الحياز 8/ إيتلجية الأرض الزراحية والخ.</li> </ul>

لاك الأراضي والحيازات سوف يتم بحبب: ✓ قانون الإستملاك اللبناني الصادر عام ١٩٩١؛ ✓ سياسة العمليات وإجراءات البنك الدولي (رقم OP4.12) بخصوص إعادة الإسكان القسري. بنالرغم، في أوجه التدايه العديدة ما بين المرجيتين، إلا أن السياستين تلملن تبانيا في خصة جوانب والتي سوف يؤم مشروع بد يمري	• سياسة العمليات وإجراءات البنك الدولي (رقم OP4.12) بخصوص إعادة الإسكان القسري. بالرغم من قرجه الشابه العديدة ما بين المرجعتين، إلا أن السياستين تلحقان عبايتا في
الاستملاك اللبناني الصادر عام ١٩٩١؛ المعليات وإجراءات البنك الدولى (رقم OP4.12) بخصوص إعادة الإسكان القسري. بالرغم، أوجه الشابه العدية ما بين السرجيتين، إلا أن السياستين المطان تبايا في خسة جوانب والتي سوف يقوم مشروع مد بسري	<ul> <li>         • قانون الإستملاك اللبناني الصادر عام ١٩٩١؛     </li> <li>         • سياسة العمليات وإجراءات البنك الدولي (رقم OP4.12)     </li> <li>         • يخصوص إعادة الإسكان القسري.     </li> <li>         • بالرغم،ن أوجه التشابه العدية ما بين     </li> <li>         المرجمين، الأن السياسين المطان بنياني     </li> <li>         • محمو ما والتي والتي مرون عد سري     </li> <li>         • محمو ما العراض عد سري     </li> <li>         • محمو ما العراض فيا بنيا     </li> </ul>
سياسة العمليات وإجراءات البنك الدولى (رقم OP4.12) بخصوص إعادة الإسكان القسري. بالرغم،ن أوجه الشابه العدية ما بين المرجعتين، إلا أن السياستين تلحظان تباينا في خسة جوانب والتي سوف يقوم مشروع مد بسري	• سياسة العمليات وإجراءات البنك الدولي (رقم OP4.12) بخصوص إعادة الإسكان القسري. بالرغم من أوجه التشابه العديدة ما بين المرجعتين، إلا أن السياستين تلحظان تنيانا في خصة جوانب والتي سوف يقم معروع عد سرى بعد الجرات فيما ينها
بخصوص إعادة الإسكان القسري. بالرعمين أوجه التشابه العديدة ما بين المرجعين، الإ أن السياستين تلحظان تباينا في خسة جوانب والتي سوف يؤم مشروع عد بسري	يخصوص إعادة الإسكان القسري. بالرغم من أوجه التشابه العديدة ما بين المرجعيتين، إلا أن السياستين للمطان تبايناً في خسة جوانب والتي سوف يقوم مشروع مد بسري بسد النجرات فيما ينها
بالرغم من أوجه التشابه الحديثة ما بين المرجعيتين، إلا أن السياستين تلحقان تبايناً في خمسة جوانب والتي سوف يقوم مشروع مد بسري	بالرغم من أوجه التشابه العديدة ما بين المرجعوتين، إلا أن السياستون للخطان تبنيناً في خمسة جوانب والتي سوف يتوم مشروع مد بسري بسد الفجرات فيما ينها
المرجعيّتين، إلا أن السياستين تلحظان تبايناً في خمسة جوانب والتي سوف يقوم مشروع سد بسري	المرجعيتين، إلا أن السياستين الخطان تبايناً في خمسة جوانب والتي سوف يتقرم مشروع عد بسرى بسد النجرات فيما ينها
خمسة جوانب والتي سوف يقوم مشروع سد بسري	خمسة جوانت والتي سوف يقوم مشروع سد بسرّي بسد النجوات فيما بينها

der al-handasah	مشروع زيادة تغذية ملطقة بيروت الكيرى بالمياه دراسة تقييم الأثر النيلي والإجتماعي		۲	
		اجحاف ١/٢	بض عن الإ	التعوي
	ف هي من متطلبات سياسة العمليات وإجراءات ال ي وتعتبر إجراء إضافي لما يتضمنه القانون اللبنان			
	السلطات المحلية التي تقيِم أهليتها.	إجحاف ترفع الى ا	√ شکاوی ا	
	التعويض ولكن ليس عملية الإستملاك ووضع اليا	اكي أن يُساءل قيمة	√ يمكن للش	
قديم طلبات	ر اعباء وتكاليف التنقل لمسافات بعيدة وتعقيدات ت سة.	لالية تجنب المتضر ى المراجع المختم		
	عن الإجحاف تسلم باليد الى السلطات المحلية كالتالي:	شكاوى التعويض	لية الشكوي:	ñ
	و حق شرعي: يمكن تقديم شكواهم بعد إبلاغهم بقرار ل قبل تقديم طلب إستندافهم أمام المراجع المختصَّة إذا ما ش			
ت بعد صدور مرسوم	ن غير حق شرعي: يمكنهم رفع شكواهم في أي وقد	2) أشخاص مز الإستملاكات		
طيا الإستعانة بالبلدية أو	ن يستطيع الأشخاص الغير قادرين على رفع شكواهم خ من مركز معلومات المشروع.			



s 📀		مشروع زيلاة تغلية منطقة بيروت الكيرى بالمعياء دراسة تغنيم الأثر البيلي والإجتماعي	der al-handasah
حل الزمنية			
لمرحلة		الفترة المخصّصة لها	
لإبلاغ والإعلان		جاري التتفيذ	
تخميدات		بحسب اشباع نطاق الاستملاك	
سجيل طلبات الاستئناف	3	٣٠ يوماً اعتباراً من تاريخ تبليغ تغمين لجنة الاستملاك	
فع التعويضات		قبل نتفيذ قرار وضع اليد والإخلاءات.	
ضع اليد والإخلاءات		بعد 10 يوماً من تاريخ تبليغ قرار الإخلاء إذا كان العقار خالياً، بعد ٢٠ يوماً من تاريخ تبليغ قرار الإخلاء إذا كان العقار يحوي عل وفي الحالتين، يعتمد الأمر على تسديد كامل مبلغ التعويض	، منشاءات،
رصد والتقييم		من نشر مرسوم قرار الإستملاك لغاية نتفيذ قرار وضع اليد.	



-	۲		4	مدروع زيادة نغذية منطقة بيروت الكبرى يالمياه دراسة تقييم الأثر البيئي والإحتماعي دراسة تقييم الأثر البيئي والإحتماعي
بة الت	نعويضات ا	۲/۲		
أشخاص	س المؤهلين	عدد الافراد	التعويض عن:	التعريضات المستحقة
			الأرض	سوف يقر تعويض الاشغاس المقصريين، بتكلمة الإستبدل ويحسب تفعينات لجنة الإستملاكات، عن:
				• المداديم لكارمتي ا
	فالكين فتؤبين			
				<ul> <li>تكاليف أعادة التأجيل والإسكان في طروف مشابية لما قبل الطاليم؛</li> </ul>
				<ul> <li>بدلات إنقال كالية لقل كالة البدات، التهييزات، التركيبات وأنه في النكان الجديد.</li> </ul>
_			الأريدن	سوف يتم تعريض الالسفاس البتضررين، بتكللة الإستبدل وبحسب تضينات لجنة الإستمالكات، عن:
اللبنلين	المالكين غير	855 ملكولة	الجازة	• خسارة الأرض
	المؤمين		stand	اً أي خسارة لأبة حبالة بتشجة خسارة الإرضان.
			فندزل	سوف يتم تعويض الاشغاص المتصررين، بتكلَّة الإستبدل ويحسب تفعينات لجنة الإستمالكات، عن:
			stand	<ul> <li>مرالاء المؤمن بمرجب عند ايجان، لما بعد الدار 1991، ما فينته 3 أشير ايجار مع إشمار الماللة بإرجاع أية مبالع مدفرعة مسبقاً من قبل المستأجر،</li> </ul>
	التقويرين من	47	الاشجار	<ul> <li>مؤلاء التقيمين من دون أي حق كالرئي سوف يتم التمويض عليم بقيمة التصنيفات التي أدخارها في الحيازة ا أو الارض وذلك بحسب تصنيفات أجلة الاستملاكات على اساس كل حالة على حداء</li> </ul>
	غير النائكين		البحاصيل	<ul> <li>تكاليف اعادة التأميل والإسكان في طروف مشابية لما قبل الثقاليم؛</li> </ul>
			المبول الغزى	<ul> <li>بدلات لتأميل اي أرض زراعية لي نفس الظروف الإفتاجية التي كانوا بشغارن قبل المذروع:</li> </ul>
			سيل كسب العرش	

	A. R. MILL STATISTICS	 1000	
der al-handeseh	م <b>شروع زيادة نفذية منطقة بيروت الكيرى بالمياه</b> دراسة تقييم الأثر البيني والإجتماعي	۲	æ

ألية التعويضات ١/٣

# معايير الأهلية

تم وضع معايير الأطلية للتعريضات المقترضة تحمي كل من الحكومة الشائية والأنخاص المتعتررين من المشروع. عماد هذه المعايير هو تحديد تاريخ لتوقف الأطلية للتعويضات لمنع الانتقال الانتهازي الى منطقة المشروع بناءً عليه حدد مجلس الانماء والاعمار رسمياً تاريخ ال

### ۲۰ من آذار ۲۰۱٤

<mark>كحد زمني لتوقف الاهلية للتعويضات</mark> والمساعدات الأخرى للأشخاص القادمين حديثاً الى منطقة المشروع أو الذين يقومون بإدخال تصنينات ضمن حيازاتهم الموجودة أصلاً، بعد هذا التاريخ.

dar al-handasah	<b>مشروع زيادة تقاية مثطقة بيروت الكيرى بالمياد</b> دراسة تقيم الأثر البيلى والإجتماعي		۲	麁
	الغرضة للإستملاك	لأراضي والحيازات	التعويضات لما	مۇشر ا

- ان مؤشرات التعويضات الواردة لاحقاً تساوي كلفة الإستبدال للأراضي و للأصول المصابة ولا تتعدى في الوقت الحاضر كونها قيمة توجيهية فقط
- إن هذه المؤشرات غير ملزمة بأي من الافرقاء لاحقاً نظراً الى أن قيمة التعويضك الذيائية سوف تصدر عن لجئة الاستعلاقات في مراحل لاحقة من المشروع.
- بحق لأي من الأفرقاء الإعتراض على التخمين المعطى للعقار أو الأصول وذلك بتقديم طلب إستنداف جانب لجنة الإستنداف.
- ان اجنتى الإستملاك والإستناف هما هينتان نتمتعان باستقلالية تامة وغير مرتبطتان بمجلس الإنماء والإعمار

dar al-handasah بالعني باعي dar al-handasah بالعني الم	دراسة تقييم الأثر البيئي والإجذ		600	<b>S</b>	1		
				ضات ۳/۳	التعويا		
	التعويضات المستحقة	التعويض عن:	عدد الافراد	لموهلين	الأشخاص		
(» <del>مُسَاعُ عَظَمِ</del> كَالكَّلِي:	سرف بِثَر تَعْرِيضِ الأَشْفَاضِ الْتَقْشَرِينِ بَنِ جَ	فننان			П		
					3		
					المال الغيبين		
					int:		
					3		
ين بالجنة لغليا لخيتين التابعة لنظّم المتحد (UNHCR)	ىرت يلزم النذررع بشبيل المدال أرلتك الاجا	هاری	28	فكجلين	1		
(» <del>كسارة المأري</del> كالثاني:	ىرت بام تعريض الأشنامي التشريين بن ج						
					الغيد		
					المؤيين من غير		
					*		
					العدان		
ين بالجنة العليا للأجلين الثابعة للأسم المتحدة (UNHCR)			74	الخطين	-		

dar al-handasah sharad patras	نة ب <b>يروت الكبرى بالمياه</b> يلي والإجتماعي	مشروع زیادا تاقیه منطق در اسه کنیم الاکن ا
	۲/	مؤشر التعويضات للأراضي والحيازات الغرضة للإستملاك ٣
20/0.0		الزراعات الحقلية
50,000		ورد
50,000		انواع ورداخرى
20,000		فريز
20,000		يندورة
20,000		خر
20,000		مقوف
10,000		عرایش عنب
10,000		فليفلة حلوة
10,000		حبق
5,000		حبوب
۵.۵	الوحدة	أصول مختلفة مرتبطة بالأرض
600,000	متر مکعب	خزان مباه بلاستيك محفظ ضمن إطار معدنى
100,000	متر مکعب	خزان أرضىي للمياه من الباطون
20,000	متر مربع	معدات زر اعبة و شبكات الري
10,000	متر مربع	بيوت بلاستيكية زراهية،
1,500	ستر مربع	خيمة حديد
1,000	ستر مربع	خيمة عريشة
1,000	المتر الطولي	قساطل حديد
15,000	المتر الطولي	قناة مياه مفتوحة من الباطون
7,000	المتر الطولي	شيئف حديد
5,000	المتر الطولي	ضميمةللجيو انك ، من الأسلاك المعاوضة وأرضية
500	المتر الطولي	شريط شائف

		<u>æ</u>
	، العُرضة للإستملاك ١/٣	بشر التعويضات للأراضي والحيازات
20/0.0		الأراطسي
50,000	ĸ	أرض زراعية ، محذية للنه
50,000		غابة صنوير طبيعية
40,000	ں عن 100 م من الن <u>بر</u>	أرض زراعية على بعد يقل
40,000	فلر من 100م من النهر	أرض زراعية على بعدأك
40,000		أرض مهجورة
40,000	م غطاء نباتی جرد	أرض مكشوفة منبسطة م
40,000		غابات طبيعية أخرى
40,000	ائی طبیعی	أرض مسطحة مع غطاه نبا
30,000	ت مع غطاه نبائی ضمیف	أرض مكثوفة معمنحدرا
30,000	تى طيبعى	أرض منحدرة مع غطاء نبا
20,000	ِ على السطح	أراض مكشوفة مع صخور
20/00		المنشاءات
500,000		بناه مشيّد حديثاً
100,000		منزل من أحجار الخفان
100,000		منزل فديم مر مم
50,000		غرفة تخزين من الباطون
50,000		بناء قديم مهتم
50,000		بناه قديم
50,000		غرف عمال
25,000		مأوى من الخشب أو البلاستيا
15,000	ن الباطون وأرضية	سقيقة للحيو انات، جدر ان من
10,000		خيمة من القماش

der al-handasah	<b>نطقة بيروت الكيرى بالمياه</b> التيلى والإحتماعي	مشروع زيادة تغنية م دراسة تتنيم الأثر	<u> </u>	à.	dar al-handasah	مشروع زيادة تظية منطقة بيروت الكبرى بالمياه دراسة تقييم الأثر البيلي والإحتماعي		۲	j
	٣/٣	حيازات الغرضة للإستملاك	التعويضات للأراضي وال	موشر			مزرعة الضهر	على مرج من ا	لمر عا
ي / الشجرة	1.0	أشجار			and the second se				
كبير	صغير								
400,00	0 150,000	صطويير							
400,00	0 15.000	ستديان						and the second	-
75,000	40,000	حور					and the second second		
75,000	40,000	سرو		100 million (100 m					
75,000	40,000	حسبار		- Al-adam					
75,000		منتصباف		201	Martines and and the			CARE	200
) الشجرة	L.J.	أشجار		1.01	and the second second second	All all and a second		California (1970)	
کبیر	صغير	مشرة		- 16 P	ALL ALL ADDRESS OF AD	and a service of the	2 to the state		
750,00	0 300,000	زيتون		and the second se	the state of the state		21.184		
750,00	0 200,000	ملغا		A STATE OF THE OWNER	States and the second				
750,00	0 200,000	à M. S		1.160	AND				52.
750,00	0 200,000	تغيل			Call Call		the second of the second		
400,00	0 150,000	لون			and the second				
400,00	0 150,000 0 150,000 0 150,000	کرري				and the second s			
400,00	0 150,000	اکی دنیا		1 million (1997)	the state of the second	State of the state			
400,00	0 150,000	دراق			AND REAL PROPERTY.	the state of the s			
400,00	0 150,000	رمان			A STATISTICS	and the second s			
400,00	0 150,000	افوكا		Sec. 1		State - State -	ALL STATISTICS		
400,00		إجاص		- The second	State of the state	a second and a second sec	and the second designed to the second designed and the	and the second second	
400,00		ليمون		and the second	and the second states and	This was a to the	A LOW MANY WITH I	1 Comments	
400,00		تعاج			the second second			A PARTICULAR	
400,00	0 150,000	تكين		100	ALL		A REAL PROPERTY AND A REAL PROPERTY AND A		
400,00	0 150,000	حامض		a start			A STATE OF THE PARTY OF THE PAR	To Marine	
400,00	0 150,000	مثمش		12.1 March 1	Bellever Market		and a state of the	AL CONTRACT	
400,00	0 150,000	سمای					Card Clear	State Street	
400,00	0 150,000	يوملي		4.96	STATISTICS IN A				
300,00	0 150,000	فىنكى			States States 3 44		and the second it	141111111111	



# Log of Calls and Emails from the Public to GBWSAP-Dedicated Phone and Email

Date	Time	Caller	Contact Details	Village	Essence of Comments	Essence of Answer	Further Action
22/04/2014	8:27	Mr. Hasib Abboud	03-127762	Ghbattiyeh	Caller claims to be the owner of lands in Ghbatiyeh and objects to their not being any public session in his village or the posting of maps and other information.	Dar explained that consultation sessions had been held in those villages with most affected plots. However, all municipalities, including Ghbatiyeh had been send a copy of the Executive Summary of both the ESIA and the RAP prior to consultation, and these should be made available to interested parties, including land owners. Notwithstanding this, the expropriation map is available on the CDR website at www.cdr.gov.lb.	Dar subsequently forwarded the caller the CDR website address.
26/04/2014	06:48	Mr Amine Beainy	03-509666	Not stated	Caller claimed to be one of the landowners in the valley but had not been invited to any meeting. <i>`with God's will we shall not</i> <i>allow the inundation of that</i> <i>Paradise inherited from our</i> <i>ancestors to supply strangers</i> <i>with water.'</i>	Answer essentially as above. The caller was thanked for his comment and ensured it would be noted.	No further action.
29/04/2014	9:20	Maroun Sleiman Karam	07-800788	Benwati	Caller claimed to be a landowner and asked how he could check the numbers of plots to be expropriated.	Caller advised to check the maps displayed in Bisri village hall or he could go to the CDR website.	No further action.
29/04/2014	9:40	Ghassan Abou Sleiman	01-871258	Harf	Caller claimed to be a land owner wanting to check the number of his plots and if they will be expropriated or	Caller advised to check CDR website.	No further action.

Date	Time	Caller	Contact Details	Village	Essence of Comments	Essence of Answer	Further Action
					severed.		
28/04/2014	13:09	Yusef Sanan	yusef.sanan @gmail.com	Midane	Claimant suggested that the borders of some plots as shown on the expropriation plans are incorrect.	The caller was referred to the CDR website and that notwithstanding the boundaries shown, all land boundaries and asset take would be formally re-confirmed during	Dar subsequently forwarded the caller the CDR website
						expropriation.	address.

**APPENDIX A2** 

# JANUARY/FEBRUARY 2013 PUBLIC CONSULTATION SESSIONS

## Introduction

,

As part of the GBWSAP Consultation and Communications programme, another set of Public consultations sessions were undertaken to dissiminate the results of the ESIA study. They presented the results and recommendations of the ESIA study in different venues for instutional stakeholders, for local PAPs in the villages in the vicinity of the proposed Bisri dam, and for Greater Beirut residents. While the Figure here below shows how these meetings were notified to the public via the national press, the Table that follows presents details of these meetings.

CONSIGN FOR DELET ON ONE AND RECONSTRUCTION		
COUNCIL FOR DEVELOPMENT AND RECONSTRUCTION CDR/PR4.1A2	جلـس الإنمـاء والإعمـار	
CDR/PR4.1A2 Rev.00	إدارة التخطيط والبرمجة	
مشروع زيادة تغذية منطقة بيروت الكبرى بمياه الشرب / اجتماعات : PROJECT	T+17	ונב

I- NETCOM

MEDIA		NO. OF INSERTIONS	DAY (1) & DATE	DAY (2) & DATE		SIZE
1.	NAHAR	2	SAT 26/01/13	100 cb	TUE 29/01/13	4 COL. X 8.5
2.	LIWA'A	1		MON.28/01/13		4 COL. X 8.5
3.	HERALD TRIBUNE					
4.	LE MONDE					

	MEDIA	NO. OF INSERTIONS	DAY (1) & DATE	DAY (2) & DATE	DAY (3) & DATE	SIZE
1.	MUSTAQBAL	1	SAT 26/01/13			4 COL. X 8.5
2.	DIYAR	1		MON 28/01/13		4 COL. X 8.5
3.	AL-BALAD	1			TUE 29/01/13	4 COL. X 8.5
4.	L'ORIENT LE JOUR					
5.	HAYAT					
6.	ASHARQ AL AWSAT					
7.	AL-RIYADH (RIYADH)					
8.	AL-ANBA'A (KUWAIT)					
9.	AL-KHALIG (U.A.E.)					
10.	OKAZ (JEDDAH)					
11.	AL SEYASSAH					
12.	AL-RAY- AL -AM (KUWAIT)					
13.	AL QABAS					

	III- ALLIED MEDIA	NO. OF INSERTIONS	DAY (1) & DATE	DAY (2) & DATE	DAY (3) & DATE	SIZE
1.	SAFIR	1	SAT 26/01/13			4 COL. X 8.5
2.	ANWAR	1		MON 28/01/13		4 COL. X 8.5
3.	ASHARQ	1			TUE 29/01/13	4 COL. X 8.5
4.	DAILY STAR					

#### III- AL-ADIB

اعلانات استملاك عائدة لمنطقة الشمال	NO. OF INSERTIONS	DAY (1)	DAY (2)	DAY (3)	SIZE
-					

نسخة إلى : دائرة المناقصات لنشر الإعلان على صفحة الإنترنت العائدة للمجلس نسخة إلى : إدارة التخطيط والبرمجة -- المكتب الإعلامي -- القلم

LIC OF LEBA 25 IAN 2013C رئيس إدارة التخطيط وال мτ 8 مسممشروع زيادة تغذية منطقة بيروت الكبري بمياه الشرب -- اجتماعات

Public Consultation Session	Venue, Date and Time	Attendees
	CDR, Central Beirut	13
Institutional Stakeholders	Wednesday 30 January 2013, 10am.	13
Local authorities and residents in the	Midane Municipality	26
vicinity of the dam site	Saturday 2 February 2013, 10am	36
Local authorities and residents in the	Mazra'at ed-Dahr Municipality	15
vicinity of the dam site	Saturday 2 February 2013, 3.30pm	15
	Hadat Municipality	10
Water consumers of Greater Beirut Area	Wednesday 6 February 2013, 5pm	10
Local authorities and residents in the	Aamatour Municipality	20
vicinity of the dam site	Saturday 9 February 2013, 10am	28
Local authorities and residents in the	Mazra'at Echouf Municipality	25
vicinity of the dam site	Saturday 9 February 2013, 2:30pm	35

The date and timing of all meetings were agreed with individual municipalities. The village sessions were scheduled at weekends and early evenings week-day for Beirut Water Consumers to allow the maximumm number of concerned people to attend.

Each session commenced with the introduction by the Project Proponent in which the scope, objectives and an update about of GBWSAP advancement were shared with the audience. The Consultant (Dar Al-Handasah), then gave a power point presentation covering the project base line conditions, the potentially expected impacts and mitigation measures and the study recommendations. The floor was then opened to attendees to air their comments and concerns. In order to focus on the expected concerns of the different audiences, the presentations varied slightly between sessions. The proceedings of all sessions were in Arabic.

As attendees arrived they were given a handout that related the content and the intent of the meeting. Shortly after the meeting commenced, to allow for late-comers. Attendance Sheets were circulated on which names, contact details and signatures were collected. As at previous sessions, attendees were given the option to make comments or ask questions verbally or in writing. Those doing so verbally were also asked to record what they said in writing so that in addition to the immediate verbal response, a formal written response, could be provided. In the event, few attendees chose to record their comment in writing and as a back-up, one of the Consultant's team transcribed much of what was said.

Attendees generally conducted themselves in an orderly fashion. Many of those in the vicinity of the dam recognised the potential for water supply, hydropower, and waterside developments, and were generally in favour. The most opposing concerns were heard and recorded during the two public sessions held in Amatour and Mazra'at el-Chouf municipalities. This was not a surprise to the ESIA study team considering that two thirds of the reservoir area will be taken from these two villages.

In the following pages the comments and concerns raised at each of the public consultation sessions are documented and a considered written response given. While audience response was good, they were less enthusiastic about committing their comments to paper. There are therefore unattributed comments recorded by the consultant in addition to those for whom a speaker was identified.

The primary issues of public concern were:

- The commencement date of construction works;
- The extent to which local populations will be served with water and/or hydropower;
- The returns for such project on local residents in economical and employment terms;
- The need to preserve archaeological, historic and cultural heritage;
- The impact on downstream and upstream irrigation water allowances;
- The future master planning of the lake surrounding area and plots classification;
- The impact of increased humidity on local microclimate due to a large water body;
- The fairness of compensations for expropriated lands;
- The connection roads from one to the other shoreline of the lake;
- The opportunities for tourism and other job creating initiatives the lake will afford;
- The impact on water quality due to lack of wastewater treatment across the villages surrounding reservoir.

## Session 1: Institutional Stakeholders Attendees

## Location/Date: CDR/January 30, 2013

## مشروع "زيادة تغذية منطقة بيروت الكبرى بمياه الشرب" إستشارات العامة- المكان: <u>مجلسي المكاح (المكار</u>الزمان: ٢٠<u>٢٠/١/٢٠) الساعة</u> العامش مسا

			جدول الحضور		
	الإسم	المؤسسة	الهاتف	البريد الإلكتروني	الإمضاء
	فاي مشتف	دار الهنعية	01-790002	fory, mushantat (adorgroup,	Coffeedontal
1	ایلی ا درجیلی	avinglis	61-790 002	elie sha reputedorgra	- He a
	Joh Daven	Dar-Al-Handarah	01-790002	John, Davey 2 dauguy com	John c Darry
-	)من محالين	mind is will as a se	01/648753		Von C Saturd
-	ujis ele			accend Brdrieger, 14	N
2	En lo ling	الحدين المارة العامة الروات بالمعام	01/610125=	assand & chrison . 16 mayid . Hachen another	and
13	Intre - Fer m	20 WI 281 81 10	03/330747	bahig arbid & Botio	10.0
	inter Elizie		81/976555ext49	v. sassine a moe-gou	All
1	pp a la pr			hhotar & mee. gow 16	Mah
2	م عايا مينا	artillate		mbombanna cagriculture gou H	13 Stars
-	cilet cilie	140 51615421	0= 1242105	monora cagacita good	The
	all wind	illell intaipellarell	02/280221	nathigersian dga culture namachal kotmail, com	2
-	and	in in is		Juhuil. Sim @ dur grang. C	4
				South Signal & day of party. C	4

	Insti	tutional Stakeholders, CDR – 30 January 2013		
No	Name	Affiliation		
1	Fay Mushantaf	Dar Al Handasah		
2	Elie Abou Rejaili	Dar Al Handasah		
3	John Davey	Dar Al Handasah		
4	Mona Sarieddine	Directorate of Cadastral Affairs		
5	Assem Fidawi	Council for Development & Reconstruction		
6	Majid Hashem	General Directorate for Administration and Councils / Ministry of Interior and Municipalities		
7	Bahij Aarbid	Ministry of Health		
8	Vivianne Sassine	Ministry of Environment		
9	Hasan Hoteit	Ministry of Environment		
10	Maya Mhanna	Ministry of Agriculture		
11	Rafy Gergian	General Directorate of Antiquities		
12	Nabil Aamasheh	Litani River Authority		
13	Suhail Srour	Dar Al Handasah		

## Summary of issues raised at the Institutional Stakeholders session

Bahij Aarbid Ministry of Health	Response
It will be important to construct simultaneously the dam and the complete sewage networks of the surrounding villages currently discharging to the river.	The government recognises the problem. Most villages already have sewage collection, and the construction of sewage treatment for all those villages within the dam catchment will now be prioritised.
I would like to stress the importance of studying the future of the region around the reservoir, the possibility of development of tourism and thus develop a master plan for the next stages with the construction of roads, various infrastructures, sewerage system and other.	The ESIA included recommendations for a <i>Master</i> <i>Plan for Bisri Lake Shoreline and Surrounding Area</i> <i>Development</i> , and for sewerage schemes for all villages within the dam catchment area.
Treatment of the potential pollution emission sources: monitoring and treatment • Water source • Reservoir • Tanks • Distribution Pipes	The draft ESIA report has tackled this issue in identifying the potential sources and recommending the needed mitigation measures to counter the adversities.
Vivianne Sassine Ministry of Environment	Response
Has raised the concern about the way of cleaning such a reservoir capacity of 128 Mm3 of sediments and other unwanted materials.	This is essentially a design issue. Sluice gates will be provided at the bottom of the dam so that during periods of high inflow, water released flushes the accumulated sediment.
Will the dam construction materials such as concrete, stones, gabions, etc be excavated in-situ ?	All natural materials; rock, sand, gravel, aggregate, clay, are expected to be resourced in the vicinity of the construction site, within the reservoir area.
Majid Hashem Ministry of Interior and Municipalities	Response
The presentation was sufficiently clear enough, and questions has been discussed and answered.	The Consultant is pleased to record your satisfaction.



Public Scoping Session for the Institutional Stakeholders Held at CDR Beirut

## Session 2: Local authorities and residents in the vicinity of Bisri Dam and Nahr Awali

## Location/Date: Midane Municipality/ February 02, 2013

# 

		جدون الحصور			
الإمضاء	البريد الإلكتروني	الهاتف	المؤسسة	الإسم	
- AHV		.Y/AXANVI	allad.	assig - to cold	1
hade		VIEVESQ.	alubiation	OLi in the	2
-A		03/608027	, , ,	شربله- اوم عار	3
-+-		03/748810		C. 010 2	4
- in		PON 501 50		Jestal Berg	5
- Ju bus	2	17 A.YSES		الفحال	6
25		-W/NEEESW		airp ile	7
Douof		03-210730	جسر بالل دا مقادى	lec lessell	8
carde		03. 944 377	مخسكا رالميدان	demplain light	9
FF2	5	03/162081		13 aug Gra	10
		03/927920	2	حررو فرجات	11
Joh C. Daven	Joh Davey 2 dargoup. or	01-790002	Dar Al-Handesel	John Daviey	12
17-	E C. Hun loude a last mind	1.5/102010	4	الما في شرك جميون	13
			11 .	-12-	14
A	assimpledr.gorl	50/-981431	KYLIUNA	she is	15
- AB			a my b	1 Do regard	16
					17
					18
34					19
					20

# 

		جدون الحصور			
الإمضاء	البريد الإلكتروني	الهاتف	المؤسسية	الإسم	
faillishartal	fay.mushantaf@.dugra	101- 79 0002	E's Ibient	خاى مشتن	21
to	Alia. Nosi@ dauger	01-790002	دار الهد ٢	ei la	22
to 3	N	03/73/071	الجهو وزيدا كراغلية	EL S BI	23
aR	à	03/315902	عنى در والعم العام	د. جست ملون	24
michas	norma/ ghali & gma	03/063629	chill To de coris	diel 6 it les is	25
A	putone. aboad apal.			انطورن عوار	26
Machin	marie ds, Fashet 6	05/452560	-1	disseent acia	27
north	Za-Zi22@ Hotricila	pt/336159		isto Jes entis	28
Khungra:	2 iella. aouad . Chbat @ Gmind	10/103244 -01/	280630	خازيلا ولمف وواد شاط	29
1 chostisabe	u luman 2 g = 170/61000m		Petit Confort sizel	الألو الو المان	30
	N A	03/877812	اعال حرف	فادى جيعة	31
diff:	wgfs, what ail Con.	70/300 442	Business	descel & 1 ap	32
to				- Terep voli	33
may		03/527190		2 Secul	34
NOT ON		03583037		ade 1 /201	35
A.S.	7	07/800201		2/2000	36
A.C.		03/042922		الدكم طالدى عراد	37
T.		03/823411		ناجي طانوى حرار	38
+40		70/701602		مان كلورش ال كواد	39
-CH-		03/787022		15 05 011	40

	Midane Municipality – 02 February 2013			
No	Name	Affiliation		
1	Charbel Youssef Aoun	Lawyer – Midane Municipality		
2	Chaker Youssef Seyyen	Midane Municipality		
3	Charbel Abou Samra Ou'wad	Resident		
4	Antoine Ou'wad	Doctor		
5	Maroun el-Khoury	Resident		
6	Youssef el-Ojeil	Mokhtar of Bhannine		
7	Jean Hobeika	Council of Municipality		
8	Albert Youssef Ou'wad	Financial and Economy counseling		
9	Maroun Nassib Hobeika	Mokhtar of Midane		
10	Raymond Habib Youssef	Resident		
11	Georges Farhat	unaffiliated		
12	John Davey	Dar Al Handasah		
13	Charbel Harfoush	Lawyer		
14	Charbel Badr	unaffiliated		
15	Assem Fidawi	Council for Development & Reconstruction		
16	Elie Abou Rejaili	Dar Al Handasah		
17	Fay Mushantaf	Dar Al Handasah		
18	Mia Nasr	Dar Al Handasah		
19	Mohamad Kassem	Ministry of Interior		
20	Hasan Aalawiyieh	Ministry of Health		
21	Norma Tannous Feghali	Chief of Midane Municipality		
22	Antoine Ou'wad	Grass Valley Company & lands owner		
23	Marie-Dominique Ou'wad Farhat	Resident		
24	Nazira Ou'wad Sabbagha	Resident		
25	Graziella Youssef Ou'wad Shbat	Resident		
26	Charles Abou Sleiman	Petit Confort s.a.r.l		
27	Fadi Hobeika	Free lancer		
28	Georges Abi Akl	Free lancer		
29	Fadi Hobeika	Resident		
30	Elie Harfoush	Resident		
31	Antoine Wehbeh	Resident		
32	Wadih Harfoush	Resident		
33	Abou Samra Tanios Ou'wad	Resident		
34	Naji Tanios Ou'wad	Resident		
35	Jean-Claude Charbel Ou'wad	Resident		
36	Elie Charbel Ou'wad	Resident		

	of issues raised at Midane Session		
Youssef Botros el-Ojeil Mokhtar Bhannine	Response		
On the list of lands to be expropriated, there are some missing plots.	The list posted today is 'work-in-progress', intended to give landowners, tenants and other users early warning of expropriation requirements. the Consultant will be pleased to take note of errors if contacted through as indicated at the presentation.		
There are buried archeological ruins to be dug up before the commencement of works.	CDR and the Consultant are working with DGA to prepare a programme for the investigation, excavation, documentation and if feasible, removal, of archaeological and other cultural heritage remains.		
To allocate water from the lake to the surrounding villages.	While the majority of water will be used to supply GBA, downstream abstractors will benefit from environmental releases to maintain existing abstractions and downstream ecology. Villages upstream will receive water by gravity from the future Barouk-Beiteddine scheme. Both are included in the National Water Supply Strategy.		
Masarra Jerjes Harfouche Lawyer	Response		
Duration of project implementation and date of commencement of works.	The design consultant has suggested that the 3-year-period will be needed, while the ESIA consultant has suggested that these to be extended to a more realistic time frame of 5 years. The commencement of works will start once the designer will submit his tendered design and CDR will start then the call-for-offers procedure		
What are the planned projects and works, not only in the dam- site, but in the reservoir area and its shorelines ?	The ESIA study has recommended the development of a Master Plan for Bisri Lake Shoreline and Surrounding Area, but this is currently outside the scope of the present contract.		
Will there be any new land use classification for the surrounding lands?	The proposed Master Plan will include land reclassification and Parcellation for development.		
What will be the mitigation measures to counter the environment pollution of surroundings areas?	As cited above, the ESIA study has proposed a Master Plan to be prepared to ensure the orderly and environmentally- responsible development of the surrounding areas. This would, need to include for effective measures to deal with sewerage, storm drainage and solid waste disposal such that it did not pose a threat to water quality. Various operational management procedures are also recommended. Further details are available from the Consultant via the contacts given in the presentation or from the ESIA report that will eventually be made public via the CDR website and World Bank <i>InfoShop</i> .		

## Summary of issues raised at Midane Session

Charbel Youssef Aoun	Response	
Lawyer	i coponoc	
Address the issue of discharging sewage into the valley.	The ESIA calls for prioritising the establishment of complete sewerage and drainage networks for all villages within the dam catchment. Most villages already have collection networks, so what is most often missing is the treatment flows prior to discharge or reuse.	
To give special care for the touristic projects that will have a major contribution into the region local economy.	The ESIA discusses the various opportunities and treats from induced development. A Master Plan as cited above is recommended to ensure the orderly and environmentally- friendly implementation of a wide variety of commercial and recreational options.	
WE should be in favor of supplying GBA with water from the dam area since half of Lebanese population will be living in the targeted area.	Thank you.	
Provide new roads in the surrounding villages and preserve the existing from damage due to heavy lorries.	The reservoir area itself contains no metalled roads. The Contractor will improve access to the dam site from the existing road. Other roads in the area will need to be upgraded and the Contractor will have to produce a Traffic Management Plan that avoids unnecessary congestion and delay to local traffic. With most construction materials coming from within the reservoir, construction traffic on public roads will be reduced.	
Norma Tanios Feghali Head, Midane Municipality	Response	
The sewerage network is a priority before constructing the dam.	The ESIA calls for prioritising the establishment of complete sewerage and drainage networks for all villages within the dam catchment. Most villages already have collection networks, so what is most often missing is the treatment flows prior to discharge or reuse.	
Who will operate and maintain the project after its completion to prevent the pollution of lake?	The dam and reservoir will be operated by BMLWE, perhaps via a service agreement with a private facilities management company. Bisri water is already of a much higher quality than Qaraoun water, and the same severity of pollution will not occur. As mentioned above, sewerage of the catchment villages and shoreline development only in compliance with a master Plan and strict development guidelines will also arrest any potential for pollution.	
Who will follow up the issue of village infrastructure so as to prevent abusive construction around the lake?	MEW via BMLWE and EDL will operate and maintaining the future project facilities. The ESIA study has outlined the likely operational requirements for Bisri dam. CDR will oversee the installation of sewerage schemes. Adherence to the master Plan will prevent abusive development.	

Antoine Ou'wad Grass Valley Company and landowner.	Response
How will land values be estimated, considering the past discouraging experiences in Lebanon?	A Resettlement Action Plan is being prepared for the project. Expropriation will essentially follow Lebanese Law, with additional safeguards where necessary to meet funding agency requirements.
What about the protection of the nature and environment from pollution?	The ESIA identifies a wide range of potential environmental and social impacts, and proposes measures to avoid, mitigate or manage each during both the period of construction and subsequent operational life. Extensive environmental quality monitoring and reporting is proposed to ensure the adequacy of these measures.
Implementation of sustainable touristic projects in the whole region in general and in Midane in particular.	The ESIA study has identified a number of development opportunities. It will be the role of the proposed Master Plan to take these further.



Public Scoping Session for residents of the Bisri Area held at Mazraat El Dahr Municipality

Maroun Nassib Hobeika Mokhtar al-Midane.	Response
The access roads to the dam and surrounding villages must be taken into account. More particularly the planned road connecting Midane, Harf, Ta'aid and Bisri villages	The Contractor will have to prepare a Traffic Management Plan to ensure his activities do not cause undue delay and congestion. The proposed road will be further considered by the Master Plan, which will revisit the scheme in the light of the added attraction afforded by the dam.
Priority must be given to sewerage networks to prevent waste water discharging into the river.	As explained above, a condition of the Bisri scheme being a success is the installation of effective sewerage collection and treatment systems for all the villages within the dam catchment
All archeological remains from Marj Bisri and Amatour should be collected and exposed in a faciltiy near the the lake as a touristic attraction.	Among other initiatives to be undertaken, the ESIA study has proposed the establishment of Visitor Center for the dam and the lake, that would have both a recreational and educational function. it would be convenient to attach to it an Archaeological or Cultural Park in which the recurred remains could be displayed. Mar Moussa Church might also be resurrected here, but that would be the decision of the community and church.

Marie-Dominique Ou'wad Farhat - Midane Resident.	Response
Will the financial compensations to the lands owners be fair, considering that working the lands is the main income source of too many in the area?	Land expropriation will be undertaken in accordance with Lebanese Law, amended where necessary to also meet the requirements of the project funding agency. A Resettlement Action Plan, including land expropriation, detailing the extent of land take and the procedures for expropriation, is being prepared as part of the ESIA study.
Will the soil and geological formations beneath the dam sustain such a huge load? What will be its impact in inducing earthquakes?	Clearly the loading of the dam and the reservoir on the underlying geology is a significant issue and is being addressed by the dam design consultant. It is understood a seismo- tectonic study will be undertaken during the design process. Dam Safety Inspections will be a routine feature of operational procedure.
There are concerns about the negative impacts of the lac on the local environment with respect to increasing humidity, climate change, pollution, etc, especially that we are used to the poor maintenance of projects.	The ESIA has researched the likely impact on micro-climate, including rainfall, and humidity. it is currently expected the impact in the villages will be indiscernible, but perhaps more noticeable along the reservoir shoreline, particularly during the summer months when evaporation will locally increase humidity.
Jean Hobeika Midane Municipality	Response
Will the agricultural lands, adjacent to the project site, still get their irrigation water from the dam?	The agricultural lands downstream the dam will receive their irrigation waters by gravity from the dam from the regulated discharge. Productive lands upstream of the dam will receive water from the Barouk-Beieddine irrigation scheme that will be diverted off Nahr Barouk. No water is expected to be directly pumped from the lake.
If productive land, with a water spring included, is in the expropriated area and the other part is out of it, will that other part receive its irrigation water directly from the lac?	Such cases will be reviewed individually. If part of a plot is expropriated and the remaining part is rendered unviable, perhaps because of the loss of buildings, loss of access, or loss of water source, Lebanese law requires GoL to purchase the whole plot if the owner so insists.

## Session 3: Local authorities and residents in the vicinity of Bisri Dam and Nahr Awali

## Location/Date: Mazra'at el-Dahr Municipality/February 02, 2013

مشروع "زيادة تغذية منطقة بيروت الكبرى بمياه الشرب" إستشارات العامة المكان: مربعة الممكن العمر الزمان: 2013، 2013 مربعة عنور الحضور

		جدون الحصور			
الإمضاء	البريد الإلكتروني	الهاتف	المؤسسة	الإسم	
Alask	fuy, mushanter Chargioup.	01-750002 ext: 265	Ener 1	فای مشقق	1
Midel Klowy	MiCHFOURi402	03/620615	nott	Difus	2
HouloutEn	1 wal mi	07/1980090	sel asis	and the entry	3
1-yelande :	1	031445645	Edwinden These	2 V & Et A av	4
Reine		07/980320	alelaillade Il areap	ne peil	5
AR		A-0/845289	- nellacije	تارى عبد	6
45		031463477	عزرعة الع	جالے عبر	7
-AP	HJEralawfin acome	05/30 5 - 57	Men acrossie	nemp	8
avil		VyATICI	of cit and	ves rue	9
noughors		12, 200.24	illerie	Levis anown	10
with	eichenry@ gmail. Com	ATTTV >	mellacie	michalisp	11
John C. Davey	John Davez a darging con	01-79002	Dar Al-Hendard	Joh Darey	12
ter	elie alar rejulipedance		c'll buins	elie abou repulh	13
A.		01. 790002	"	11 de	14
14	assample de pull	01-981430,	6V1, 61/1 20	sty eiler	15
/	0-0	Luna and a second		- 1	16
					17
					18
					19
					20

	Mazra'at el-Dahr Municipality – 02 February 2013				
No	o Name Affiliation				
1	Fay Mushantaf	Dar Al Handasah			
2	Michel Kfoury	Ministry of Health			
3	Hayat Eid	Local resident			
4	Yolande Kozhaya Eid	Al-Sho'la Cultural Association			
5	Reine Eid	Al-Sho'la Cultural Association			
6	Chadi Eid	Local resident			
7	Jacques Eid	Local resident			
8	Hassib Eid	Chief of Mazra'at el-Dahr Municipality			
9	Jaafar Ghosn	BMLWE – Joun office			
10	Dori Habib Eid	Local resident			
11	Hani Elias Eid	Local resident			
12	John Davey	Dar Al Handasah			

Mazra'at el-Dahr Municipality – 02 February 2013				
No	Name Affiliation			
13	Elie Abou Rejaili	Dar Al Handasah		
14	Suhail Srour	Dar Al Handasah		
15	Assem Fidawi	Council for Development and Reconstruction		

Summary of issues raised at Mazia at el-Daner Session			
Hassib Eid Chief of Mazra'at el-Dahr Municipality	Response		
The costs for dismounting, displacement, rebuilding and lands cost to relocate Mar Moussa Church and Ste-Sophia Monastery must be covered by the project.	The cost of deconstructing the Church and any of the associated remains if will be decided to relocate will be covered by the project. A budget sum for this work will be included in the Resettlement Action Plan.		
The possibility of using the dam axis as a connection road between Chouf and Jezzine Cazas.	Due to security concerns, access across the top of the dam will be solely for operation and maintenance. The existing khirbit- Bisri Bisri road will remain open to the public to connect between the two Cazas. In addition, the Master Plan for surrounding development will consider if new road connections are required.		
Michel Kfoury Ministry of Health	Response		
Why has the possibility of using ground water resources not been considered?	The analysis of Non-Dam alternatives for GBWSAP included consideration of ground water. While the difficulties of ground water in the coastal plain are well documented, the potential for substantial abstraction in upland areas is clear from the performance of individual boreholes. Whether such potential is sufficient for supplying the quantities needed for GBA is uncertain. The comparison of alternatives concluded that ground water probably has the potential to contribute to some form of conjunctive use with surface water, but will not significantly reduce the need for dam storage to be the major source of supply. Notwithstanding this, the operational costs of pumping water from deep wells may prove prohibitive, even where saving, such as in the level of treatment prior to distribution, can be made.		
Unattributed	Response		
Concerns about the increasing air humidity that will favor the proliferation of Mosquitos during the hot summer months?	The proliferation of mosquitoes is a potential threat to any standing water body. Mitigation is primarily achieved through (i) efficient design that does not allow high water levels to overtop reservoir sides, and yet permits efficient shoreline drainage, both aimed at reducing ponding where mosquitos can breed, (ii) limiting seasonal growth of bankside and shallow water vegetation, and (iii) limiting public access to the extremities of the reservoir where wetland areas will develop, where access limitations will also promote biodiversity.		
The possibility of using the dam axis as a connection road between Chouf and Jezzine Cazas?	Due to security concerns, access across the top of the dam will be solely for operation and maintenance. The existing khirbit- Bisri Bisri road will remain open to the public to connect between the two Cazas. In addition, the Master Plan for surrounding development will consider if new road connections are required.		

## Summary of issues raised at Mazra'at el-Daher Session

## Session 4: Water consumers of Greater Beirut

## Location/Date: Hadat Municipality/February 06, 2013

مشروع "زيادة تغذية منطقة بيروت الكبرى بمياه الشرب" إستشارات العامة المكان: <u>بلدية الحبر جمس</u> الزمان: ٢٠٠٠٠ ٢٠٠٠ ١٠٠٠ عنه الحارف ط جدول الحضور

الإمضاء	البريد الإلكتروني	الهاتف	المؤسسية	الإسم	
-tel	elie abarejshipdargroup.		در النبسة-تساعر	ایلی الورجیلی	1
Coluctor	fayo muchantaf @ dorgroup	extracs	دار الهيديه. ستاي	خاي فسنتق	2
John Deve	ey John. Davey & dergroup. com		Don Al- Handaval	Idu C. Davey	3
Ē	3		1	1413 23 34 51 51	4
Ahot	aliharky Ohimidi	01-226170	halfleurk ste	2. CALLAND	5
-	)		41	in the polation of the	6
às.	25 boudi Dyabor. com	03-656203	B. E. Prt.	عبور زهر	7
0/0	MiCHFO PRi 40 Dete	03/620615	D.o.tt	ajus dre	8
	TNFOQUADAT.GOV.LB	VALOOFY,	- indering	Cas col J.P.	9
all	A	03-528536	allevalziec	and ale	10
75 4		03-672933	stradiate ile	عد فرص مزان	11
dature of	paylada verp place 6	403-201398	anyl,'s	il in iti	12
	1		- 6 -		13
		944 (			14
					15
					16
					17
					18
#J					19
					20

	Hadat Municipality – 06 February 2013				
No	Name	Affiliation			
1	Elie Abou Rejaili	Dar Al Handasah			
2	Fay Mushantaf	Dar Al Handasah			
3	John Davey	Dar Al Handasah			
4	Ali Al-Harakeh	Hareil Hreik Municipality			
5	Abboud Zahr	Design Engineering Partner			
6	Michel Kfoury	Ministry of Health			
7	Georges Edward Aoun	Chief of Hadat Municipality			
8	Georges Haddad	Hadat Municipal Council			
9	Abdo Gerges Cherfane	Hadat Municipal Council			
10	Nayla Raad	Dar Al Handasah			

Unattributed	Response
What measures will be taken to deal with the sewage water discharging from surrounding villages into the river.	The government recognises the problem. Most villages already have sewage collection, and the construction of sewage treatment for all those villages within the dam catchment will now be prioritised.
It is nonsense to augment the water supplies to GBA without addressing the critical issue of water leakages throughout the existing networks.	Indeed it is. The GBWSP currently enhancing short-term supplies make provision of extensive leak detection and network upgrading.
Can you please better explain the interface between the GBWSP and the GBWSAP!	GBWSP is an on-going project to improve the short-term availability of water throughout GBA. Some additional water will be provided, but most improvements will come from the reduction of leakage and other losses and improved metering. GBWSAP focuses on the augmentation of the post-GBWSP situation to identify sources for additional water to meet medium and longer term demand.
	One of the key advantages of the GBWSAP is that will use some of the GBWSP facilities and infrastructures, in delivering the additional amount of water to GBA, resulting hence in a-cost- effective project.

## Summary of Issues Raised at Hadat Session

1

## Session 5: Local authorities and residents in the vicinity of Bisri **Dam and Nahr Awali**

## Location/Date: Aamatour Municipality/February 09, 2013

#### مشروع "زيادة تغذية منطقة بيروت الكبرى بمياه الشرب" إستشارات العامة - المكان عياطور - دار البلدة الزمان المحي في 19 م) ١٠٠٠ المعامة ١٠٠٠٠ مبما جدول الحضور الامضاء البريد الإلكتروني الهاتف المؤسسة الإسم Khaled. ghannam@dargroup. 01/790002 دار المندة ( شام وشاري خالد عنام K iel 1 00ashiro @ terra.net. 4. 0/2/152 (in 10-2) (i) (all 9, 9, 1) 2 PRESCUZAZI BYEM

//	ashiro Citera ner.	infelle	121212121	( while a	-
200		KASVVIIJ	it 3, 4 a 1, 5 4, 8 4;	stil Eito	3
-00		7796440		12/ 5/ 60/ 21	4
Tust		MR JPAO.V	/	الخسك ودم الجشق	5
· La		YENEITY	فنلى	This is ling	6
and.		114747411	1	ard cate	7
rela-		.X-V-K7-		a) فوت الم الألغ	8
ma		XULATS Q Q	, wiew , d.	القي زار	9
TE		121AVROLO	or to Circo 2 -	2 als u apr 2	10
A		V-942 NYV	181821	an in 15	11
· · · ·		03/830420	ad isize dil	12 jak	12
0.5		14/19522.		11/41 - hot	13
V' torisi		VI/ looch,	ele and Ceril	welling will	14
itte	-	03 698101		id inclic ossi	15
H.M	failed_als a hotawild	0334158	grilo 21 chile	هوار عادل عد المحد	16
Apts		03/601308	اتاذ	12 albrel	17
Sums		03/704946	اين رتب لديد عديد	انين الدستقر	18
Sout		03/921701	12 Levisie	issi na	19
16		70/817678	فتأرب بن عالهوا	حسب جد لحمر	20
	A Contraction of the contraction	in the stand als a hat and a	Кляуула J Кляуула J Кляуула J Кляула Кляула Кляула Кляула Кляула Кляула Кляула Клада Клаура Клада Клаура Клара Клара Клаура Клара Кл	КЛЕVVII JIP 3. 4 С. J	Image: State of the state

### مشروع "زيادة تغذية منطقة بيروت الكبرى بمياه الشرب" إستشارات العامة- المكان: بليرين محيا حجر بالزمان. 0.12

	and the second s	جدول الحصور			
الإمضاء	البريد الإلكتروني	الهاتف	المؤسسة	الإسم	
2	2	05311418		relinear jul	21
The	-	5311994	عتار عالجور	عان مون عيرالم	22
Sin St.	/	05/311 049		elis ilporti	23
flitter			دار الهنده	فاى مشتقل	24
John C Davey	John Daveyo dargroup com	01-790002	Der Al-Kanlaval	Joh Davey	25
A	Scheil . Scourd Rer gray		11	inter	26
TRA	0	50072-10	1 amys	due pichi	27
2.	A contraction of the	=	2.14LE	is all'	28
	a day and a second				29
Charles and the second					30
		and the second sec			31

	Aamatour Municipality – 09 February 2013			
No	Name	Affiliation		
1	Khaled Ghannam	Dar Al Handasah		
2	Roger el-A'chi	Preseident of Chouf Municipalities Assembly		
3	Hikmat Bilal	Chief of Haret Jandal Municipality		
4	Ramez Amine Abou Chakra	Unaffiliated		
5	Najib Wadi' Abou Chakra	Unaffiliated		
6	Rodwan Abou Chakra	Technician		
7	Hikmat Fares	Unaffiliated		
8	Ma'moun Badi' Abou Chakra	Unaffiliated		
9	Rif'at Fares	Rabi' Fares Representative		
10	Issam Bou Mehdi	Unaffiliated		
11	Samir Abdel-Samad	Aamatour Municipality		
12	Riyadh Abou Chakra	Health Inspector – Ministry of Health		
13	Jamil Abou Chakra	Unaffiliated		
14	Anwar Abdel-Samad	Aamatour Municipality		
15	Fadi Adel Abdel-Samad	Unaffiliated		
16	Fouad Adel Abdel-Samad	Civil engineer and University professor		
17	Bassem Camille Abou Chakra	Lecturer		
18	Amine Abou Chakra	Vice-chief of Aamatour Municipality		
19	Said Abou Chakra	Municipality Council Aamatour		
20	Hassib Abdel-Samad	Aamatour Ex-Moukhtar		
21	Anwar Badi' Abdel-Samad	Unaffiliated		
22	Adnan Farhan Abdel-Samad	Aamatour Moukhtar		
23	Ziad Hani Abdel Samad	Unaffiliated		
24	Fay Mushantaf	Dar Al Handasah		
25	John Davey	Dar Al Handasah		
26	Suhail Srour	Dar Al Handasah		
27	Elie Abou Rejaili	Dar Al Handasah		
28	Nayla Raad	Dar Al Handasah		

Summary of 1550	Jes raised at Aamatour Session
Unattributed	Response
It has been now very long time the promised project has not come yet to the light will all consequences of hindering the residents locals activities in the area. Hope that will not take longer anymore to see it.	Comment noted. CDR and the ESIA consultant also hope the project will now proceed to conclusion.
The issue of balanced development is crucial. It is a big mistake to only be concerned with supplying GBA at the expenses of the area where that water will come from. If things proceed as they are, GoL will favor over populating already highly populated Beirut leaving behind the remote areas. What will the project bring to the local Chouf and Jezzine villages ?	It is common practice to move water from rural areas with plentiful resources to urban areas that suffer shortages. surrounding villages in Chouf and jezzine will benefit from improved infrastructure such as sanitation and from the economic oppoertunities provided by future development.
will the project be a copy of Qaroun Lake with all its negative impacts especially in polluting and degrading the environment?	Both CDR and the design consultant are aware of the problems of Qarouan and are determined to avoid them at Bisri. The water quality at Bisri is in any case much improved over that from Qaroun.
The owners of the inundated lands will lose while those on the shorelines will see their lands values skyrocket. Compensation for the former should be taken from the latter.	In accordance with both Lebanese law and international funding agency procedures, all land expropriation will be undertaken at full prevailing market value.
There is No coordination between governmental institutions as lately DGUP declared 15 plots to be ''archeological reserves" without noticing CDR	The ESIA consultant is aware of the various land use designations across the project area, the presence of sites of cultural heritage, and has developed proposals for their rescue.
Did the project consider desalination alternative to avoid disrupting the lives of local residents?	The desalination option was one of the considered alternatives. While it might be feasible and reliable, it has many disadvantages, such as requiring a heavy industrial plant on the coast, generating large quantities of highly saline brine that will impair seawater quality, and will unacceptably increase the cost of water to consumers.
Relocating the archeological remains and buildings that are highly valued by locals is not a simple stones transfer from one to another place, as the consultant suggests.	The Consultant apologises if he gave that impression. Although the process is complex, it is one that is well practiced in many countries providing adequate budgetary allowances are set aside.
Is there any Master Plan for the whole project area?	The ESIA Consultant has recommended the development of a Master Plan for the Development of the Bisri Lake Shoreline and Surrounding Areas, but this is outside the scope of the present study.
How deep will the roman columns will	At the present time the roman columns are expected to

## Summary of issues raised at Aamatour Session

Unattributed	Response
submerged by water ?	be under 50-60 metres of water.
When is the commencement of construction works expected ?	The date of commencement of construction remains to be determined.
Because agriculture is the main source of income in the area, this is a project to displace Chouf residents.	Relatively few permanent residents of the project area and its surroundings will be involuntarily resettled. while loss of agricultural employment and income will be unavoidable, new economic opportunities will result.
What about the hydro-power generation?	Bisri Dam will include provision to generate hydropower and the maximum possible capacity for the available resources will be installed.
Why were local NGOs not invited to the consultations?	Local NGOs have been identified in the Draft ESIA. It is assumed that those responsible for inviting them to the public consultation sessions did so. NGOs that could not attend are welcome to contact the ESIA Consultant as advertised at the sessions.

## Session 6: Local authorities and residents in the vicinity of Bisri Dam and Nahr Awali

## Location/Date: Mazra'at el-Chouf Municipality/ February 09, 2013

## مشروع "زيادة تغذية منطقة بيروت الكبرى بمياه الشرب" إستشارات العامة- المكان: ٢٠٠٠ ٢٠٠٠ الحضور جدول الحضور

البريد الإلكتروني				
9.33 1	الهاتف	المؤسسة	الإسم	
	4-1-266	<i c="" mayo<="" td=""><td>125/10,00</td><td></td></i>	125/10,00	
Chanki ZIBIAN @	03/699544	studio la cient	à li sile	-
hot moil. con				
			زاد مهب	1
		Wold Grade Cal	anell app cilie	+
Spuhadin 2006 a hot mi		التغشي أكرمزى	when the	+
	71/190324	ور الواد	cred fi	+
>	03/334732 4	lefair right	- در الخيري	+
	03/613016	المست فلا له مادي ال	- Steres	
	1.7(.)		- Julan	
		E Leil ares	C. C. S. P. The	
		A 00 000	See P	2
	X/AX		iles in init	-
ayento carcer 1	b. 1/21124.	15, ), il 1 23	is is alle	
J. J. S.	ofter eq1	in in	ro poice	
	-	isilizis	فانه م ند ما آلس	
-	2013/24/26	· (2) ' ; b, 1	S. بور في المفي	
	3/623426	4'silo'sill	خى ن غددى	
ulon ()	14, 95. 954	ice - ) asis	chall 2 anes	
	hut meil.com	Chautsi ZIBIANO 03/649544 hot mail.com 70904011-052010 03/7019274 500hadia 20060 hotmilo2/630092 71/190324 03/675876 03/675876 03/675876 04/20120 03/675876 04/20120 03/675876 04/20120 03/6740426 03/633428	Chanki ZIBIANO 03/649544 54 54 50 10 10 10 10 10 10 10 10 10 10 10 10 10	Chanki ZIBIANO 03/649544 544 544 544 54 54 54 54 54 54 54 54

## مشروع "زيادة تغذية منطقة بيروت الكبرى بمياه الشرب" إستشارات العامة- المكان: جربي عجر المستشريت الزمان: ٩ بحما ل ٢٠٠٤ الملار

جدول الحضور

الإمضاء	البريد الإلكتروني	بوري ، مسور	المؤسسة	الإسم	
VI BIT	<b>Ç</b> 35 († 23.)		· · 11	21:600	21
VI W T	arch - yeh ya Al hot mail a	-0, TC. 114	الإب النفذين الإنتزاعي	الحرفة القال	22
R.	and property and	VILV KIN	しんい ひょうきょう ちょ	creed als cine	23
201	3	71-819699	P. P. JUETI	anillas - inte	24
E.		VALINY.	6 11 as 1/2 , lis	in an ala	25
CH -	mativanzebiano	* 10404.	1	موارعيف وتدلي	26
8	Gmailco	7~		1 ing age wight	27
- hoge	-	03-011047	حالك مزرمة الثعن	1 alusicosop	28
R	zebianamine yahr	03-259166	102 31	اصم دنيان	29
260	d low	70-794040	كال بارية فزرعة لو	ALCED !!	30 31
the		70/435593	- i de la la	فادي البغيل	31
Ates			ustacis all	Genighan and	33
History			2 ALLING IS	Cerie CSLS	34
John C. Devery	Jehn Davey 2 dargung. com	01-190002	Der Al- Hardaval	John Davey	35
As	Shed Son Odergray.ca	1 1	a sigles	us, all'	36
<i>A</i> ,	-	9	anyis	2)	37
	-				38
					39
					40

	Mazra'at el-Chouf Municipality – 09 February 2013		
No	Name	Affiliation	
1	Elie Abou Rejaili	Dar Al Handasah	
2	Shawki Zebian	Retired General Army	
3	Ziad Saab	Kahlouniyeh Municipality	
4	Adnan Shahine al-Be'ainy	Financial Inspector at Social Security Bureau	
5	Salah Bou Hadir	Central Inspection	
6	Nabil el-Be'ainy	Employee at Lebanese Parliament	
7	Selim Khoury	Representative of Social affairs Minister	
8	Youssef Maksoud	Chief of Wadi-el-Set Municipality	
9	Mohamad Hassan el-Be'ainy	Unaffiliated	
10	Hussein el-Be'ainy	Unaffiliated	
11	Hatem Mohamad A'jab	AI-Ta'adod Association	
12	Shakib Hussein A'jab	Unaffiliated	
13	Chafik Amine Zebian	Unaffiliated	
14	Assem Fidawi	Council of Development & Reconstruction	
15	Ghassan Bou Karoum	Citizen	
16	Ghandi Youssek el-Be'ainy	Mazra'at el-chouf	
17	Mohamad Youssef el-Be'ainy	Mazra'at el-chouf	
18	Ghassan Mahmoud A'jab	Private business	
19	Wajih Mohamad el-Be'ainy	Mazra'at el-chouf	
20	Rafik Zebian	Mazra'at el-chouf	
21	Yehya Bou Karoum	Social Progressist Party	
22	Afif Soulaiman el-Be'ainy	Mokhtar of Mazra'at el-chouf	
23	Osmat Salim el-Be'ainy	Free lancer	
24	Walid Adib Bou Karoum	Mokhtar of Mazra'at el-chouf	
25	Marwan Afif Zebian	Unaffiliated	
26	Al-sheikh Mas'oud Bou Karoum	Unaffiliated	
27	Hamdi Zebian	Land owner	
28	Amine Zebian	Mazra'at el-chouf	
29	Jihad A'jab	Mazra'at el-chouf Municipality	
30	Fadi el-Be'ainy	Mazra'at el-chouf Municipality	
31	Youssef el-Be'ainy	Mazra'at el-chouf Municipality	
32	Fay Mushantaf	Dar Al Handasah	
33	John Davey	Dar Al Handasah	
34	Suhail Srour	Dar Al Handasah	
35	Nayla Raad	Dar Al Handasah	

Summary of issues ra	Summary of issues raised during Mazra'at el-Chouf				
Unattributed	Response				
The project must generate direct benefits to the local residents, either in employment or new business development. Dam operational staffing should favour local residents and local equipment.	The project is expected to afford new economic opportunities. Dam operational staffing and equipment will be a matter for the BMLWE.				
Will Mazra'at el-Chouf Municipality have a role in operating the dam and what would be the direct financial return of the latter?	The affected municipalities may expect to be involved in the management of the reservoir shoreline and surrounding areas. The taxes paid by new developments will enhance municipality income.				
Will the compensations be fair to all involved farmers considering that farming is the main income generating activity of many of them ? and if compensation is ''not fair'' will the owner have the right to appeal?	The expropriation of all lands, property and assets will be executed in accordance with Lebanese law amended where necessary to meet international funding agency requirements. the Right to Appeal is already incorporated into Lebanese Law.				
Will the negative previous experiences on Karaoun dam be avoided on this project?	Both CDR and the design consultant are aware of the problems of Karaoun and are determined to avoid them at Bisri. The water quality at Bisri is in any case much improved over that from Karoun.				
What will happen to Mar Moussa church?	The community has expressed a strong desire to see the church moved to a new location and the ESIA Consultant is recommending that this is provided for within the project.				
Nabil el-Beainy Employee in the Lebanese Parliement	Response				
The company that will owe the project in the future must include the owners of lands under expropriation as shareholders.	The development of Bisri Dam and reservoir is a public sector project and as such will be 'owned' by MEW on behalf of GoL, and operated by BMLWE.				
Marwan Afif Zebian	Response				
Lands owner	Kesponse				
Will there be any power generation plant to meet at least the needs of local villages ?	A hydroelectric power plant will be provided at the dam. its capacity and service area has yet to be determined.				
Shawki Zebian	Pesponse				
<b>Retired General of Lebanese Army</b>	Response				
Re-run a new Public Consultation session showing better the economic feasibility of the project supported by all types of tables, maps, graphs, etc ?	The present PC session included a summary of the economic feasibility. For additional information, attendees are welcome to contact the Consultant as advertised in the session or await the public availability of the ESIA reports on the CDR website and World Bank <i>Infoshop</i> .				
Directly involve municipalities in the construction works, equipments, etc.	This is primarily an issue for the dam construction contractor.				

In addition to the fair compensations for the expropriated lands, support directly the induced development initiatives in the local villages especially in terms of touristic projects.	Expropriation will be undertaken in accordance with Lebanese Law and funding agency provisions. While the Consultant has recommended the development of a master Plan for shoreline and surrounding area development, these are most likely to be implemented by the private sector.
Favor the lake surrounding villages in terms of Hydro-power supplies from the dam.	The final capacity of the hydropower plant remains to be confirmed, but is likely to be limited by the restricted dry season river flows.

**PowerPoint Presentation** 

der der sticherdenets	مشروع زيادة تخلية ملطلة بيروت الكبري بنياه الشرب دراسة عليم الأكر البلش والإمتداعي	<u> 8</u>	矣
Presenter	rs	قدمون	المة
	ور المقدم الرئيسي لهذه الندوة	لسيدة روى الدرياس بد	منقوم ا
		ىر للاجابة عن اسللتكم:	کما حض
	ور رئيس الجلسة	، سرور - الذي سيقوم بدو	د. سهيز
نذية منطقة بيروت	الاثر البيئي والاجتماعي المشروع زيلاة ت	<b>دايفي-</b> قائد فريق تقييم ا ي بسياه الشرب	
	ي مجل البيئة	فاي مشنتف- مختصة في	الأنسة أ
الجيو تقنية	ثر  البيئي والإجتماعي اخصائيين في مجال		
	والحصائيين اجتماعيين	بدرولوجيا وبناء المدود و	والهو
د عاصم فيداوي -	التي تتجاوز النطاق المباشر للمشروع السي	ىر للاجابة على الاسللة ا	كما حض
	طقة بيروت الكبرى بمياه الشرب لدى مجلم		

der al-handesah	<u>æ</u> 🖲	
نة بيروت الكبرى بمياه الشرب ز البيني والإجتماعي حلة الأرلى	در اسة تقييم الأث	مشروع
Greater Beirut Water Supply Environmental and Social Phase I		

	مشروع زيلاة لطاية منطلة بيروت فغيري بنياه الشرب د راسة تقيم الأكر الليلي والإمتحامي	A 🔕
Outline		العناوين
المواقع المقترحة نملة للمدود بة البيئية والإجتماعية تملك الاراضي	<ul> <li>متازنة بين</li> <li>متازنة بين</li> <li>الأثار المحة</li> <li>خطة الإدار</li> <li>وت</li> <li>حلة الحد من إسا</li> </ul>	<ul> <li>الوضع الحلي لإمدادات المواه</li> <li>شع المواه في لبنان</li> <li>الوضع الممتقيلي المتوقع</li> <li>مملاجة مشكلة شع المواه</li> <li>مشروع زيدة تغتلية بملقلة بير</li> <li>مشروع زيدة تغتلية بملقة بير</li> <li>الكبرى بمواه الشرب (عمر)</li> </ul>

	مشروع زبادة تغاية منطقة بيروت القوري بمواه الشرب دراسة نقيم الأكر القباي والإجتماعي		۲	æ
Objectives	of this session		ف الندوة	أهدان
		اليوم هي:	اف الندوة	إن أهد
بمياه الشرب.	وع زيلاة تغذية منطقة بيروت الكبرى	ن نطاق مشر	ح أولي ع	1. ئىر
ِ الْبِيئية والاجتماعية	الأولي للاستشاري فيما يخص الأثار ي.	فص التقييم إيجابي والمط	عرض مل لة، منها الا	2 . ع المحتم
، وتسجيل ملاحظاتكم جتماعي.	مأن المشروع، الإيجابية منها والسلبية بـار خلال عملية تقييم الأثر البيئي والإ	ن تعليقاتكم بنا ها بعين الإعا	صول علم دلتكم لأخذ	3. الح وإقترا.

der tratterten	مشروع زيادة لطية منطلة بيروت فقيري بعياد الشرب دراسة طليع الأثر البلي والإهتمامي		۸	
Lebanon's	Water Stress	، لبنان	المياه في	شح
كمية كبيرة مفقودة الى	ب 735 مليون متر مكعب/سنوياً، تذهب	المياه السطحية	بموع تدفق	• بقدر مم
				البحر
	ي لبنان إلى العوامل الثالية:	قطاع المياه في	باب مشاكل	• ئعود أم
	فعالة ومحدودة وقديمة	، وتوزيع غير	، شبکات نقل	/
	التعرفة المتعلقة بالاستهلاك	ادات و هیکیلیة	فياب العدا	1
مالحة	ياه الجوفية، مما يؤدي الى تسرَّب المياه ال	، استخراج المد	، الافر اط في	1
	ِ الْمحسَبَة والْضَعْف في استَرداد التَكَانَيْف	من المياه غير	، نمية عالية	1
	بنية التحتية الحديثة للمياه	لاستثمار في ال	، نقص في ا	1
		القدرة المؤمس		
	المشاركة العاسة	بي و المشورة و	، غياب الوع	1

A ۲ الوضع الحالي لامدادات المياه


## Present Water Supply Situation

 بقدر عدد سكان لبنان بـ4.4 مليون (2010)، 46% منهم يعيشون في بيروت الكيرى وجبل لبنان يتلقى 1.9 مليون شخصاً المياه من جعيتا عبر محطات المعالجة في الضبية وأبار الدامور وعدة مصادر ثانوية، إلا أن امدادت المياه غير كافية وغير متوازنة مومسياً

 تتلقى بعض الاسر الميله من الشبكة العامة لأقل من 3 ساعات يومياً في منطقة بيروت الكبرى تعتمد الكثير من الاسر على:

(أ) المياه الجوفية من الأبار ذات البنية المسعيفة و غالباً غير قانونية

 (ب) شراء المياه من الخزانات العائدة للقطاع الخاص، منها ما هو غير صائح للشرب (ج) مياه الشرب المعبئة ذات الكلفة العالية ومنها ما هو غير صالح للشرب



#### 4 . **Predicted Future** الوضع المستقبلي المتوقع

#### Situation يقدر عدد سكان بيروت الكبرى بـ1.9 مليون (2010)

- من المتوقع ان يصل عدد سكان بيروت الكبرى الى 2.3 مليون بحلول العلم 2035 من المتوقع أن يصل الطلب على المياه المنزلية والصناعية إلى 341 مليون م١٩لسنة بطول العام 2035
  - تقدر مصادر المياه الحالية بـ 101مليون م<sup>3</sup> السنة
- تقدر حصة منطقة بيروت الكبرى من جر مياه الأولي إلى بيروت بـ 40 مليون م<sup>3</sup> السنة
- يقدر حجم المياه الذي سنتوفر من سد بسري، جنّة، والدامور بـ155 مليون م<sup>3</sup>/السنة
- الحد من الطلب من خلال ضبط الهدر في الشبكات، وتركيب العدادات وتوعية العامة

أطلقت الحكومة اللبنانية من خلال وزارة الطاقة والمياه، مجلس الانماء والاعمار

ومؤسسة مياه بيروت وجبل لبنان مشروع حر مياه الأولي إلى بيروت لسد العجز الحالي وضملن الامدادات الممتدامة لتثبية الطلب على المدى القصير والمتوسط

مسيتم من خلال المشروع نقل 50 مليون متر مكعب (40 مليون لمياه الشفة و10 مليون

للإستعمالات الصناعية) من مد القرعون، وعين الزرقا، ونبع نفق جزين والنهر الأولي

الى جون عبر قناة قائمة، ثم نقلها في قنة جديدة الى خلدة ومعالجتها في محطة جديدة في

#### 2 <u>a</u> ۲ معالجة مشكلة شح المياه Addressing Water Stress (short-term) على المدى القصير (2) يتضمن مشروع جرّ مياه الأولى إلى بيروت : √ نفق بطول 27 كم محطة المعالجة في الوردانية خزانات في الحدث والحازمية

مشروع زيادة تغذية منطقة بيروت الكبرى بمياه الشرب GBWSAP (1)

اجراء مراجعة تقنية، إقتصادية، بيئية، واجتماعية واسعة، من ضمنها تقييم اولي للائر

اجراء تقييم للاثر البيئي والاجتماعي من الفئة أ، من ضمنها خطة ادارة بيئية، وإذا لزم

البيئي والاجتماعي لكافة المصادر البديلة واقتراح الخيار مغضتل

الإمر ، مستندات اعادة الإسكان، للخيار المفضل الموافق عليه

√ عدادات

A

المرحلة الاولى

المرطة الثانية

## شبكات توزيع

<u>æ</u>

ينقسم مهام المشروع الى مرحلتين :

dar der at handanate

#### <u>A</u> ۲

الوردانية بغية توزيعها على المستهليكن في بيروت الكبرى .

معالجة مشكلة شح المياه على المدى الطويل

A

🙈 🛞 🚊

معالجة مشكلة شح المياه

على المدى القصير (1)

#### Addressing Water Stress (long-term)

der er

Addressing Water Stress

(short-term)

 بدأ مجلس الانماء والاعمار، بالتعلون مع وزارة الطاقة والمياه ومؤمسة مياه بيروت وجبل لبنان، مشروع *زيلدة تغذية منطقة بيروت الكبرى بمياه الشرب* GBWSAP بغية تحديد وسائل تعزيز المياه في بيروت الكبرى الاكلر استدامة بيئياً والمقبولة اجتماعياً كي تلبي الطلب على المدى الطويل.

### 2



#### خىرون دەن تەرىپان خىلى مۇرى ئەر ئويەن قىرى بەن قىرى بەن قىرى بەن قىرى بەن قىرى بەن قىرى بىدەن قىرى بىيەن قىرى درما ھەر كار قىلى روز مەندى

مشروع زيادة تغذية منطقة بيروت الكبرى بمياه الشرب GBWSAP (2)

سوف يتبع تقييم الأثر البيئي والإجتماعي للمشروع المعايير الدولية مثل
 ضمقات البنك الدولي، وذلك وفقاً لمياسة الحكومة اللبنانية.

 تم تكليف دار الهندسة (شاعر ومشاركره) لتحضير الدراسة، نظراً لخبرتها العلويلة في مشاريع البنى التحقية، ولكونها لم تقم بإعداد أي من الدراسات التي ستم مراجعتها.



	يوع زيادة تخلية منطنة بيروت القران سياء الشرب دراسة تقيير للأثر البياني والإحتدامي	÷ 🎊 🛞 🏨
Alternative So of Water	ource	الخيارات التي سيتم البحث فيها
	5. بناء المىدود	1. خیار الـ <<لا مشروع>>
ā.	6. المياه الجوف	2. التحسين بالتوزيع
بحر	7. تحلية مياه اا	<ol> <li>الحد من التسرب</li> </ol>
الأمطار	8. حصاد مياه	<ol> <li>تخفيض المياه غير المحتمية</li> </ol>
الصرف الصحي	9. معالجة مياه	
































6

	ع زبادة تخلية منطلة بيروت الكواي بنياه الشرب دراسة تقيم الأثر البيلي والإجتاعي	entre 🎑 🌺 🗝
Jannah Dam Nahr Ibrahir		سد جنة على نهر ابراهيم (7)
		N/A
合理的		

	فقيري بنياء الشرب والإجتناعي	ىشرىع زيادة تغلبة منطلة بيروت د راسة عليم الأثر البيلي	<u> </u>	۵.
Comparis Three Sit			واقع الثلاثة	مقارنة بين الم
حجم التبميع	مسلمة اليعيرة	الارتفاع المقترن	اللهر	السد
128 مليون م <sup>3</sup>	5.9 كلم <sup>2</sup>	74 م	نهر الاولي	يسري
32 مليون م <sup>3</sup>	1.2 كلم²	90 م	نهر الدامور	الدامور (موقعين)
37 مليون م <sup>3</sup>	1.0 كلم <sup>2</sup>	105 م	تهر ابراهیم	جنة
37 مليون م <sup>ر</sup>	1.0 کلم	105 م	نهر ابراهیم	جنه

Potential Impacts of Dams (2)	للسدود (2)	لآثار المحتملة
	1. الآثار الدائمة	
مىلېي	ايجابي	نسقة
<ul> <li>فقص في موارد المياه السطحية</li> <li>تخفيض موارد الري وزيادة في التلوث</li> </ul>	<ul> <li>السيطرة على الفيضان</li> </ul>	· ادارة الحوض الأسقل
•فقدان النباتات الطبيعية •فقدان النتوع البيولوجي البري والنهري •تقرّير على موارد الأسماك	<ul> <li>إيقام بحيرات وموائل طبيعية جديدة</li> <li>تكاثر انواع جديدة: النباتك،</li> <li>الطيور المانية، الزواحف</li> </ul>	، التنوع البيولوجي والموائل الطبيعية
•تهجير المقيمين والاحمال التجارية •أثار خاصة على القلف الضعيفة	<ul> <li>توفير فرص اقتصادية جنينة</li> </ul>	ا عادة الإسكان القسرية
•ترّايد الأمراض المتعلّقة بالنياه •ترّايد مخاطر الزلازل •سلامة المدود	<ul> <li>تحمين الوصول الى الخدمات الصحية والاجتماعية</li> </ul>	الصحة العامة

ential Impacts Dams (1)	للة للسدود (1)	الآثار المحتم
	1. الآثار الدائمة	
سلبي	ايجابي	ئمسالة
• خسارة المناظر الطبيعية والاراة الزراعية • خسارة المجتمعات، المنازل، و.« الاعمل	<ul> <li>تحسين الوصول من والى الأراضي المجاورة للسد والبحيرة</li> </ul>	• استملاك الأراضي
•صعوبة الوصول إلى بعض الأما •الترميك •تأكل الترية •سلامة السد	<ul> <li>توفير مصدر إضافي للمواد والطافة</li> <li>القوام بأنشطة ترفيهية في محيط السد والبحيرة</li> </ul>	• تجميع المياه
•جرف المنشق المبنية	<ul> <li>تنمية السيلحة والانشطة الترفيهية</li> <li>فرص حمل جديدة</li> </ul>	• ادارة الحوض الأحلى

der at handsaah	مشروع زيادة نخية منطقة بيروت الكرى سياه الشرب دراسة عليم الأثر البليل ولإردادادي		۵	æ
Environmer Managemer			البينية	الإدارة
ة عن المشروع، خلال	. ، وإدارة كل من الآثار الملبية الناتجا	لتفادي، الحدّ	فتراح سبل	. سيتم إ
	يل.	لبناء، والتشغ	لتصميم، وا	فترة ا
	ة والإجتماعية.	للإدارة البيئي	عداد خطة	• سيتم إ

سيقوم المقاول بتحضير خطة للإدارة البيئية خلال قترة البناء.

الآثار المحتم	ىلة للسدود (3)	Potential Impacts of Dams (3)
	2. الأثار ال	ىركتة
المسالة	ايجابي	سلبي
<ul> <li>الأثار خاتل</li> <li>فترة اليناء</li> </ul>	<ul> <li>التوظيف المؤقث</li> <li>الطلب المتزايد حلى الخدمات المحلية</li> </ul>	<ul> <li>الآثار الاعتيانية الناجمة خلال البناه: ضجيع، خبار، إعاقة في حركة السير</li> </ul>
	3. أثار ما بع	. البناء
<ul> <li>الأثار</li> <li>التشغيلية</li> </ul>	<ul> <li>توظيف مشغلي السد والمحطة</li> <li>انخفاض في الفياضنانات الأقلينية</li> <li>انخفاض في تأكل التربة في</li> <li>الحوض الأسفل</li> </ul>	<ul> <li>•زيادة في انبعالك غازات الإحكيان الحراري</li> <li>من محطة توليد الكهرباء والبحيرة</li> <li>•إحشان زيادة الثلوث في الحوض الأسقل</li> <li>خسائر بسبب التبخر</li> <li>•حسائمة السود</li> </ul>

7

der trattorisch	مشروع زيادة نظية منطلة بيروت الغيري بعياء الشرب دراسة عليم الأثر البيان والإمداعي		۵	æ	
Your Opinior	n Matters		يهمنا	رأيكم	
	ركم بعد أن اطلعتم على المشروع.	وجهات نظ	ڏن معرفة	نود ا	
لا نترددوا بطرح أي سؤال والاشارة الى أية هواجس، أو إبداء أي ملاحظات.					
	ية البيئية أو الاجتماعية؟	الأثلر الأول	ي بنظركم	ما هم	
كيف يُحتمل ان يتأثر الاشخاص الذين تمتلونهم؟					
		بتمعكم؟	ميتلار مم	کيف	
	کم؟	انتم وعاتلت	منتثارون	کيف	

der der stihandenah	ع زيادة لخابلة منطلة بيرونه القوري بمياه الشرب دراسة نقيم الأكر البياريوالإجتادا ي	<sup>مشر</sup> د	۲	æ
Land Take Mitigation		ڭ الاراضي	الحد من إستملاك الاراضي	
	ادة الإمىكان.	ملاك الأراضي وإعا	, علال لاسا	• تطبيق
عن الأسر والشركات.	للله توفير المطومات اللازمة	عي واقتصلاي من مُ	بممتح اجتما	• القيام
اب والمقلقة .	، بأقل حدّ سكن من الاضطرا	ن عملية الإستملاكات	نسان تحقية	بغية ه
	<sup>i</sup>	متعلقة بإعادة الاسكا	reap h	



مشروع زبادة تخلية منطقة بيروت الغرى بمياه الشرب دراسة تقير لأكر البكروالإحمادين 🏯 🛞 🌲 dar see Addressing Public استشارات العامة Consultation المكان جلسة تحديد النطاق التاريخ ندوة مع المعنيين في القطاع مجلس الانماء والاعمار 3 نيسان مد بسري بلدية مزرعة الضهر 10 نيسان مد الدامور بلدية دميت 12 نيسان 21 نيسان بلدية قرطبا مد جنة مستهلكو المياه في ضواحي بيروت الجنوبية بلدية الحدث 24 نيسان ممتهلكو المياه في مدينة بيروت 5 أيار سبتم عقد جاسات اخترى عند الطلب
 سبتم عقد مجموعة اضاعية من المضاورات لنشر نقائج تقييم الأثار النيئية والاجتماعية



**APPENDIX A3** 

APRIL 2012 PUBLIC CONSULTATION SESSIONS

## Introduction

At the outset of the EIA process, the preparation of the PD ESIA, a series of Scoping sessions was held during April and May 2012, commencing with an Institutional Stakeholders session at CDR offices in Central Beirut to which ministries, other governmental agencies and NGOs were invited. This was followed by separate meetings

in the vicinity of the three potential dam sites, that for Bisri being held at Mazraat El Dahr Municipality on Tuesday 10 April. Finally, two separate sessions were held for Beirut residents, the prime GBWSAP beneficiaries, at Hadath Municipality on Tuesday 24 April for southern suburb residents and in Downtown Beirut at Beirut Municipality on Saturday 5 May for Beirut municipality residents. All presentations and the subsequent proceedings were conducted in Arabic, but the Consultant's team was also prepared to present and respond in English and French had the need arose. The schedule for the Scoping Consultations is presented here after.

Public Consultation Session	Venue, Date and Time	Attendees
Institutional Stakeholders	CDR, Central Beirut	16
	Tuesday 3 April 2012, 10am.	10
Local authorities and residents in the	Mazraat El Dahr Municipality	22
vicinity of Bisri Dam and Nahr Awali	Tuesday 10 April 2012, 10am	23
Local authorities and residents in the	Dmit Municipality	15
vicinity of Damour Dam and Nahr Damour	Thursday 12 April 2012, 10am	46
Local authorities and residents in the Qartaba Municipality		20
vicinity of Jannah Dam and Nahr Ibrahim	Saturday 21 April 2012, 11am	28
Water consumers of Beirut southern	Hadath Municipality	25
suburbs	Tuesday 24 April 2012, 10am	25
	Beirut Municipality	10
Water Consumers of Central Beirut	Saturday 5 May 2012, 10am	43

The date and timing of all meetings was agreed with individual municipalities. For instance, the session at Qartaba was delayed because the village is largely unpopulated during winter months and was scheduled for a Saturday when those working in Beirut during the week could attend. Similarly, the Beirut session was scheduled for a Saturday to enable those at work during the week to attend.

Each session commenced with the introduction by the Project Proponent in which the scope and objectives of GBWSAP were outlined and the Consultant (Dar Al-Handasah) introduced. The Consultant then gave a presentation about the project before the floor was opened to attendees to air their comments and concerns. In order to focus on the expected concerns of the different audiences, the presentations varied slightly between sessions. The proceedings of all sessions were in Arabic.

As attendees arrived they were given a handout that related the nature of the project and the intent of the meeting. Shortly after the meeting commenced, to allow for latecomers, Attendance Sheets were circulated on which names, contact details and signatures were collected. Attendees were given the option to make comments or ask questions verbally or in writing. Those doing so verbally were also asked to record what they said in writing so that in addition to the immediate verbal response, a formal written response, could be provided. In the event, few attendees chose to record their comment in writing and as a back-up, one of the Consultant's team transcribed much of what was said.

The consultant's presentation in Central Beirut, which encompassed all the changes for the individual site meetings, copies of the Beirut handout, and copies of the original attendance sheets, are given in Appendix F to the present report. A photograph taken at each session is presented in this appendix as hereafter.

Attendees generally conducted themselves in an orderly fashion. Many of those in the vicinity of the dams recognised the potential for water supply, hydropower, and waterside developments, and were generally in favour. The session in Beirut was briefly disrupted after Mr. Fathi Chatila had expounded his well- documented views and a number of his supporters tried to shout down opposing views.

In the following pages the comments and concerns raised at each of the public Scoping sessions are documented and a considered written response given. While audience response was good, they were less enthusiastic about committing their comments to paper on the forms provided. There are therefore unattributed comments recorded by the consultant in addition to those for whom a speaker was identified.

The primary issues on which comments were made were:

- The extent to which local populations will be served with water and/or hydropower;
- The need to preserve archaeological, historic and cultural heritage;
- The impact on downstream agricultural activities;
- The opportunities for tourism and other job creating developments the reservoirs will afford;
- The impact on water quality of the general lack of effective wastewater treatment across the villages surrounding each of the reservoirs;

## **Session 1: Institutional Stakeholders**

### Location/Date: CDR/April 3, 2012

## مشروع "زيادة تغذية منطقة بيروت الكبرى بمياه الشرب" إستشارات العامة- المكان: مجمع الإعرار عادم الاعلن: 100 0 م 2/ 2/ ٤/ ٥٠ ٥ جدول الحضور الصحر المحمد المحمد من محمد من محمد من

r		جدون الحصور			
الإمضاء	البريد الإلكتروني	الهاتف	المؤسسية	الإسم	
f.	S-hul grow- Odurgrow	, Co-	2 in 11, 12	and the	1
puflustiontal	fag muchantafa good o		aries 1,5	cieño está	2
VV at 1 av	chamseddine @ terra.	net. Pb	- Ledal quell	تحدار هم مرالی:	3
mou	na-Es@yahoo.como1/6	48753 miles (1)	وزارة مأليه المدرية لعامة للثو	out when	4
Christ.	Z. Za Khow Dgomail.co-		مست روز در الحاقة الم	زبا د ز جغر	5
12-1.	rnemer Dcybenia. net.16	03/240553 alsi.	متارة وزير الطاقتم	رندلا في	6
Quere finits	GEBRAN 63 DILLOT MERIL.com	03/257099	مستسنام وزير الطافة	ULAP ULA.P	7
~~~~~~~~~~~~~~~~~~~~~~~~~~~~~~~~~~~~~~	emouscalli@cdr.gov.		كلس الاعدد مالاعام	م. اللي فوجللي	8
Sitt	raffigergian adge culture.	03/747105	Hear is Kalas ali )	is how lit ?	9
202	asleinand l'arigor le	03/696963 3	المهليكالولية لرالط	C لما ت ( الله ا. و	10
SAMORAL	ismailm Dedr. gov. 16	63/665650 -	الما دامية والمراطيع والرحالية	- Jel do	11
Athov.	ronaldg @ cdr.gov. 16	03/308174	محكس الهناء راكوعا بر	رينار عادي	12
10 At	a esemf @ cdr. gov, lb b. sabbagh @ mce.gov, Lb	03/600337,154		all eiler	13
Mr. Mayh			فنرارة البيبة	Elen pla	14
Jer.	John. Davey 2 dargroup.co		Dav Al-Handasah	John Davey	15
	Rive-ElDerbasedryiopu	01-7900-2	d' lois	ues cito	16
					17
					18
					19
					20

Institutional Stakeholders, CDR – 3 April 2012		
Names	Affiliation	
Mona Seridinne	Ministry of Finance, Dir. of Real Estate	
Ziad Zakhour	Ministry of Energy and Water	
Randa Nemr	Ministry of Energy and Water	
Jean Jebran	Ministry of Energy and Water	
Raffi Gergian	General Directorate of Antiquities	
Antoinette Sleiman	Litani River Authority	
Elie Mousalli	Council for Dev. & Reconstruction	
Ismail Makke	Council for Dev. & Reconstruction	
Roland Ghawi	Council for Dev. & Reconstruction	
Assem Fidawi	Council for Dev. & Reconstruction	
Bassam el Sabbagh	Ministry of Environment	
John Davey	Dar Al Handasah	
Riwa El Derbas	Dar Al Handasah	

Institutional Stakeholders, CDR – 3 April 2012			
Names	Affiliation		
Suhail Srour	Dar Al Handasah		
Fay Mushantaf	Dar Al Handasah		
Mohammed Chamseddine Information International			



Insitutional Stakeholders Scoping Session at CDR

Summary of issues raise	
Ziad Zakhour	Response
Advisor to the MEW on Water and Dams	
Based on the strategy of MEW, there is no preferred alternative.	Noted
A technical comparison cannot be done for the three sites due to the discrepancies in data and the different stages of study of each site. There is a final executive study for Jannah whereas the study is just preliminary for Damour. The study can only be compared environmentally and socially.	No Consultant's response required
We suggest amending the expression "alternatives" to one that better fits the National Water Strategy for the eventual implementation of all three dams.	The ESIA will attempt to 'prioritise' the three dam projects
Is it possible not to abide by the Lebanese legislation in terms of land expropriation and adopt other policies?	Generally no. Lebanese law generally applies but may be amended by any special funding agency requirements, although these are almost always more onerous. If MEW wish to adopt other measures they would need to take it up with the Government lawyers.
Antoinette Sleiman - Litani River Authority	Response
I have included a copy of the annual report of the Litani River Authority (2010), which contains 2 reports that summarize the opinion of the LRA concerning the GBWSP. Report 1 (p68 to 79) and report 2 (p.79 to 81). We hereby insist that the GBWSP affects the LRA socially since the quantities of water taken will not be used to produce HEP in Joun.	We thank the LRA for the information provided and will take it into consideration in our report.
Dragging water from Bisri and Jannah to Beirut will be very expensive. The LRA suggests from expertise the 3 <sup>rd</sup> option (1 <sup>st</sup> option: No Option, 2 <sup>nd</sup> option: Dam), to dig horizontal tunnels from the west mountains like the tunnel of Awali with length 17 km and provides 55 M m3/year. Ras Baalbeck tunnel 4 km and provides drinking water for villages of Ras Baalbeck. The quality of water from the tunnel is naturally filtered and won't need treatment against pollutants (heavy metals, pesticides, coliforms, and organic pollutants); unlike the water from the Qaraoun Lake.	Again thank you for the information, which we will follow up in preparing the ESIA.
Unattributed Comment	Response
GBWSP doesn't only come from Qaraoun lake	Noted
Is an ESIA being done for the 3 dams?	The GBWSAP is divided into two phases. Phase 1 is a comparative technical economic, environmental and social assessment of the three dams and the identification of the priority in which they should be constructed. Thereafter, a full ESIA together with a RAP will be undertaken for the priority site
It is advisable to contact the Antiquities Authority if need be	This is standard practice in any ESIA study

## Summary of issues raised during Session 1

## Session 2: Local authorities and residents in the vicinity of Bisri Dam and Nahr Awali

	رى بمياه الشرب" زمان: ١ <u>٠ / ٤ / ١</u> ٠	ة منطقة بيروت الكب الصريريين ال	مشروع "زیادة تغذیاً اوله قه المکان هزیکه	1 ~1 1 52 1	
		جدول الحضور	internet in Casal and the		
الإمضاء	البريد الإلكتروني	الهاتف	المؤسسة	الإسم	
	riwa. elderbes adagan	03-613802	دار البزية	ut_2 (59)	21
			ON Jul 1/15	aup, ou I coll	22
- Ale	analysis & information-	01_98300819		ال یا مقال	23
C	international. Com	01-981431	15 V1, is 11-13	in eich	24
AL	assimf @ cdr. go i le		/ / / / / / /	22 file	25
thous	rmaldy Ccdr. gov. 15	01-981431	Jelle Vitlante	ohili til	26
- and -		03/94/1244	Flatublitis .	alusp 'sil	27
- up	Pill Provision	3/856859	Way Prail	2/37/03/2010	28
A A	hjeidlawfirm Szdelalin	5/305057	المت المواند الم	" se fit and	29
- APP	Jourd Jose Strul	03/3/11/58	12 Ster Estering	خواد عب الصد	30
101		03/208524	1 the solowing	plus iler's	31
D.H.		71/2291/8	Uparticies	25 de Carés	32
	joeid dic. edu. Il.	03/299.669		ne are il bis	33
1 Az	Joerd arc. edu. D.	70/ 388 081 10	عفو مجلس بلاغ نزرية	جوی یونی عال	34
1000 I II I		3/463177 joe	lacion the she	ale lito are	35
the really		07-90627,	et y'say & aspe	is the second	36
This	Mauda dala	07988498	es ils	us die Cro	37
Kpay T	standa daher 2) awali - pmy. com bassam, hasrallal 2		PHU AWALI PROSECT	י ומציאים	38
	aw ali - pmu - com	01-387165	phu ii li	all'rei p Luip	39
P		03/330566			40

Location/Date: Mazraat El Dahr Municipality/ April 10, 2012

		جدول الحضور			-
الإمضاء	البريد الإلكتروني	الهاتف	المؤسسة	الإسم	
. See		7.1845283	villas is a up	أرى ىيد	2
M	e mouscallia drac	102/774461	1. 1. 1. 10	ایل حوصالی	2
hyperiental	fay mushatato degrow	1.1	any is	ceine colé	
John Daney	Iden Dawy & dergrund. Com		Dar Al-Handasah	John Davey	2
					2
					2
					2
		10.11			1
					1
			1		
	1/1				
	h				
					1
					1

Mazraat El Dahr Muni	icipality - 10 April 2012
Names	Affiliation
Riwa Al Derbas	Dar Al-Handasah
Elie Abou Rjeili	Dar Al-Handasah
Alicia Jammal	Information International
Issam Fidawi	Council for Dev. & Reconstruction
Roland Ghawi	Council for Dev. & Reconstruction
Maroun Houbaika	Midan Village
Maroun El Khoury	Midan Village
Hasib Jamil Eid	Mazraat El-Daher Municipality
Fouad Abdel Samad	Aamatour Municipality
Thoukan Abdel Samad	Aamatour Municipality
Monsif Al-Akkoum	Baba Municipality
Antoine Hasib Eid	Mazraat El-Daher Municipality
Johnny Yousef Eid	Mazraat El-Daher Municipality
Jack Elias Eid	Mazraat El-Daher Municipality
Nawal Elias Eid	Mazraat El-Daher Municipality
Hikmat Kaysar Eid	Mazraat El-Daher Municipality



Scoping Session at Mazraat El Dahr Municipalit

## Summary of issues raised during Session 2

Hassib Jamil Eid	<b>P</b>
Head of Mazraat El Dahr Municipality	Response
The priority and main concern of Municipality of Mazraat El Dahr is not to inundate the church of Mar Moussa and other historical ruins. In case it is impossible to preserve this church, we ask the Lebanese government to fund the protection or relocation of the church in coordination with the Municipality	Noted. The ESIA will address this issue
Johnny Youssef Eid	
Mazraat El Dahr Municipality	Response
What will happen to the present Awali-Joun HEP?	This will depend on the proposed compensatory flows discharged from the dam
Will there be a new HEP on the new dam?	A new HEP will be proposed
What are the GHG resulting from the reservoir?	GHG from reservoirs has been the subject of studies in several parts of the world. Much depends on efficient project management, and this will be fully discussed in the ESIA
Fouad Abd El Samad	Desman
Ammatour Municipality	Response
Has there been an ESIA done in the previous studies and has an inspection been made to check the roman columns? The historical value is of great importance to the local people	An ESIA was undertaken previously. The Consultant is aware of the Roman columns and other historic and cultural remains, and will discuss them in the ESIA.
Maroun Hobeika	
Midane Village	Response
The Bisri Project is vital project for the region and we ask to speed up implementation because it will provide new job opportunities and improve tourism. This also requires the construction of the Midane/Bisri road which is ready for implementation and is of length 60 km and width 10 m.	Noted. New road construction is outside the scope of the present ESIA.
Please note the disposal of wastewater from Jezzine-Meshrif into the location of the dam will affect the quality of the reservoir	Noted. Sewerage for the villages discharging above the dam site will be a clear recommendation of the ESIA.
Unattributed Comment	Response
The overall attitude was positive towards the Project and they were expecting since long time	No Consultant's response required.
	No Consultant's response required. Road construction other than to access the dam is outside the present scope of the ESIA.
Project and they were expecting since long time What will be 2 planned roads upstream of the projected dam and that connect the villages of Jezzine caza (southern bank of river) to Iklim	Road construction other than to access the dam is outside the present scope of the

continue to be given to people?	to construct all three dams, planning policy
	should perhaps be reconsidered.

## Session 3: Local authorities and residents in the vicinity of **Damour Dam and Nahr Damour**

### Location/Date: Dmit Municipality/April 12, 2012

	برى بمياه الشرب" لزمان:		مشروع "زيادة تغذي العامة- المكان:	استشار ات	
		جدول الحضور			
الإمضاء	البريد الإلكتروني	الهاتف	المؤسسة	الإسم	
SD .	bassan, nassallah @	03/320479	وزرج الطانة والساء	alles phin	1
	asleinan altatinail com	03/696963	وتوالي في المحلوط	م. انطوات الميان	2
	Endi Tarabey@bbacs	53 672429	BBAS,	نندب طريبت	3
· Star	amin ch 240@ hormal		بدبه كرم	اعن شرمہ غنا)	4
n	SAK ISSI @ botmact Co	03.333885	in hord in	عد ای از	5
- Free		R.V O.E	بلدية كمز في ا	en la git	6
Turnel		a/cours	iner and	aniboll	7
		711528088	in signing	2'2 42	8 9
	doy nouse hot mal	70 900650	بلاب المترف	م- فالرعوب	9 10
Alte	imaco ece homoi		بلوبية المشرف	q. en or	10
no		051720414	بلدة ديربابا	مسان فواد طريسه	11
					13
					14
					15
					16
					17
					18
					19
					20

# .....

مشروع "زيادة تغذية منطقة بيروت الكبرى بمياه الشرب" إستشارات العامة المكان:.....

الإمضاء	البريد الإلكتروني	الهاتف	المؤسسة	الإسم	
NIR	noderal Dan 2011 C	03/803806		Nader Azzam	2
(B)	Non-the-	103/4/54/4	cus relies	ie vi lier	2
	Amin Tarabay @ HoT mail	1.6003.725923		اورن طريبه	2
Schar		TI 185628	d Mans 13	5 partio The	2
time 1	assage charmon	\$1445775	' polo	die port.	2
		03/191632	عفو علي بلدية كنرمانود	a) as an i Belle	2
	-	03/821856 W	عفوما يحلس افياله د	جيد حلي جريب	2
					2
					2
					3
					3
					3
			1 1		3
					3
					3
					3
					3
					3
					3
					40

## a delkhaddaje homa: 1. com

# 

		جدول الحضور			
الإمضاء	البريد الإلكتروني	الهاتف	المؤسسة	الإسم	
i s		.x/2X- NTY	کر مُا شرح	12/ culiconia	21
The	CHOT MAIL. COM	. x lens TNS	كترنيا ثعرو	is a sie	22
elit	MARWANMRADG	VY/YCANNY	كم فاقدر	religic then	23
Samile AT	ADELKHADDODDH.	NI/EALOLS		('STrow	24
12	>	·K/wien	ىلايە تەرىپى	مجارل لا لح	25
SHOKER	ismailm & cdr. gov. 1b	.8/77070.	No It YI & It al	الم الم الم	,26
P-1-	(nemera) cyberiandlb	03/240 553 21	وزارة العانة ماكم	~ ~ ~ ~ · · · ·	27
1 at	Randa dahir awali -		وجدة المرة مشجع الردى	coloral!	28
Affraint	ronoldge cdr.g.s. 14	01/980371	محالى الإنمار والأمار	بينار كأويه ,	29
The marse		·0/ve. 120	دير باب	المراطرييه هيتار	30
A A A A A A A A A A A A A A A A A A A	-	Vilicaqe	zejez	السور المج فلركزهم	31
at		x./ 971722	كغرجج	سعيدغنام محاركوج	32
	1	Y/YOLAA	in in	ناجى در بوزيوان	33
194	2 elkad; @ Hotma	ly man-	5.00	ipiel up;	34
	Samer Khawand Stoke	93/205648	MOA	jujes su	35
p. 1.	GRazi A Boukhyou per	it/outhan	repl Vinerse S	eles very	
- the ford		- YCKNONO	المزن المندى المندر معدم	م عام الوطرعم	37
tota .		My MIN VIN	عارمدن وفين	Splue	38
and the second		03/492326	عام بلو بملاقي	ب ل بو تو	39
1 C	ecovillage Lebanon Bigmail.	03 381733	الأكفرغيرافي	كوس الخطب	40
24F	asanf Ocdrovia	601 481421	(A) biel 10	r.1:0 01	11

# 

	1	جدول الحضور			
الإمضاء	البريد الإلكتروني	الهاتف	المؤسسة	الإسم	
AL	interspine information-	03-451728	Heghe Usled -	ألسا حمال	21
- Contraction -	intelliptional. Com	03/4/3414	ĉ. es	il vicine	22
-		71,185628	ور ور ال	معد ف مقالد درج	23
	Riwa Eltitaco dugo	a/2423	L'eline -	it where a	24
Jes	dem- Devey & douparp.com	01/790002	Dar Al-Henderah	John Davey	2
La fluggenter	forymustantate dagroy.		Das AL Houdaget	- Cine cale	20
· ·	Subal Siend torgray.co	-3'885353.	Der Al- Handrenti	ut to	2
					28
					29
					30
					3:
					32
				1	33
	· · ·				34
					35
					36
					37
					38
					35
					40

Dmit Municipality - 12 April	2012
Alicia Jammal	Information International
Afif Abou Kheir	Dmit Municipality
Said Shahine Abou Dargham	Dmit Municipality
Riwa Al-Derbas	Dar Al-Handasah
John Davey	Dar Al-Handasah
Fay Mushantaf	Dar Al-Handasah
Suheil Srour	Dar Al-Handasah
Afif Zein El-Dine	Kfar Fakoud Municipality
Faouzy Naser	Kfar Fakoud Municipality
Marwan Mrad	Kfar Fakoud Municipality
Samih Azzam	(not given)
Adel Khadah	Kfar Matta Municipality
Ismail Makki	Council for Dev. & Reconstruction
Randa Nimr	Ministry of Energy and Water
Randa Daher	PMU Awali Project
Roland Ghawi	Council for Dev. & Reconstruction
Akram Torbey	Deir Baba Municipality
Anis Bou Dargham	Kfarhim Village
Said Ghannam	Kfarhim Village
Naji Wadia Zeidan	Dmit Municipality
Zouheir Al-Kadi	Dmit Municipality
Samer Al-Khawand	МоА
Ghazi Abou Khouzam	Progressive Socialist Party
Salim Ghanem Abou Dargham	Progressive Socialist Party
Basir Al Saadi	Dmit Municipality
Nabil Abou Chakra	Dmit Municipality
Karim Al-Khatib	Eco Village
Assem Fiddawi	Council for Dev. & Reconstruction
Nader Azzam	(not given)
Afif Abou Kheir	Dmit Municipality
Amin Torbey	(not given)
Said Shahine About Dargham	Dmit Municipality
Asaad Ghannam	Lawyer
Majed Said Zahreddine	Kfar Fakoud Municipality

Dmit Municipality - 12 April 2012	
Hamid Hilmy Torbey	Deir Baba Municipality
Bassam Nasrallah	PMU Awali Project
Antoinette Sleiman	Litani River Authority
Fandy Torbey	Bank of Beirut and the Arab Countries
Amin Ghneim	Kfarhim Municipality
Samir Khouzam	Kfarhim Municipality
Kamal Kaed Bey	Dmit Municipality
Hani Khaddaj	Dmit Municipality
Khaled Aoun	Mushref Municipality
Michel Mhanna Mushref Municipality	
Hassan Fouad Torbey	Deir Baba Municipality

## Summary of issues raised during Session 3

Hassan Fouad Torbey - Deir Baba Municipality	Response
There is an antique water mill and a natural cave in the reservoir area which were not mentioned in the presentation.	Thank you for informing us. The ESIA Consultant will investigate.
There is a productive land we depend on.	Loss of productive land will be minimized as much as is possible.
Ghazi Abou Khouzam - Progressive Socialist Party	Response
We understand the project is going to serve the water need of Greater Beirut, whereas the villages around the project will benefit from the drinking water and water for irrigation to develop the agricultural sector	Allowances for local water supplies will be provided.
Assaad Ghneim - Lawyer	Response
Will they implement the Expropriation law and pay the mandatory compensation or leave it to the World Bank based on the Municipalities' solutions?	Compensation for land and asset take will be in accordance with the laws of Lebanon, primarily the Expropriation Law of 1991 and its later amendments, and, if financed externally, with any particular requirements of the Funding Agency
pay the mandatory compensation or leave it to the World Bank based on the Municipalities'	be in accordance with the laws of Lebanon, primarily the Expropriation Law of 1991 and its later amendments, and, if financed externally, with any particular
pay the mandatory compensation or leave it to the World Bank based on the Municipalities' solutions?	be in accordance with the laws of Lebanon, primarily the Expropriation Law of 1991 and its later amendments, and, if financed externally, with any particular requirements of the Funding Agency
pay the mandatory compensation or leave it to the World Bank based on the Municipalities' solutions? Nabil Abou Chakra - Dmit Municipality Are we benefiting from the water and energy supply from this project or is this dam solely	be in accordance with the laws of Lebanon, primarily the Expropriation Law of 1991 and its later amendments, and, if financed externally, with any particular requirements of the Funding Agency Response Allowances for local services will be
pay the mandatory compensation or leave it to the World Bank based on the Municipalities' solutions? Nabil Abou Chakra - Dmit Municipality Are we benefiting from the water and energy supply from this project or is this dam solely going to serve Beirut?	be in accordance with the laws of Lebanon, primarily the Expropriation Law of 1991 and its later amendments, and, if financed externally, with any particular requirements of the Funding Agency Response Allowances for local services will be provided.

### with corresponding responses



Public Scoping Session for Residents of Damour Site Held in Dmit Municipality

## Session 4: Local authorities and residents in the vicinity of Jannah Dam and Nahr Ibrahim

## Location/Date: Qartaba Municipality/April 21, 2012

		جدول الحضور			
الإمضاء	البريد الإلكتروني	الهاتف	المؤسسة	الإسم	
	Rivan. Elderber Qdugi	101-790003	Dur Al Handosen	روى الاريك	
a start		3 355147	J. J. w. U ( action)	عدد فرت	
A	-	031618121	int - je	Viss Care MT	-
Pho Sally	Sakraboo agmail	03/713615	vipic/ Lb 7	The still	
And	th/2 2 jescomputors	05/836838	in Jar / b 7	in circle is ap	
	= Fox 0414\$2072	03/638744 9	عوار تحركم طبق العد	let - The serie	
the	F3	091405028	- que upp	وليرساكم	Τ
6	_	12/005005	1029 aboli now	Call Stale	
	-a )	18155	Le Harshan	تاريخ م	-
47	7	A3/366261	allesinia	inter an obl	
a	atramtion and yohor	COLO 3/260201	(and	FEEL	1
ALLADO	- ismailin 2 dr. avilb		Ve Vallado	alastet	
AK	a ssem f @ cdr. jor, l		and halleles	cralia pla	
	asleinan 2 litani gore, l	03/0. 0	12 Lally il a ibilia la	CL C C inhabit	
اير ما كمرتين رجا	ارتس ا	03 383653	1 hour Cull ai (p)	الأباجوري الدكاش	
Photo	ronald P cdr. 403. 14	03/308174	Acolo Aivir 10	and stee	,
40	shul seen a duringers.	1	in ll is	~ ( 2	
Jes.	John Davey adergung is		Der Al-Handavah	John Davey	
Tril			الدولية للمعلمان -	aint- it is	
Tu et	(	61-790003	دار ا (بذر شراح	in la guar	

## مشروع "زيادة تغذية منطقة بيروت الكبرى بمياه الشرب"

# 

		جدول الحضور			
الإمضاء	البريد الإلكتروني	الهاتف	المؤسسة	الإسم	
MA		. Y VINCIN	'cates	June 2	21
1000	1 -	03/872851	interplanting	نو ت ظاینی کادن	22
		01/39393	italing	- il dore on	23
- the		03/644/69	year / line	tist can up	24
PT	-	03240553	46 as 16 1 5 Tie	1 jon v	25
			والمسلح ترطيا و	5, 75	26
Hall	_	. × 71601C	No sol a sol al	لليوكرم كرم	27
paylistianty	faymushashaf@	F15,127	Zind b	L'én'r Ésti	28
$\overline{D}$	dergroup-com		· · ·		29
					30
					31
					32
	13 1		1		33
					34
					35
	CAN -				36
					37
					38
					39
					40

Qartaba Municipality - 21 April 20	12
Mohammad Chamseddine	Information International
Abdo Francis	Electricite du Liban
Kamal Youssef el Khoury	Kartaba Municipality
Riwa Al-Derbas	Dar Al-Handasah
John Davey	Dar Al-Handasah
Fay Mushantaf	Dar Al-Handasah
Suheil Srour	Dar Al-Handasah
Abdo Elias Saker	Kartaba Municipality
Joseph Tanious El Sokhn	Kartaba Municipality
Abdo Daniel Challita	Kartaba - Mkattaf Company
Walid Salem	Butcher
Melkan El Beainy	Yanouh & Hdaine Municipality
Chehade Karam	Electricite du Liban
Monsenieur Youssef el Sokhn	Maronite Parish of Jbeil
Akram Karam	Engineer
Ismail Makka	Council for Dev. & Reconstruction
Assem Fidawi	Council for Dev. & Reconstruction
Antoinette Sleiman	Litani River Authority
Joseph Dakkash	Lebanese Maronite Monastery
Roland Ghawi	Council for Dev. & Reconstruction
Elie Abou Rjeili	Dar Al Handasah
Nemr Beiruti	(not given)
Youssef Tanious Chahine	Kartaba- Truck Owner
George Antoine Najem	Kartaba- Engineer
Hanna Youssef Frem	Saraaita- Contractor
Randa Nemr	Ministry of Energy and Water
Karam Karam	Kartaba
Kalim Karam Karam	Karam Trade

## Summary of issues raised during Session 4

George Najem - Engineer	Response
The environmental impact on Qartaba is the humidity that will arise from the dam, knowing that its climate now is dry	The reservoir will have a relatively small surface area for the volume of water stored. Direct evaporation will therefore be limited and while there will be an increase in humidity in the immediate vicinity of the shoreline; this is not expected to significantly extend to the surrounding villages on the higher slopes where regional air movements will generally reduce any local impact.
Qartaba stands on top of underground reservoir of water. Is there any problem with its slope being linked permanently to water?	Slope stability will be considered within the ESIA.
Joseph Dakkash - Head of Mar Sarkis and Bacchus Monastery	Response
The project needs the scientific study of the geology	MEW has already undertaken extensive geological investigations for Janneh and no doubt more will be undertaken as construction proceeds.
The negative impacts affecting the villages surrounding the dam site and the damage to agriculture, plants, fisheries and the ecosystem	These will also be addressed by the ESIA.
Rights of land owners to irrigate the lands in the upstream and downstream of dam	The rights of Riparian owners under Lebanese law will be protected.
Conserving the categorization of Nahr Ibrahim as a World Heritage site, preserving the heritage and archaeological remains, and preserving the churched and monasteries.	Nahr Ibrahim is not formally classified as a World Heritage site. It is also not a Protected Area under Lebanese law, although it has long been recommended it should be. Its heritage is nonetheless significant and the ESIA will take account of this. Within the area of the proposed reservoir there are no churches or monasteries.
Means of compensation for land take	Compensation for land and asset take will be in accordance with the laws of Lebanon, primarily the Expropriation Law of 1991 and its later amendments, and, if financed externally, with any particular requirements of the Funding Agency.
Invest the tourism, agriculture and residential development. Guarantee establishing tourist projects	While it is likely investment will be attracted to the reservoir this is likely to be largely in the hands of the private sector. The steep slopes and cliffs within which the reservoir will be located may constrain shoreline development.
Abdo Daniel Challita	Response
The dam is for the benefit of our region in its tourism, agriculture, and development. Good luck in building the dam as soon as possible.	No Consultant's response required.
Abdo Samir Francis - Electricite Du Liban	Response

## with corresponding responses

I support building the dam because it benefits Qartaba and its surroundings but keeping in mind the negative impacts on the environment.	Noted
Melkan El Beainy - Head of Municipality of Yanouh and Hdaine	Response
Treat the wastewater from the villages surrounding the reservoir by suggesting upgrading the system.	A major recommendation of the ESIA is likely to be that sewerage schemes for the villages currently discharging into the valley upstream of the dam be prioritized.
Improve the roads from Nahr Ibrahim to dam site to help tourism in the villages around the dam	Some improvements can be expected in order to improve the flow of construction traffic. The ESIA will address this and any need for subsequent improvements

Joseph El Sokhn - Instructor	Response
The course of Nahr Ibrahim is a path of historical value starting from the fortress of Jbeil to the Afqa cave, where religious rituals used to take place. It is certain that there are cultural monuments there, thus we ask to disclose of any archeological remains in order to take the proper decisions before losing them for good	A full archaeological, historical and cultural heritage survey will be undertaken on the priority site in accordance with the requirements of the General Directorate of Antiquities
Please categorize the Concerns in 2 phases: (before construction and after construction) and answer all the questions to have a positive outcome of this project	The ESIA will, as is usual, address the pre- construction, construction and post-construction impacts and their management separately
Unattributed Comment	Response
People are concerned with land slide in Saraaita	The potential for slope instability will be addressed by the ESIA.
What is the water level in the reservoir?	The currently proposed operating water level in the Jannah Reservoir is 834 m above national datum level
Is the dam site location final?	MEW have already completed substantial site investigations and subject to detailed design, is considered final.
Geology is not favorable for storing water in the reservoir	The water-tightness of the reservoir is an important consideration that will be addressed in the ESIA and subsequently
Will we get drinking water from the dam? Will the villagers benefit from the dam?	The design reports make an allowance for water supply to adjacent villages.
We want pumps to get water to Qartaba and Lassa	Noted.
Apple orchards will be inundated, compensation will not be enough.	Compensation for land and asset take will be in accordance with the laws of Lebanon, primarily the Expropriation Law of 1991 and its later amendments, and, if financed externally, with any particular requirements of the Funding Agency
There are archeological remains in: Wadi Betrayish, Wadi Adonis, Roman inscriptions on the rocks	A full archaeological, historical and cultural heritage survey will be undertaken on the priority site in accordance with the requirements of the General Directorate of Antiquities



Public Scoping Session for residents of the Jannah Area held at Qartaba Municipality

## **Session 5: Water consumers of Beirut southern suburbs**

Location/Date: Hadath Municipality/April 24, 2012

		جدول الحضور			
الإمضاء	البريد الإلكتروني	الهاتف	المؤسسة	الإسم	
	Rina, Elderbus edargroup co	01-71000 3	دار الهندمة	روى الدريل	1
		01-790003	de 10minos	100 100 (2100	2
At	nassim. ab. fadel a	03-887716	à that is	نسیم ای ناش	3
Pall	penessare dangomp. com	03-595517	and b	the cutio	4
	,	01-790003	ciciliano	12Ma Lynn	5
n	- randa, daher a awali -pmu.com	01-389997	لدارة متشروع الرولى	elie 8NI	6
PP	emoussallip dr.go.	03-774461	lellester als	1 ab al July	7
<del>D</del>	, , ,	03-595222	بلدية الدرب	Icely 201	8
tup	- mohsenOdmin ca	03-653395	1.6 wel 22	up b= our	9
244	1. chatilae ophword	03-558944	Set out the als	NOL GRA	1
	media. con		Juliost	of the with	1
292		1400	JUJ 5 3 10 1 2 - 1 V	Epho pit	1
~ ~	<b>1</b> 5 - 1	16	باقت الرضي عقتل أن		1
1 11 -	3 chamseddine storra my		الدرابة لأعلومات	معد في الدن	1
R	asleinana litani goo &		المهاجة الوطنيك إلى اللطاة	and apple	1
	ronaldg @cdr.gov 15		محلب الأراد الراب	بروني فاري	1
Sthe	smo. chiyah @ live. com	03/955002	لاج التعام	مارى- نول ترفان معلون	1
- CA		05/430603	L'él aut	Culo sus	1
Afr &	inghard a yahoo, on	10	الحدث في	gre del dife	1
AL	couff cot foril		141261 d	eler eler	2
14	the cong the		1 martine	(	

## مشروع "زيادة تغذية منطقة بيروت الكبرى بمياه الشرب" إستشارات العامة- المكان: <u>جاد في الكبر ستي ....ا</u>لزمان: ..............................

مشروع "زيادة تغذية منطقة بيروت الكبرى بمياه الشرب" إستشارات العامة - المكان:......

		جدول الحضور			
الإمضاء	البريد الإلكتروني	الهاتف	المؤسسة	الإسم	
gi.	7	03/256510	ALL 1220	Asino	21
and a start	Acres 1	03/246553	Cher Made	in & Certo	22
( die	Selim sokr & Holmila	03/F2F92F	alij (2) : 15	ند لی حرقر	23
the	eliekhaten @ Yahor com	03317721	20:18/201	Flocesowi	24
Sed	Jehn Davey & Langnup, com	01-790002	Dar Al-Handasah	John Davey	25
					26
					27
					28
					29
		1.5			30
					31
					32
					33

Hadath Municipality - 24 April 2012			
Mohammad Chamseddine	Information International		
Nassim Abi Fadel	Dar Al Handasah		
Phillipe Nassar	Dar Al Handasah		
Riwa Al-Derbas	Dar Al-Handasah		
John Davey	Dar Al-Handasah		
Elie Abou Rjeili	Dar Al Handasah		
Suheil Srour	Dar Al-Handasah		
Randa Daher	Awali Project		
Elie Moussali	Council for Dev. & Reconstruction		
Roland Ghawi	Council for Dev. & Reconstruction		
Assem Fidawi	Council for Dev. & Reconstruction		
Edward Aoun	Municipality of Hadath		
Mohsen Sabra	Slomia Co.		
Fathi Chatila	Arab World Water Magazine		
Khalil Sasi	Furn El Chebbak Municipality		
Marie-Noelle Cherfan Maalouk	Chiah Municipality		
Elie Farhat	Kfarshima Municipality		
Antoinette Sleiman	Litani River Authority		
Elie Harb	Hadath Municipality		
Mounir el Rishani	Choueifat Municipality		
Farouk Arbid	Choueifat Municipality		
Salim Sakr	Hazmieh Municipality		
Elias Habib Hatem	Hazmieh Municipality		

## Summary of issues raised during Session 5

Fathi Chatila - Arab World Water	Response
There will not be enough water in Qaraoun Lake to supply Greater Beirut	This is not disputed
There is a need to consult people from the South and Saida before taking water	The Ministry and CDR are committed to public consultation of internationally-funded projects
I am concerned about the poor water quality coming from Qaraoun	While Qaraoun water will not be used to supply Greater Beirut, recent and ongoing studies have shown it can be satisfactorily treated by conventional techniques
I believe Nahr Damour can store 90 Mm <sup>3</sup> in and not just 32 Mm <sup>3</sup> as suggested by Libanconsult	The Consultant will be checking the capacity for reservoir storage and supply during the study
90% of the water in Joun comes from Qaraoun	The proportion of Qaraoun water in Joun is subject to seasonal variation, which is unlikely to exceed 30% and may at times be significantly less
A dam in Damour will be more cost- effective than conveying water from Qaraoun	If taking Beirut water from Qaraoun Lake were possible, the two schemes would not be comparable
We are depriving the people of the south from getting their water, whereas if we get the water from Damour dam this will not be a problem.	The people of South Lebanon will not be asked to forfeit their rights to water for Beirut residents
Mohsen Sabra - Litani Water Authority	Response
Qaraoun is highly polluted and although treatment is very costly, though it's not impossible	Recent studies have shown Qaraoun water may be treated by conventional means.
What's the time frame for the preparation of the ESIA and when are you going to start implementation?	The current ESIA project will be completed by the end of September 2012. Implementation will commence with detailed design as soon as funding is made available
Damour dam is closer to Beirut and water quality is much better and more cost effective than the other options.	If so, the present study will confirm it
Municipality of Hazmieh	Response
Why don't we study constructing a dam at Beirut River?	The Beirut River is outside the present scope of study. The Consultant assumes Nahr Beirut has previously been studied and disregarded on technical and economic considerations

### with corresponding responses

## **Session 6: Water Consumers of Central Beirut**

### Location/Date: Beirut Municipality/May 5, 2012

-			جدول الحضور	العامة- المكان:	جدول الحضور				
	الإمضاء	البريد الإلكتروني	الهاتف	المؤسسة	الإسم				
[	Musicanta	faymushantaf @ Jorga	P 03/130146	anin/ 1's	فاي مشتق	1			
	De D		02 644374	i cell	Cré NLE	2			
	with		018196501	repT) res (RY/25)	وللادغات	3			
	ne.	5	03492806	2.10	- Nite	4			
	to P.				ولير عشيع ك	5			
				Ozor	محدد کارور	6			
	· K L		03/240533	وزرة الطاقم	1285	7			
			03-014000	Solid me	5TP: 12	8			
ļ	DN /1/	penasiano dargroup. co	mo3-595517	a mill's	he i unto	9			
	. 51	Salidich @ 9 mail cay	03-645980	c' lupar y min	- المريدية	10			
	tido	Dahe M& holmand, cou	03-6-02794	مزيرة الزراجة	داجر الغداد	11			
	VI A	Rabta 1996 Shotmaile	03202106	الطق أنداد بي	C été cie	12			
1.	Fritz	elhan batedasha	· VAACTY	ندوة المجل الولينى	1427 Thing	13			
U	Suboperationhight	verore hor man	03801867	OperationBigBle	Souhaila Edriss	14			
	27°	Zaatitis apotrual to	03 695011	Université Li Baugine	Samin zachti	15			
ļ	grap D	JaaFartassan 48	03686233	de el el a real	jeso p	16			
ļ		Mo Hormail. com	03748744 5	مرعام اچى درارة الم	y in gal	17			
ļ	1/24 3	n a sel 2 cate car	03228258	ACTES /	- يت اليال	18			
ļ	proos.		19-9- Kuige	طبيد الما في إل	cond biz	19			
	1		61/983=-8-9	الوراية للطوفات	Sul on 2	20			

### مشروع "زيادة تغذية منطقة بيروت الكبرى بمياه الشرب"

		جدول الحضور			_
الإمضاء	البريد الإلكتروني	الهاتف	المؤسسية	الإسم	
112	a. habibeliture	01-800400	FUTURE PIPE	aup übbil	1
antis	z-salibie future pipe	nm a	FUTURE PIPE	outell sty	
a juer	bouti Duchos com	03-656203	DEP	عبور نے	-
الأن الم		01.352398	Ashmoud Chehab	يلدان بين تمار	
a les uj	Jeinab Chehaba	70-745306	Riad Chehubtra com	i ter civi	
18-10	not mail com	_	oren ate	6 line wither	
					Τ
	1.2				
	142				
			1.		T
					Ť,

# مشروع "زيادة تغذية منطقة بيروت الكبرى بمياه الشرب" إستشارات العامة- المكان:.....

# مشروع "زيادة تغذية منطقة بيروت الكبرى بمياه الشرب" إستشارات العامة- المكان:......

الحضور	جدول ا
للسبور	جدوں ،

<ul> <li>In the second sec</li></ul>	الإمضاء	البريد الإلكتروني	الهاتف	المؤسسة	الإسم	
<ul> <li>UNIE QUIPE Holderel, MI AT ONWERS &amp; I Junio 23 Junio 222</li> <li>UNIE QUIPE Holderel, MI AT ONWERS &amp; I Junio 23 Junio 200 223</li> <li>UNIE QUIPE Holderel, MI AT ONK SK. 1991 JUNIO 200 Junio 210 212</li> <li>UNIE CARL, MI AN SKI 1911 JINIO 200 Junio 210 212</li> <li>UNIE CARL, MI AN SKI 1911 JUNIO 200 JUNIO 210 JUNIO 210 210</li> <li>FAXOLA62 646 20/8504966 2015 and 500 200 271</li> <li>Junio 200 2734215 Wiss training of 100 200 200 272</li> <li>OJ368910 2734215 Wiss training of 100 200 200 200 200 200 200 200 200 200</li></ul>	ر <b>و النسا</b> ر ح	البريد الإستروني			ا و سم	
Initial Confection of the confectio	- HB		1	cilleino(m)2)	1 22 190 190 190	21
23 14 17070, 17/2/11 de abstration 23 14 17070, 17/2/11 de abstrate 23 14 17070, 10 10 10 10 10 10 10 10 10 10 10 10 10	44 5	UNIEQUIO GUALME	1 Y MARAN	دونتوس الوكية	the in such	22
Mar Chiper Com, Cool 200 (200 100 (200 100 (200 100 (200 100 (200 100 (200 100 (200 100 (200 100 (200 100 (200 100 (200 100 (200 100 (200 100 (200 100 (200 100 (200 100 (200 100 (200 100 (200 100 (200 100 (200 100 (200 100 (200 100 (200 100 (200 100 (200 100 (200 100 (200 100 (200 100 (200 100 (200 100 (200 100 (200 100 (200 100 (200 100 (200 100 (200 100 (200 100 (200 100 (200 100 (200 100 (200 100 (200 100 (200 100 (200 100 (200 100 (200 100 (200 100 (200 100 (200 100 (200 100 (200 100 (200 100 (200 100 (200 100 (200 100 (200 100 (200 100 (200 100 (200 100 (200 100 (200 100 (200 100 (200 100 (200 100 (200 100 (200 100 (200 100 (200 100 (200 100 (200 100 (200 100 (200 100 (200 100 (200 100 (200 100 (200 100 (200 100 (200 100 (200 100 (200 100 (200 100 (200 100 (200 100 (200 100 (200 100 (200 100 (200 100 (200 100 (200 100 (200 100 (200 100 (200 100 (200 100 (200 100 (200 100 (200 100 (200 100 (200 100 (200 100 (200 100 (200 100 (200 100 (200 100 (200 100 (200 100 (200 100 (200 100 (200 100 (200 100 (200 100 (200 100 (200 100 (200 100 (200 100 (200 100 (200 100 (200 100 (200 100 (200 100 (200 100 (200 100 (200 100 (200 100 (200 100 (200 100 (200 100 (200 100 (200 100 (200 100 (200 100 (200 100 (200 100 (200 100 (200 100 (200 100 (200 100 (200 100 (200 100 (200 100 (200 100 (200 100 (200 100 (200 100 (200 100 (200 100 (200 100 (200 100 (200 100 (200 100 (200 100 (200 100 (200 100 (200 100 (200 100 (200 100 (200 100 (200 100 (200 100 (200 100 (200 100 (200 100 (200 100 (200 100 (200 100 (200 100 (200 100 (200 100 (200 100 (200 100 (200 100 (200 100 (200 100 (200 100 (200 100 (200 100 (200 100 (200 100 (200 100 (200 100 (200 100 (200 100 (200 100 (200 100 (200 100 (200 100 (200 100 (200 100 (200 100 (200 100 (200 100 (200 100 (200 100 (200 100 (200 100 (200 100 (200 100 (200 100 (200 100 (200 100 (200 100 (200 100 (200 100 (200 100 (200 100 (200 100 (200 100 (200 100 (200 100 (200 100 (200 100 (200 100 (200 100 (200 100 (200 100 (200 100 (200 (2	Ab		~ .*/ 77070	121/2/ Vala	about	23
<ul> <li>Carling a Carly M. (12) (2010) (2010) (2010) (2010) (2010) (2010) (2010) (2010) (2010) (2010) (2010) (2010) (2010) (2010) (2010) (2010) (2010) (2010) (2010) (2010) (2010) (2010) (2010) (2010) (2010) (2010) (2010) (2010) (2010) (2010) (2010) (2010) (2010) (2010) (2010) (2010) (2010) (2010) (2010) (2010) (2010) (2010) (2010) (2010) (2010) (2010) (2010) (2010) (2010) (2010) (2010) (2010) (2010) (2010) (2010) (2010) (2010) (2010) (2010) (2010) (2010) (2010) (2010) (2010) (2010) (2010) (2010) (2010) (2010) (2010) (2010) (2010) (2010) (2010) (2010) (2010) (2010) (2010) (2010) (2010) (2010) (2010) (2010) (2010) (2010) (2010) (2010) (2010) (2010) (2010) (2010) (2010) (2010) (2010) (2010) (2010) (2010) (2010) (2010) (2010) (2010) (2010) (2010) (2010) (2010) (2010) (2010) (2010) (2010) (2010) (2010) (2010) (2010) (2010) (2010) (2010) (2010) (2010) (2010) (2010) (2010) (2010) (2010) (2010) (2010) (2010) (2010) (2010) (2010) (2010) (2010) (2010) (2010) (2010) (2010) (2010) (2010) (2010) (2010) (2010) (2010) (2010) (2010) (2010) (2010) (2010) (2010) (2010) (2010) (2010) (2010) (2010) (2010) (2010) (2010) (2010) (2010) (2010) (2010) (2010) (2010) (2010) (2010) (2010) (2010) (2010) (2010) (2010) (2010) (2010) (2010) (2010) (2010) (2010) (2010) (2010) (2010) (2010) (2010) (2010) (2010) (2010) (2010) (2010) (2010) (2010) (2010) (2010) (2010) (2010) (2010) (2010) (2010) (2010) (2010) (2010) (2010) (2010) (2010) (2010) (2010) (2010) (2010) (2010) (2010) (2010) (2010) (2010) (2010) (2010) (2010) (2010) (2010) (2010) (2010) (2010) (2010) (2010) (2010) (2010) (2010) (2010) (2010) (2010) (2010) (2010) (2010) (2010) (2010) (2010) (2010) (2010) (2010) (2010) (2010) (2010) (2010) (2010) (2010) (2010) (2010) (2010) (2010) (2010) (2010) (2010) (2010) (2010) (2010) (2010) (2010) (2010) (2010) (2010) (2010) (2010) (2010) (2010) (2010) (2010) (2010) (2010) (2010) (2010) (2010) (2010) (2010) (2010) (2010) (2010) (2010) (2010) (2010) (2010) (2010) (2010) (2010) (2010) (2010) (2010) (2010) (2010) (2010) (2010) (2010) (2010) (2010)</li></ul>	-	www.C.Apl. com	YOUXES.	الاتحاد الناي العظم	alla	24
Fax0//662.646       20/850/946       20/150       20/00000000000000000000000000000000000	N	apanle con will	2.1601241/	SVI JEN de	ala silo	25
0366910       2734215       105 4 10010055       105 4 10010055       106 100 100 28         30       31/284200       29       30       105 100 100 100 100 100 100 100 100 100	Tar		01-426703	15 21 26210, 101	512 1115	26
29 3/284200 pills 5/1 gill of 5 29 3/284200 pills 5/1 gill of 5 29 3/284200 pills 5/1 gill of 5 29 30 30 30 30 31 30 31 31 32 100000 1000 1000 1000 1000 1000 1000 1	×.	Fax010662-646	2018506916	2VI'S Erest	d'es ist	
30 31/37/275	The s	01366910	2734215 5	plas to vellar 151	Prof Dr Viep Cople	28
03/37/275 03/37/275 1 (10) (10) (10) (10) (10) (10) (10) (10	7		021284200	ENTRALS VI	gil ols &	29
L'antile o columbia 03 55 8949 Juli (14) frei de Uni 1 32 KDAOUK 10/07-MO3652547 Juli offolso Jog Will 31-33 Se allemani (mocho) of and Tiz Sellegtolso Jos 12 5 Jeh Davey adagent tot 01-790702 Dec Al-Honderal John Davey 35 Sim Electron of a population 2 Dec Al-Honderal John Davey 36			0-31937217	1 Jul Ines	(rel) 23	30
KDACUK 10/10/1-MO3652547 Jullogtols 2 2001 JUL 33 Sch Davey 2 dagen pton 01-79002 Dec Al Handward John Davey 35 Sim Electron pton 01-79002 Dec Al Handward John Davey 36	h	03/37/275	- 21 24	رسيماتكا والحيصاتة اللئا	الدر الصل	31
LACUK 10107-MOS652547 Jullegtol 5 2011 514 33 General model of 12 2016 21 100 21 512 12 Sel Jan Davey adagained 01-790702 Dec Al Handral John Davey 35 Sel Jan Electron of 1-790702 Dec Al Handrach (12) (52, 36		I chatile of cehricald madre	03-55 8944	Jell that ) fle ate	In I with	32
Sel John Davey adargen provider OI-790702 Der Al-Henderal John Daven 35	-		10th	rellecterof	7121212	33
River Elderballed graphing 1- 79002 Dr. Al Handesch (1) (1) (32. 36	155	alleaniimach 67	NI 9. V 717	Selleron 1	3/ (2)/22	34
Silver Eder Dilletallotallor and I- TIOROC Whi TTI Handsah UTI US	Sel.	Jeh Davey adarging toh	01-79002	Dor H-Handeral	John Davey	35
Pill and a start for an a start for the start of the star	and i	Silver, Elderbers@dagoon	01-790002	Der Al Handerein	( ) I (Sa	
TON DEMONATION (UNPORTO, COMULA - 77108) C Nat AP May 80kala of 12 mil	P.N.	renassaro daramp. com	01-750802	Day AP Haudakah	it il cuio	37
P.N. penassare dargroup. com 01 - 79080 2 Day AP Hau dassal 14 . 14 . 137		p	,,,,,,,			38
39						39
40						40

Mohammad ChamseddineInformation InternationalFay MushantafDar Al HandasahMohammad ChatilaUniversal EquipmenttRiwa Al-DerbasDar Al-HandasahJohn DaveyDar Al-HandasahElie Abou RjeiliDar Al-HandasahSuheil SrourDar Al-HandasahBasma TraboulsiNational Women's UnionIsmail makkeCouncil for Dev. & ReconstructionTania ZakhanDirectorate General of AntiquitesAssem FidawiCouncil for Dev. & ReconstructionAhmad MgharbelAssociation of the Charity CenterAref DiaLebanese UniversityMohammad Ali SinnoBeirut UnionMohammas elBeirut UnionIdriss SalehUnion of Lebanese & Arab AssociationsFathi ChatilaArab World Water magazineKhaled el DaoukGroup of Reform and ProgressImad AkkawiOrganization of Isa'af Sha'abiPhillipe NassarDar Al HandasahAntoine HabibFuture PipeZiada El SaliniFuture PipeAbboud ZahrDEPNawal Chatila(not given)Zeinab Chehab(not given)Walid DeghmanSocial CommitteeSamir Knio(not given)Walid Tani(not given)Malid TaniBeirut Inhabitants AssociationSalim KreidieDar El Nahda EngineeringDahej el MokdadMinistry of AgricultureMohammad El ZinniEutern PipeZianda ChernaBeirut Inhabitants AssociationSalim KreidieDar El Nahda Engineering <th>Beirut Municipality - 5 May 2012</th> <th></th>	Beirut Municipality - 5 May 2012	
Fay MushantafDar Al HandasahMohammad ChatilaUniversal EquipmenttRiwa Al-DerbasDar Al-HandasahJohn DaveyDar Al-HandasahSuheil SrourDar Al-HandasahBasma TraboulsiNational Women's UnionIsmail makkeCouncil for Dev. & ReconstructionTania ZakhanDirectorate General of AntiquitiesAssem FidawiCouncil for Dev. & ReconstructionAhmad MgharbelAssociation of the Charity CenterAref DiaLebanese UniversityMohammad Ali SinnoBeirut UnionIdriss SalehUnion of Lebanese & Arab AssociationsFathi ChatilaArab World Water magazineKhaled el DaoukGroup of Reform and ProgressImad AkkawiOrganization of Isa'af Sha'abiPhillipe NassarDar Al HandasahAntoine HabibFuture PipeZiad el SaliniFuture PipeZiad el Salini(not given)Zeinab Chehab(not given)Antoinette SleimanLitani River AuthorityMohammad el Z'anni(not given)Walid DeghmanSocial CommitteeSamir Knio(not given)Walid Itani(not given)Mahmud Oz'orOrganization of Isa'af Sha'abiRanda NemrMinistry of Energy and WaterKhaled ZahranBeirut Inhabitants AssociationSalim KreidieDar El Nahda EngineeringDahaj el MokdadMinistry of AgricultureMohamad el Z'anniEngeven)MathanaSocial CommitteeSanir KnioGroup gioles		Information International
Mohammad ChatilaUniversal EquipmenttRiwa Al-DerbasDar Al-HandasahJohn DaveyDar Al-HandasahElie Abou RjeiliDar Al HandasahSuheil SrourDar Al-HandasahBasma TraboulsiNational Women's UnionIsmail makkeCouncil for Dev. & ReconstructionTania ZakhanDirectorate General of AntiquitiesAssem FidawiCouncil for Dev. & ReconstructionAhmad MgharbelAssociation of the Charity CenterAref DiaLebanese UniversityMohammad Ali SinnoBeirut UnionMohammas elBeirut UnionIdriss SalehUnion of Lebanese & Arab AssociationsFathi ChatilaArab World Water magazineKhaled el DaoukGroup of Reform and ProgressImad AkkawiOrganization of Isa'af Sha'abiPhillipe NassarDar Al HandasahAntoine HabibFuture PipeZiad el SaliniFuture PipeZiad el Salini(not given)Antoinet SleimanLitani River AuthorityMohammad el Z'anni(not given)Walid DeghmanSocial CommitteeSamir Knio(not given)Walid DeghmanSocial CommitteeSamir KnioDar El Nahda EngineeringDahej el MokdadMinistry of Energy and WaterKhaled ZahranBeirut Inhabitants AssociationSalim KreidieDar El Nahda EngineeringDahali EdrissOperation Big BlueSamir KnioRot givenSouhaila EdrissOperation Big BlueSamir KraitLebanese U		
Riwa Al-DerbasDar Al-HandasahJohn DaveyDar Al-HandasahElie Abou RjeiliDar Al HandasahSuheil SrourDar Al-HandasahBasma TraboulsiNational Women's UnionIsmail makkeCouncil for Dev. & ReconstructionTania ZakhanDirectorate General of AntiquitiesAssem FidawiCouncil for Dev. & ReconstructionAhmad MgharbelAssociation of the Charity CenterAref DiaLebanese UniversityMohammad Ali SinnoBeirut UnionMohammas elBeirut UnionIdriss SalehUnion of Lebanese & Arab AssociationsFathi ChatilaArab World Water magazineKhaled el DaoukGroup of Reform and ProgressImad AkkawiOrganization of Isa'af Sha'abiPhillipe NassarDar Al HandasahAntoine HabibFuture PipeZiad el SaliniFuture PipeZad el Salini(not given)Antoinette SleimanLitani River AuthorityMohammad el Z'anni(not given)Walid DeghmanSocial CommitteeSamir Knio(not given)Walid DeghmanBeirut Inhabitants AssociationSalim KreidieDar El Nahda EngineeringDahej el MokadMinistry of Energy and WaterKhaled ZahranBeirut Inhabitants AssociationSalim KreidieDar El Nahda EngineeringDahej el MokadMinistry of AgricultureMona ItaniBeirut Inhabitants AssociationSalim KreidieDar El Nahda EngineeringDahej el MokadaMinistry of Energy an	-	
John DaveyDar Al-HandasahElie Abou RjeiliDar Al HandasahSuheil SrourDar Al-HandasahBasma TraboulsiNational Women's UnionIsmail makkeCouncil for Dev. & ReconstructionTania ZakhanDirectorate General of AntiquitiesAssem FidawiCouncil for Dev. & ReconstructionAhmad MgharbelAssociation of the Charity CenterAref DiaLebanese UniversityMohammad Ali SinnoBeirut UnionMohammad elBeirut UnionIdriss SalehUnion of Lebanese & Arab AssociationsFathi ChatilaArab World Water magazineKhaled el DaoukGroup of Reform and ProgressImad AkkawiOrganization of Isa'af Sha'abiPhillipe NassarDar Al HandasahAntoine HabibFuture PipeZiad el SaliniFuture PipeAbboud ZahrDEPNawal Chatila(not given)Antoinette SleimanLitani River AuthorityMohammad el Z'anni(not given)Walid DeghmanSocial CommitteeSamir Knio(not given)Walid Itani(not given)Mahmoud Oz'orOrganization of Isa'af Sha'abiRanda NemrMinistry of Energy and WaterKhaled ZahranBeirut Inhabitants AssociationSalim KreidieDar El Nahda EngineeringDahej el MokdadMinistry of AgricultureMona ItaniBeirut Inhabitants AssociationSalim KreidieDar El Nahda EngineeringDahej el MokdadMinistry of Energy and WaterMohalla		
Elie Abou RjeiliDar Al HandasahSuheil SrourDar Al-HandasahBasma TraboulsiNational Women's UnionIsmail makkeCouncil for Dev. & ReconstructionTania ZakhanDirectorate General of AntiquitiesAssem FidawiCouncil for Dev. & ReconstructionAhmad MgharbelAssociation of the Charity CenterAref DiaLebanese UniversityMohammad Ali SinnoBeirut UnionMohammas elBeirut UnionIdriss SalehUnion of Lebanese & Arab AssociationsFathi ChatilaArab World Water magazineKhaled el DaoukGroup of Reform and ProgressImad AkkawiOrganization of Isa'af Sha'abiPhillipe NassarDar Al HandasahAntoine HabibFuture PipeZiad el SaliniFuture PipeAboud ZahrDEPNawal Chatila(not given)Antoinette SleimanLitani River AuthorityMohammad el Z'anni(not given)Walid DeghmanSocial CommitteeSamir Knio(not given)Mahmoud Oz'orOrganization of Isa'af Sha'abiRanda NemrMinistry of Energy and WaterKhaled ZahranBeirut Inhabitants AssociationSalim KreidieDar El Nahda EngineeringDahej el MokdadMinistry of AgricultureMona ItaniBeirut Inhabitants AssociationSalim KreidieDar El Nahda EngineeringDahej el MokdadMinistry of Geregy and WaterMona ItaniBeirut Inhabitants AssociationSalim KreidieDar El Nahda Engineer		
Suheil SrourDar Al-HandasahBasma TraboulsiNational Women's UnionIsmail makkeCouncil for Dev. & ReconstructionTania ZakhanDirectorate General of AntiquitiesAssem FidawiCouncil for Dev. & ReconstructionAhmad MgharbelAssociation of the Charity CenterAref DiaLebanese UniversityMohammad Ali SinnoBeirut UnionMohammas elBeirut UnionIdriss SalehUnion of Lebanese & Arab AssociationsFathi ChatilaArab World Water magazineKhaled el DaoukGroup of Reform and ProgressImad AkkawiOrganization of Isa'af Sha'abiPhillipe NassarDar Al HandasahAntoine HabibFuture PipeZiad el SaliniFuture PipeAntoinet EsleimanLitani River AuthorityMohammad el Z'anni(not given)Walid DeghmanSocial CommitteeSamir Knio(not given)Mahmoud Oz'orOrganization of Isa'af Sha'abiRanda NemrMinistry of Energy and WaterKhaled ZahranBeirut Inhabitants AssociationSalim KreidieDar El Nahda EngineeringDahej el MokdadMinistry of AgricultureMona ItaniBeirut Inhabitants AssociationSalim KreidieDar El Nahda EngineeringDahej el MokdadMational Labor CampaignSouhaila EdrissOperation Big BlueSamir ZaatitiLebanese UniversityHassan JaafarHydrogeologistBassan JaafarHydrogeologistBassan JaberMinistry of Energ	-	
Basma TraboulsiNational Women's UnionIsmail makkeCouncil for Dev. & ReconstructionTania ZakhanDirectorate General of AntiquitiesAssem FidawiCouncil for Dev. & ReconstructionAhmad MgharbelAssociation of the Charity CenterAref DiaLebanese UniversityMohammad Ali SinnoBeirut UnionIdriss SalehUnion of Lebanese & Arab AssociationsFathi ChatilaArab World Water magazineKhaled el DaoukGroup of Reform and ProgressImad AkkawiOrganization of Isa'af Sha'abiPhilipe NassarDar Al HandasahAntoine HabibFuture PipeZiad el SaliniFuture PipeAbboud ZahrDEPNawal Chatila(not given)Antoinette SleimanLitani River AuthorityMohammad el Z'anni(not given)Walid DeghmanSocial CommitteeSamir Knio(not given)Walid Itani(not given)Mahmoud Oz'orOrganization of Isa'af Sha'abiRanda NemrMinistry of Energy and WaterKhaled ZahranBeirut Inhabitants AssociationSalim KreidieDar El Nahda EngineeringDahej el MokdadMinistry of AgricultureMona ItaniBeirut Inhabitants AssociationSalim KreidieDar El Nahda EngineeringDahej el MokdadMinistry of AgricultureMona ItaniLebanese UniversityHassan JaafarHydrogeologistBassan JaberMinistry of Energy and WaterMotassem FadelAmerican University of Beiru		
Ismail makkeCouncil for Dev. & ReconstructionTania ZakhanDirectorate General of AntiquitiesAssem FidawiCouncil for Dev. & ReconstructionAhmad MgharbelAssociation of the Charity CenterAref DiaLebanese UniversityMohammad Ali SinnoBeirut UnionMohammas elBeirut UnionIdriss SalehUnion of Lebanese & Arab AssociationsFathi ChatilaArab World Water magazineKhaled el DaoukGroup of Reform and ProgressImad AkkawiOrganization of Isa'af Sha'abiPhillipe NassarDar Al HandasahAntoine HabibFuture PipeZiad el SaliniFuture PipeAbboud ZahrDEPNawal Chatila(not given)Antoinette SleimanLitani River AuthorityMohammad el Z'anni(not given)Walid DeghmanSocial CommitteeSamir Knio(not given)Mahmoud Oz'orOrganization of Isa'af Sha'abiRanda NemrMinistry of Energy and WaterKhaled ZahranBeirut Inhabitants AssociationSalim KreidieDar El Nahda EngineeringDahej el MokdadMinistry of AgricultureMona ItaniBeirut Inhabitants AssociationSalim KreidieOperation Big BlueSamir ZaatitiLebanese UniversityHassan JaafarHydrogeologistBassan JaberMinistry of Energy and WaterMotassem FadelAmerican University of Beirut		
Tania ZakhanDirectorate General of AntiquitiesAssem FidawiCouncil for Dev. & ReconstructionAhmad MgharbelAssociation of the Charity CenterAref DiaLebanese UniversityMohammad Ali SinnoBeirut UnionMohammas elBeirut UnionIdriss SalehUnion of Lebanese & Arab AssociationsFathi ChatilaArab World Water magazineKhaled el DaoukGroup of Reform and ProgressImad AkkawiOrganization of Isa'af Sha'abiPhillipe NassarDar Al HandasahAntoine HabibFuture PipeZiad el SaliniFuture PipeAbboud ZahrDEPNawal Chatila(not given)Zeinab Chehab(not given)Antoinette SleimanLitari River AuthorityMohammad el Z'anni(not given)Walid Itani(not given)Walid Itani(not given)Mahmoud Oz'orOrganization of Isa'af Sha'abiRanda NemrMinistry of Energy and WaterKhaled ZahranBeirut Inhabitants AssociationSalim KreidieDar El Nahda EngineeringDahej el MokdadMinistry of AgricultureMona ItaniBeirut Inhabitants AssociationSalim KreidieDar El Nahda EngineeringDahej el MokdadMinistry of BeirutMona ItaniBeirut Inhabitants AssociationElham BekdashNational Labor CampaignSouhaila EdrissOperation Big BlueSamir ZaatitiLebanese UniversityHassan JaafarHydrogeologistBassam Jaber <t< td=""><td></td><td></td></t<>		
Assem FidawiCouncil for Dev. & ReconstructionAhmad MgharbelAssociation of the Charity CenterAref DiaLebanese UniversityMohammad Ali SinnoBeirut UnionMohammas elBeirut UnionIdriss SalehUnion of Lebanese & Arab AssociationsFathi ChatilaArab World Water magazineKhaled el DaoukGroup of Reform and ProgressImad AkkawiOrganization of Isa'af Sha'abiPhillipe NassarDar Al HandasahAntoine HabibFuture PipeZiad el SaliniFuture PipeAbboud ZahrDEPNawal Chatila(not given)Zeinab Chehab(not given)Zeinab Chehab(not given)Walid DeghmanSocial CommitteeSamir Knio(not given)Walid Itani(not given)Mahmoud Oz'orOrganization of Isa'af Sha'abiRanda NemrMinistry of Energy and WaterKhaled ZahranBeirut Inhabitants AssociationSalim KreidieDar El Nahda EngineeringDahej el MokdadMinistry of AgricultureMona ItaniBeirut Inhabitants AssociationSalim KreidieDar El Nahda EngineeringDahej el MokdadNational Labor CampaignSouhal EdrissOperation Big BlueSamir ZaatitiLebanese UniversityHassan JaafarHydrogeologistBassam JaberMinistry of Energy and WaterMotassem FadelAmerican University of Beirut		
Ahmad MgharbelAssociation of the Charity CenterAref DiaLebanese UniversityMohammad Ali SinnoBeirut UnionMohammas elBeirut UnionIdriss SalehUnion of Lebanese & Arab AssociationsFathi ChatilaArab World Water magazineKhaled el DaoukGroup of Reform and ProgressImad AkkawiOrganization of Isa'af Sha'abiPhillipe NassarDar Al HandasahAntoine HabibFuture PipeZlad el SaliniFuture PipeAbboud ZahrDEPNawal Chatila(not given)Zeinab Chehab(not given)Antoinette SleimanLitari River AuthorityMohammad el Z'anni(not given)Walid DeghmanSocial CommitteeSamir Knio(not given)Mahmoud Oz'orOrganization of Isa'af Sha'abiRanda NemrMinistry of Energy and WaterKhaled ZahranBeirut Inhabitants AssociationSalim KreidieDar El Nahda EngineeringDahej el MokdadMinistry of AgricultureMona ItaniBeirut Inhabitants AssociationSalim KreidieDar El Nahda EngineeringDahej el MokdadNational Labor CampaignSouhaila EdrissOperation Big BlueSamir ZaatitiLebanese UniversityHassan JaafarHydrogeologistBassam JaberMinistry of Energy and WaterMotassem FadelAmerican University of Beirut		· · · · · ·
Aref DiaLebanese UniversityMohammad Ali SinnoBeirut UnionMohammas elBeirut UnionIdriss SalehUnion of Lebanese & Arab AssociationsFathi ChatilaArab World Water magazineKhaled el DaoukGroup of Reform and ProgressImad AkkawiOrganization of Isa'af Sha'abiPhillipe NassarDar Al HandasahAntoine HabibFuture PipeZiad el SaliniFuture PipeAbboud ZahrDEPNawal Chatila(not given)Zeinab Chehab(not given)Antoinette SleimanLitari River AuthorityMohammad el Z'anni(not given)Walid DeghmanSocial CommitteeSamir Knio(not given)Mahmoud Oz'orOrganization of Isa'af Sha'abiRanda NemrMinistry of Energy and WaterKhaled ZahranBeirut Inhabitants AssociationSalim KreidieDar El Nahda EngineeringDahej el MokdadMinistry of AgricultureMona ItaniBeirut Inhabitants AssociationSalim KreidieDar El Nahda EngineeringDahej el MokdadNational Labor CampaignSouhaila EdrissOperation Big BlueSamir ZaatitiLebanese UniversityHassan JaafarHydrogeologistBassam JaberMinistry of Energy and WaterMotassem FadelAmerican University of Beirut		
Mohammad Ali SinnoBeirut UnionMohammas elBeirut UnionIdriss SalehUnion of Lebanese & Arab AssociationsFathi ChatilaArab World Water magazineKhaled el DaoukGroup of Reform and ProgressImad AkkawiOrganization of Isa'af Sha'abiPhillipe NassarDar Al HandasahAntoine HabibFuture PipeZlad el SaliniFuture PipeAbboud ZahrDEPNawal Chatila(not given)Zeinab Chehab(not given)Antoinette SleimanLitani River AuthorityMohammad el Z'anni(not given)Walid DeghmanSocial CommitteeSamir Knio(not given)Mahmoud Oz'orOrganization of Isa'af Sha'abiRanda NemrMinistry of Energy and WaterKhaled ZahranBeirut Inhabitants AssociationSalim KreidieDar El Nahda EngineeringDahej el MokdadMinistry of AgricultureMona ItaniBeirut Inhabitants AssociationElham BekdashNational Labor CampaignSouhaila EdrissOperation Big BlueSamir ZaatitiLebanese UniversityHassan JaafarHydrogeologistBassam JaberMinistry of Energy and Water		-
Mohammas elBeirut UnionIdriss SalehUnion of Lebanese & Arab AssociationsFathi ChatilaArab World Water magazineKhaled el DaoukGroup of Reform and ProgressImad AkkawiOrganization of Isa'af Sha'abiPhillipe NassarDar Al HandasahAntoine HabibFuture PipeZiad el SaliniFuture PipeAbboud ZahrDEPNawal Chatila(not given)Zeinab Chehab(not given)Antoinette SleimanLitani River AuthorityMohammad el Z'anni(not given)Walid DeghmanSocial CommitteeSamir Knio(not given)Mahmoud Oz'orOrganization of Isa'af Sha'abiRanda NemrMinistry of Energy and WaterKhaled ZahranBeirut Inhabitants AssociationSalim KreidieDar El Nahda EngineeringDahej el MokdadMinistry of AgricultureMona ItaniBeirut Inhabitants AssociationElham BekdashNational Labor CampaignSouhaila EdrissOperation Big BlueSamir ZaatitiLebanese UniversityHassan JaafarHydrogeologistBassam JaberMinistry of Energy and WaterMotassem FadelAmerican University of Beirut		· · · · · · · · · · · · · · · · · · ·
Idriss SalehUnion of Lebanese & Arab AssociationsFathi ChatilaArab World Water magazineKhaled el DaoukGroup of Reform and ProgressImad AkkawiOrganization of Isa'af Sha'abiPhillipe NassarDar Al HandasahAntoine HabibFuture PipeZiad el SaliniFuture PipeAbboud ZahrDEPNawal Chatila(not given)Zeinab Chehab(not given)Antoinette SleimanLitani River AuthorityMohammad el Z'anni(not given)Walid DeghmanSocial CommitteeSamir Knio(not given)Walid Itani(not given)Mahmoud Oz'orOrganization of Isa'af Sha'abiRanda NemrMinistry of Energy and WaterKhaled ZahranBeirut Inhabitants AssociationSalim KreidieDar El Nahda EngineeringDahej el MokdadMinistry of AgricultureMona ItaniLebanese UniversityHassan JaafarHydrogeologistBassam JaberMinistry of Energy and WaterMotassem FadelAmerican University of Beirut		
Fathi ChatilaArab World Water magazineKhaled el DaoukGroup of Reform and ProgressImad AkkawiOrganization of Isa'af Sha'abiPhillipe NassarDar Al HandasahAntoine HabibFuture PipeZiad el SaliniFuture PipeAbboud ZahrDEPNawal Chatila(not given)Zeinab Chehab(not given)Antoinette SleimanLitani River AuthorityMohammad el Z'anni(not given)Walid DeghmanSocial CommitteeSamir Knio(not given)Mahmoud Oz'orOrganization of Isa'af Sha'abiRanda NemrMinistry of Energy and WaterKhaled ZahranBeirut Inhabitants AssociationSalim KreidieDar El Nahda EngineeringDahej el MokdadMinistry of AgricultureMona ItaniLebanese UniversityHassan JaafarHydrogeologistBassam JaberMinistry of Energy and WaterMotassem FadelAntoinel Labor Campaign		
Khaled el DaoukGroup of Reform and ProgressImad AkkawiOrganization of Isa'af Sha'abiPhillipe NassarDar Al HandasahAntoine HabibFuture PipeZiad el SaliniFuture PipeAbboud ZahrDEPNawal Chatila(not given)Zeinab Chehab(not given)Antoinette SleimanLitani River AuthorityMohammad el Z'anni(not given)Walid DeghmanSocial CommitteeSamir Knio(not given)Mahmoud Oz'orOrganization of Isa'af Sha'abiRanda NemrMinistry of Energy and WaterKhaled ZahranBeirut Inhabitants AssociationSalim KreidieDar El Nahda EngineeringDahej el MokdadMinistry of AgricultureMona ItaniBeirut Inhabitants AssociationElham BekdashNational Labor CampaignSouhaila EdrissOperation Big BlueSamir ZaatitiLebanese UniversityHassan JaafarHydrogeologistBassam JaberMinistry of Energy and WaterMotassem FadelAmerican University of Beirut		
Imad AkkawiOrganization of Isa'af Sha'abiPhillipe NassarDar Al HandasahAntoine HabibFuture PipeZiad el SaliniFuture PipeAbboud ZahrDEPNawal Chatila(not given)Zeinab Chehab(not given)Antoinette SleimanLitani River AuthorityMohammad el Z'anni(not given)Walid DeghmanSocial CommitteeSamir Knio(not given)Walid Itani(not given)Mahmoud Oz'orOrganization of Isa'af Sha'abiRanda NemrMinistry of Energy and WaterKhaled ZahranBeirut Inhabitants AssociationSalim KreidieDar El Nahda EngineeringDahej el MokdadMinistry of AgricultureMona ItaniBeirut Inhabitants AssociationElham BekdashNational Labor CampaignSouhaila EdrissOperation Big BlueSamir ZaatitiLebanese UniversityHassan JaafarHydrogeologistBassam JaberMinistry of Energy and WaterMotassem FadelAmerican University of Beirut		-
Phillipe NassarDar Al HandasahAntoine HabibFuture PipeZiad el SaliniFuture PipeAbboud ZahrDEPNawal Chatila(not given)Zeinab Chehab(not given)Antoinette SleimanLitani River AuthorityMohammad el Z'anni(not given)Walid DeghmanSocial CommitteeSamir Knio(not given)Walid Itani(not given)Mahmoud Oz'orOrganization of Isa'af Sha'abiRanda NemrMinistry of Energy and WaterKhaled ZahranBeirut Inhabitants AssociationSalim KreidieDar El Nahda EngineeringDahej el MokdadMinistry of AgricultureMona ItaniLebanese UniversityHassan JaafarHydrogeologistBassam JaberMinistry of Energy and WaterMassem FadelAmerican University of Beirut		
Antoine HabibFuture PipeZiad el SaliniFuture PipeAbboud ZahrDEPNawal Chatila(not given)Zeinab Chehab(not given)Antoinette SleimanLitani River AuthorityMohammad el Z'anni(not given)Walid DeghmanSocial CommitteeSamir Knio(not given)Walid Itani(not given)Mahmoud Oz'orOrganization of Isa'af Sha'abiRanda NemrMinistry of Energy and WaterKhaled ZahranBeirut Inhabitants AssociationSalim KreidieDar El Nahda EngineeringDahej el MokdadMinistry of AgricultureMona ItaniLebanese UniversityHassan JaafarHydrogeologistBassam JaberMinistry of Energy and WaterMotassem FadelAmerican University of Beirut		5
Ziad el SaliniFuture PipeAbboud ZahrDEPNawal Chatila(not given)Zeinab Chehab(not given)Antoinette SleimanLitani River AuthorityMohammad el Z'anni(not given)Walid DeghmanSocial CommitteeSamir Knio(not given)Walid Itani(not given)Mahmoud Oz'orOrganization of Isa'af Sha'abiRanda NemrMinistry of Energy and WaterKhaled ZahranBeirut Inhabitants AssociationSalim KreidieDar El Nahda EngineeringDahej el MokdadMinistry of AgricultureMona ItaniBeirut Inhabitants AssociationElham BekdashNational Labor CampaignSouhaila EdrissOperation Big BlueSamir ZaatitiLebanese UniversityHassan JaafarHydrogeologistBassam JaberMinistry of Energy and WaterMotassem FadelAmerican University of Beirut		
Abboud ZahrDEPNawal Chatila(not given)Zeinab Chehab(not given)Antoinette SleimanLitani River AuthorityMohammad el Z'anni(not given)Walid DeghmanSocial CommitteeSamir Knio(not given)Walid Itani(not given)Walid Itani(not given)Mahmoud Oz'orOrganization of Isa'af Sha'abiRanda NemrMinistry of Energy and WaterKhaled ZahranBeirut Inhabitants AssociationSalim KreidieDar El Nahda EngineeringDahej el MokdadMinistry of AgricultureMona ItaniBeirut Inhabitants AssociationElham BekdashNational Labor CampaignSouhaila EdrissOperation Big BlueSamir ZaatitiLebanese UniversityHassan JaafarHydrogeologistBassam JaberMinistry of Energy and WaterMotassem FadelAmerican University of Beirut		
Zeinab Chehab(not given)Antoinette SleimanLitani River AuthorityMohammad el Z'anni(not given)Walid DeghmanSocial CommitteeSamir Knio(not given)Walid Itani(not given)Walid Itani(not given)Mahmoud Oz'orOrganization of Isa'af Sha'abiRanda NemrMinistry of Energy and WaterKhaled ZahranBeirut Inhabitants AssociationSalim KreidieDar El Nahda EngineeringDahej el MokdadMinistry of AgricultureMona ItaniBeirut Inhabitants AssociationElham BekdashNational Labor CampaignSouhaila EdrissOperation Big BlueSamir ZaatitiLebanese UniversityHassan JaafarHydrogeologistBassam JaberMinistry of Energy and WaterMotassem FadelAmerican University of Beirut		•
Zeinab Chehab(not given)Antoinette SleimanLitani River AuthorityMohammad el Z'anni(not given)Walid DeghmanSocial CommitteeSamir Knio(not given)Walid Itani(not given)Walid Itani(not given)Mahmoud Oz'orOrganization of Isa'af Sha'abiRanda NemrMinistry of Energy and WaterKhaled ZahranBeirut Inhabitants AssociationSalim KreidieDar El Nahda EngineeringDahej el MokdadMinistry of AgricultureMona ItaniBeirut Inhabitants AssociationElham BekdashNational Labor CampaignSouhaila EdrissOperation Big BlueSamir ZaatitiLebanese UniversityHassan JaafarHydrogeologistBassam JaberMinistry of Energy and WaterMotassem FadelAmerican University of Beirut	Nawal Chatila	(not aiven)
Antoinette SleimanLitani River AuthorityMohammad el Z'anni(not given)Walid DeghmanSocial CommitteeSamir Knio(not given)Walid Itani(not given)Mahmoud Oz'orOrganization of Isa'af Sha'abiRanda NemrMinistry of Energy and WaterKhaled ZahranBeirut Inhabitants AssociationSalim KreidieDar El Nahda EngineeringDahej el MokdadMinistry of AgricultureMona ItaniBeirut Inhabitants AssociationElham BekdashNational Labor CampaignSouhaila EdrissOperation Big BlueSamir ZaatitiLebanese UniversityHassan JaafarHydrogeologistMotassem FadelAmerican University of Beirut		
Mohammad el Z'anni(not given)Walid DeghmanSocial CommitteeSamir Knio(not given)Walid Itani(not given)Mahmoud Oz'orOrganization of Isa'af Sha'abiRanda NemrMinistry of Energy and WaterKhaled ZahranBeirut Inhabitants AssociationSalim KreidieDar El Nahda EngineeringDahej el MokdadMinistry of AgricultureMona ItaniBeirut Inhabitants AssociationElham BekdashNational Labor CampaignSouhaila EdrissOperation Big BlueSamir ZaatitiLebanese UniversityHassan JaafarHydrogeologistBassam JaberMinistry of Energy and WaterMotassem FadelAmerican University of Beirut	Antoinette Sleiman	
Walid DeghmanSocial CommitteeSamir Knio(not given)Walid Itani(not given)Mahmoud Oz'orOrganization of Isa'af Sha'abiRanda NemrMinistry of Energy and WaterKhaled ZahranBeirut Inhabitants AssociationSalim KreidieDar El Nahda EngineeringDahej el MokdadMinistry of AgricultureMona ItaniBeirut Inhabitants AssociationElham BekdashNational Labor CampaignSouhaila EdrissOperation Big BlueSamir ZaatitiLebanese UniversityHassan JaafarHydrogeologistMotassem FadelAmerican University of Beirut		
Samir Knio(not given)Walid Itani(not given)Mahmoud Oz'orOrganization of Isa'af Sha'abiRanda NemrMinistry of Energy and WaterKhaled ZahranBeirut Inhabitants AssociationSalim KreidieDar El Nahda EngineeringDahej el MokdadMinistry of AgricultureMona ItaniBeirut Inhabitants AssociationElham BekdashNational Labor CampaignSouhaila EdrissOperation Big BlueSamir ZaatitiLebanese UniversityHassan JaafarHydrogeologistMotassem FadelAmerican University of Beirut	Walid Deghman	
Walid Itani(not given)Mahmoud Oz'orOrganization of Isa'af Sha'abiRanda NemrMinistry of Energy and WaterKhaled ZahranBeirut Inhabitants AssociationSalim KreidieDar El Nahda EngineeringDahej el MokdadMinistry of AgricultureMona ItaniBeirut Inhabitants AssociationElham BekdashNational Labor CampaignSouhaila EdrissOperation Big BlueSamir ZaatitiLebanese UniversityHassan JaafarHydrogeologistBassam JaberMinistry of Energy and WaterMotassem FadelAmerican University of Beirut		(not given)
Mahmoud Oz'orOrganization of Isa'af Sha'abiRanda NemrMinistry of Energy and WaterKhaled ZahranBeirut Inhabitants AssociationSalim KreidieDar El Nahda EngineeringDahej el MokdadMinistry of AgricultureMona ItaniBeirut Inhabitants AssociationElham BekdashNational Labor CampaignSouhaila EdrissOperation Big BlueSamir ZaatitiLebanese UniversityHassan JaafarHydrogeologistBassam JaberMinistry of Energy and WaterMotassem FadelAmerican University of Beirut	Walid Itani	
Randa NemrMinistry of Energy and WaterKhaled ZahranBeirut Inhabitants AssociationSalim KreidieDar El Nahda EngineeringDahej el MokdadMinistry of AgricultureMona ItaniBeirut Inhabitants AssociationElham BekdashNational Labor CampaignSouhaila EdrissOperation Big BlueSamir ZaatitiLebanese UniversityHassan JaafarHydrogeologistBassam JaberMinistry of Energy and WaterMotassem FadelAmerican University of Beirut	Mahmoud Oz'or	
Khaled ZahranBeirut Inhabitants AssociationSalim KreidieDar El Nahda EngineeringDahej el MokdadMinistry of AgricultureMona ItaniBeirut Inhabitants AssociationElham BekdashNational Labor CampaignSouhaila EdrissOperation Big BlueSamir ZaatitiLebanese UniversityHassan JaafarHydrogeologistBassam JaberMinistry of Energy and WaterMotassem FadelAmerican University of Beirut	Randa Nemr	
Dahej el MokdadMinistry of AgricultureMona ItaniBeirut Inhabitants AssociationElham BekdashNational Labor CampaignSouhaila EdrissOperation Big BlueSamir ZaatitiLebanese UniversityHassan JaafarHydrogeologistBassam JaberMinistry of Energy and WaterMotassem FadelAmerican University of Beirut	Khaled Zahran	
Dahej el MokdadMinistry of AgricultureMona ItaniBeirut Inhabitants AssociationElham BekdashNational Labor CampaignSouhaila EdrissOperation Big BlueSamir ZaatitiLebanese UniversityHassan JaafarHydrogeologistBassam JaberMinistry of Energy and WaterMotassem FadelAmerican University of Beirut		Dar El Nahda Engineering
Mona ItaniBeirut Inhabitants AssociationElham BekdashNational Labor CampaignSouhaila EdrissOperation Big BlueSamir ZaatitiLebanese UniversityHassan JaafarHydrogeologistBassam JaberMinistry of Energy and WaterMotassem FadelAmerican University of Beirut	Dahej el Mokdad	5
Elham BekdashNational Labor CampaignSouhaila EdrissOperation Big BlueSamir ZaatitiLebanese UniversityHassan JaafarHydrogeologistBassam JaberMinistry of Energy and WaterMotassem FadelAmerican University of Beirut		
Souhaila EdrissOperation Big BlueSamir ZaatitiLebanese UniversityHassan JaafarHydrogeologistBassam JaberMinistry of Energy and WaterMotassem FadelAmerican University of Beirut	Elham Bekdash	
Samir ZaatitiLebanese UniversityHassan JaafarHydrogeologistBassam JaberMinistry of Energy and WaterMotassem FadelAmerican University of Beirut		
Hassan JaafarHydrogeologistBassam JaberMinistry of Energy and WaterMotassem FadelAmerican University of Beirut	Samir Zaatiti	
Bassam JaberMinistry of Energy and WaterMotassem FadelAmerican University of Beirut	Hassan Jaafar	· · · · · · · · · · · · · · · · · · ·
	Bassam Jaber	
Mohammad Khaled Soubra Office of MP Bahaa El Dine Itani	Motassem Fadel	American University of Beirut
	Mohammad Khaled Soubra	Office of MP Bahaa El Dine Itani

Fathi Chatila - Arab World Water	Response
The fact that the Damour reservoir can supply 32 $\rm Mm^3$ is wrong. There is the capacity for 90 $\rm Mm^3$	The Consultant will be checking the capacity for reservoir storage and supply during the study.
The Awali Project is 90% from Litani, it should not be called Awali	The current proposal is for no further water for Beirut to be taken from Nahr Litani
In the 1970's the people of South Lebanon were against water being conveyed from Nahr Litani to Beirut.	Noted
Nahr Litani is the most polluted river in Lebanon but MEW claims it can be treated conventionally. They disregard the fact that sixty villages around Qaraoun are susceptible to diseases such as cancer due to the bad water quality.	Whilst the Litani continues to suffer pollution, ongoing projects such as Litani Wastewater will substantially improve water quality. The enforcement of existing environmental laws could be used to address specific problematic discharges.
Salim Kriedieh - Dar El Nahda Engineering	Response
Provide drinking water from Bisri dam	As shown in the presentation, this is one of the options being studied.
Idriss Saleh - President of Union of the Lebanese and Arab Associations	Response
I recommend to group all the specialists to come up with a solution	To the same end, the Consultant has been appointed to consider everyone's point-of-view and make a considered judgement
Randa Nemer - Advisor to MEW	Response
With the construction of Canal 800 and Canal 900 there is insufficient water to supply Greater Beirut from Qaraoun to supply Greater Beirut area. If the money is provided, all three dams will be implemented, because over the years the costs will only rise.	No response required
Basma Traboulsi - National Women's Union	Response
We don't want water if it will be polluted	It will be the intention of both the Ministry and the Water Establishment to ensure water delivered to consumers' taps meets current environmental health standards and is fit-for-purpose
Hassan Jaafar - Hydrogeologist	Response
Qaraoun water does not go to Beirut consumers	The Consultant confirms that at the present time no Qaraoun water is supplied to Greater Beirut, and as MEW has commented above, it is not proposed to do so in the future

Abboud Zahr - DEP	Response
I am a citizen who buys water due to water shortage in Beirut. We need a solution, I don't care what decision you take, and I just need to have water in my tap	I am sure your concerns are shared by the vast majority of Beirut's population and this is what the National Water Strategy aims to provide
My greatest concern is that after the water is conveyed, the water quantities will actually decrease rather than increase because of the excess of leakage that will occur when the water pressure suddenly increases in the pipes. Poor conditions of the household connections lead to leakage. Thus they need to be rehabilitated at the same time of the project.	You are correct to highlight the present significance of leakage. For this reason the GBWSP includes major elements of leakage identification and repair, and the installation of both bulk meters on the distribution network and household meters to monitor water use and assist with the identification of future leaks
Aref Dia - Lebanese University	Response
Qaraoun Lake contains cyanobacteria, which is a dangerous toxin. Does the Ministry know by what means and where it will be treated?	For those not familiar with the term, cyanobacteria are more commonly known as blue-green algae, a variety of planktonic cells found in most terrestrial and aquatic habitats; in the sea and fresh water, in the soil and on bare rock. Some cyanobacteria produce cytotoxins that may be harmful to animal and marine life, including humans but 30-50% of cyanobacteria are harmless. A number of standard elements of conventional water treatment process streams, such as flocculation, chlorination, microfiltration and ozonation have been shown to be effective in destroying cyanobacteria and in removing microcystins, a major cytotoxin common in fresh water for which the WHO has established a guideline value. Any future MEW/BMLWE treatment plant will be expected to meet or exceed WHO standards for water quality delivered to consumers. The reduction in discharges into the environment of nutrient-high wastewaters will also reduce the potential for cyanobacteria and algal bloom formation
Imad Akkawi - Organization of Isa'af Sha'abi	Response
For 42 years, studies have discussed Litani's pollution. People from the south need this water for their development	Litani water is indeed vital for South Lebanon.

Ahmad Mgharbel - Association of the Charity Center	Response
Leakage is external (visual) and hidden. I will focus on the visual leakage and leave the other leakage to be discussed by specialists. Leakage occurs as a result of float valve malfunction, water tank and pipe deterioration. I therefore suggest giving notice to fix all leakages within a specific time frame and thereafter penalize offenders, and increase public awareness of the negative impact of leakages.	Leakage is indeed an important issue and current estimates are that 50% or more of water put into distribution may be lost. The GBWSP includes elements for leakage identification and repair, for bulk metering to help identify future leaks, and for household metering to assist families better manage their own losses. Whether regulation of public activities within the water sector will work in Lebanon any better than it does in other sectors will doubtless be subject to debate. Almost certainly, one recommendation of the GBWSAP ESIA will be the establishment of a 'hot line' via which citizens can report leakages and water use abuse.
Unattributed Comment	Response
The stakeholders are not concerned with people's opinion; they do projects without asking people	While accepting this may be the view of many, the Consultant views everyone, those that supply and consume water, as stakeholders. Hence the Consultant has embarked on the present series of public consultation meetings and will hold another round of meetings to report the results of his study
The people of Beirut want Damour Dam because of its easy access and better water quality than other rivers	If this is the case the present study will confirm it.
The numbers in the presentation are not correct.	The numbers in the presentation are drawn from recognised sources such as MEW's National Water Strategy, the World Bank's GBWSP Project Appraisal Document, and the various Feasibility Reports for the dam options. For Scoping purposes they will suffice and the Consultant will endeavor to elicit the correct figures for presentation in the ESIA
Despite considering mainly surface water, 75% of Lebanon's geology comprises karst formations. Thus we need to take into consideration ground water	Ground water is already an important source of water supply and will continue to be so. Over-abstraction of the coastal aquifers has increasingly led to saline intrusion. While valuable ground water resources remain these have to be fully investigated and shown to be sustainable before they can be relied upon for vital supplies such as for the capital. There is currently a moratorium on the drilling of new water wells

**PowerPoint Presentation and Handout** 

der stattenstenen	مشروع زيادة تخلية منطلة بيروت الكبري بعياه الشرب دراسة عليم الأثر البيلي والإمتداعي	Â	۵	â
Presenter	rs		قدمون	الم
	ور المقدم الرئيسي لهذه الندوة	ن الدرياس بد	السيدة روء	منقوم
		عن استلتكم:	نىر للاجابة	کیا حط
	ور رئيس الجلسة	لذي سيقوم بد	ی سرور - ا	د. سهر
نذية منطقة بيروت	الاثر البيئي والاجتماعي المشروع زيلاة ت		ن داي <b>في-</b> قاة رى بمياه ال	
	ي مجال البيئة	۵- مختصبة فر	فاي مشنتة	الأنسة
الجيو تقنية	ٿر  البيئي و الإجتماعي اخصائيين في مجال			
	والخصائيين اجتماعيين	وبناه المدود و	بيدرولوجيا	واله
د عاصم فیداوی -	التي تتجاوز النطاق المباشر للمشروع السي	على الإسللة	نىر ئلاجابة	کہا حط
	طعَّةٌ بيروت الكبرى بمياه الشرب لدى مجلَّم			

ة بيروت الكبرى بمياه الشرب ر البني والإحتماعي يلة الأرلى	دراسة تقييم الأثر	مشروع ز
Greater Beirut Water Supply Environmental and Social Phase	Impact Assess	

	مروع زيادة تطبقة ملطلة بيروت القيري بنياد الشرب د راسة عليم الأثر البيلي والإهتماهي	- 🍇 💰
Outline		العناوين
. كحل مختمل	• بناء المىدود	<ul> <li>الوضع الحالي لامدادات المياه</li> </ul>
المواقع المقترحة . د: «		<ul> <li>شح المياه في لبنان</li> <li>الوضع المستقبل المتوقع</li> </ul>
لمله للمدود ية البيئية والإجتماعية	<ul> <li>الآثار المحة</li> <li>خطة للإدار</li> </ul>	• معلجة مشكلة شح المياه
شلاك الاراضي	1 1	<ul> <li>مشروع زيادة تغذية منطقة بيروت</li> <li>GBWSAP الكبرى بمياه الشرب</li> </ul>
العامة	<ul> <li>استقبارات</li> </ul>	<ul> <li>الخيارات التي سيتم البحث فيها</li> </ul>

🏩 🗕	مشروع وبالاذنخابة منطلة بيروت الغرى بعياه الشرب دراسة تخير للأثر البتار والإجتادي	
أهداف الندوة	of this session	Objectives
إن أهداف الندوة اليوم هي:		
1 . شرح أولي عن نطاق مش	ع زيلاة تغذية منطقة بيروت الكبرء	بمياه الشرب.
<ol> <li>عرض ملخص للتقييم المحتملة، منها الإيجابي والم</li> </ol>	لأولي للاستشاري فيما يخص الآثا ي.	للبيئية والاجتماعيا
<ol> <li>الحصول على تعليقتكم بو القرار المحمون الإ المحمون الإ المحمون المحم واضون المحمون المحمو محمون المحمون المحم محمون المحمون المح</li></ol>	أن المشروع، الإيجابية منها والسلبيا لر خلال عملية تقييم الأثر البيئي والا	، وتسجيل ملاحظاتك جتماعي.

	مشروع زيادة تخلية ملطلة بيروت القيري بنياد الشرب دراسة ظهير الأثر أقبلي والإهتماهي	<u></u>	٠	æ
Lebanon's	Water Stress	، لبنان	المياه في	شح ا
كمية كبيرة مفقودة الى	بة بـ 735 مليون متر مكعب/منوياً، تذهب	المياه السطحيا	سوع ندفق	• بقدر مج
				البحر
	في لبنان إلى العوامل التالية:	قطاع المياه ف	باب مشاكل	• ئعود أس
	ِ فعَالة ومحدودة وقديمة	، وتوزيع غير	ا شبکات نقل	~
	التعرفة المتعلقة بالاستهلاك	ادات و هیکیلیة	فياب العد	1
مالحة	بياه الجوفية، مما يؤدي إلى تسرَّب المياه ال	، استخراج ال	الافراط في	1
	ر المحتسبة والضعف في استرداد التكاليف	من المياه غي	، نمبة عالية	1
	البنية التحتية الحديثة للمياه	لاستثمار في	ا نقص في ا	1
	سائية	القدرة المؤمس	اضعف في	1
	والمشاركة العامة	بي و المشورة	اغياب الوء	1

# 🏯 🗕 🙇

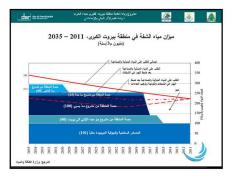
#### Present Water الوضع الحالي لامدادات المياه Supply Situation

 بقدر عدد سكان لبنان بـ4.4 مليون (2010)، 46% منهم يعيشون في بيروت الكيرى وجبل لبنان يتلقى 1.9 مليون شخصاً المياه من جعيتا عبر محطات المعالجة في الضبية وأبار الدامور وعدة مصادر ثانوية، إلا أن امدادت المياه غير كافية وغير متوازنة مومسياً

 تتلقى بعض الاسر الميله من الشبكة العامة لأقل من 3 ساعات يومياً في منطقة بيروت الكبرى تعتمد الكثير من الاسر على:

(أ) المياه الجوفية من الأبار ذات البنية المسعيفة و غالباً غير قانونية (ب) شراء المياه من الخزانات العائدة للقطاع الخاص، منها ما هو غير صائح للشرب

(ج) مياه الشرب المعبئة ذات الكلفة العالية ومنها ما هو غير صالح للشرب



#### 4 . **Predicted Future** الوضع المستقبلي المتوقع

#### Situation يقدر عدد سكان بيروت الكبرى بـ1.9 مليون (2010)

- من المتوقع ان يصل عدد سكان بيروت الكبرى الى 2.3 مليون بحلول العلم 2035 من المتوقع أن يصل الطلب على المياه المنزلية والصناعية إلى 341 مليون م١٩لمنة بطول العام 2035
  - تقدر مصادر المياه الحالية بـ 101مليون م<sup>3</sup> السنة
- تقدر حصة منطقة بيروت الكبرى من جر مياه الأولي إلى بيروت بـ 40 مليون م<sup>3</sup> السنة
- يقدر حجم المياه الذي سنتوفر من سد بسري، جنّة، والدامور بـ155 مليون م<sup>3</sup>/السنة
- الحد من الطلب من خلال ضبط الهدر في الشبكات، وتركيب العدادات وتوعية العامة

#### 2 ۲ معالجة مشكلة شح المياه Addressing Water Stress (short-term) على المدى القصير (2) يتضمن مشروع جرّ مياه الأولى إلى بيروت : √ نفق بطول 27 كم محطة المعالجة في الوردانية خزانات في الحدث والحازمية

- √ شبكات توزيع
  - √ عدادات

## 🙈 🛞 🚊

#### معالجة مشكلة شح المياه على المدى القصير (1)

#### Addressing Water Stress (short-term)

 أطلقت الحكومة اللبنانية من خلال وزارة الطاقة والمياه، مجلس الانماء والاعمار ومؤسسة مياه بيروت وجبل لبنان مشروع حر مياه الأولي إلى بيروت لسد العجز الحالي وضملن الامدادات الممتدامة لتثبية الطلب على المدى القصير والمتوسط

مسيتم من خلال المشروع نقل 50 مليون متر مكعب (40 مليون لمياه الشفة و10 مليون للإستعمالات الصناعية) من مد القرعون، وعين الزرقا، ونبع نفق جزين والنهر الأولي الى جون عبر قناة قائمة، ثم نقلها في قنة جديدة الى خلدة ومعالجتها في محطة جديدة في الوردانية بغية توزيعها على المستهليكن في بيروت الكبرى .

#### A <u>æ</u>

#### مشروع زيادة تغذية منطقة بيروت الكبرى بمياه الشرب GBWSAP (1)

dar der at handanate

ينقسم مهام المشروع الى مرحلتين :

المرحلة الاولى

 اجراء مراجعة تقنية، إقتصادية، بيئية، واجتماعية واسعة، من ضمنها تقييم اولي للائر البيئي والاجتماعي لكافة المصادر البديلة واقتراح الخيار مغضتل

#### المرطة الثانية

 اجراء تقييم للاثر البيئي والاجتماعي من الفئة أ، من ضمنها خطة ادارة بيئية، وإذا لزم الإمر ، مستندات اعادة الإسكان، للخيار المفضل الموافق عليه

#### A <u>A</u> ۲

معالجة مشكلة شح المياه على المدى الطويل

#### Addressing Water Stress (long-term)

der er

 بدأ مجلس الانماء والاعمار، بالتعلون مع وزارة الطاقة والمياه ومؤمسة مياه بيروت وجبل لبنان، مشروع *زيلدة تغذية منطقة بيروت الكبرى بمياه الشرب* GBWSAP بغية تحديد وسائل تعزيز المياه في بيروت الكبرى الاكلر استدامة بيئياً والمقبولة اجتماعياً كي تلبي الطلب على المدى الطويل.



#### مىلىروچ زىرۇن ئەنىمۇ، ئىشۇ، بىرە ئىرى بىرە ئىرى ئىل ھەرۇكر ھەرىزچىلارىك

مشروع زيادة تغذية منطقة بيروت الكبرى بمياه الشرب GBWSAP (2)

سوف يتبع تقييم الأثر البيئي والإجتماعي للمشروع المعايير الدولية مثل
 ضمقات البنك الدولي، وذلك وفقاً لمياسة الحكومة اللبنانية.

 تم تكليف دار الهندسة (شاعر وستمار كره) لتحضير الدراسة، نظراً لخبرتها الطويلة في مشاريع البنى التحقية، ولكونها لم تقم بإعداد أي من الدراسات التي ستم مراجعتها.



der ähendesen	وع زبادة تحلية منطنة بيروت الغري معاه الشرب دراسة عليم لأثر النباي والإمتنامي	÷ 🎎 🛞 🌲
Alternative So of Water	ource	الخيارات التي سيتم البحث فيها
	5. بناء المىدود	1. خیار الـ <<لا مشروع>>
٦	6. المياه الجوفي	<ol> <li>التحسين بالتوزيع</li> </ol>
بحر	7. تطية مياه ال	<ol> <li>الحد من التسرب</li> </ol>
الأمطار	8. حصلا مياه	<ol> <li>تخفيض المياه غير المحتمية</li> </ol>
الصرف الصحي	9. معالجة مياه	
































	ع زبادة تخلية منطلة بيروت الكواي بنياه الشرب دراسة تقيم الأثر البيلي والإجتاعي	entre 🎑 🌺 🗝
Jannah Dam Nahr Ibrahir		سد جنة على نهر ابراهيم (7)
		N/AL
合理的		
		122

ų70	دراسة عليم الأكر البنلي		<u> </u>
		واقع الثلاثة	مقارنة بين الم
مسلمة اليعيرة	الارتفاع المقترح	اللهر	الست
5.9 كلم²	74 م	نهر الاولي	بسري
1.2 كلم²	90 م	نهر الدامور	الدامور (موقعين)
1.0 كلم <sup>2</sup>	105 م	تهر ابراهیم	جنة
	5.9 <del>کام</del> <sup>2</sup> 1.2 کلم <sup>2</sup>	es الارتفاع المتحن مستنة اليبيرة الارتفاع المتحن مستنة اليبيرة 2,5.9 , 74 2,51.2 , 90	واقع الثلاثة النبر الارتفاع المتعن سنسة البنيرة النبر الاولي 74 م 5.9 علم <sup>2</sup> نبر الدامور 90 م 1.2 علم <sup>2</sup>

Potential Impacts of Dams (2)	للسدود (2)	لآثار المحتملة
	1. الآثار الدائمة	
مىلېي	ايجابي	مىلغة
<ul> <li>فقص في موارد المياه السطحية</li> <li>تخفيض موارد الري وزيادة في التلوث</li> </ul>	<ul> <li>السيطرة على الفيضان</li> </ul>	ادارة الحوض الأسقل
•فقدان النباتات الطبيعية •فقدان النتوع البيولوجي البري والنهري •تقرّير على موارد الأسماك	<ul> <li>إيقام بحيرات وموائل طبيعية جديدة</li> <li>تكاثر انواع جديدة: النباتك،</li> <li>الطيور المانية، الزواحف</li> </ul>	التنوع البيولوجي والموائل الطبيعية
•تهجير المقيمين والاحمال التجارية •أثار خاصة على القلف الضعيفة	<ul> <li>توفير فرص اقتصادية جنينة</li> </ul>	اعادة الإسكان القسرية
•ترّايد الأمراض المتعلّقة بالنياه •ترّايد مخاطر الزلازل •سلامة المدود	<ul> <li>تحمين الوصول الى الخدمات الصحية والاجتماعية</li> </ul>	الصحة العامة

ential Impacts Dams (1)	للة للسدود (1)	الآثار المحتم
	1. الآثار الدائمة	
سلبي	ايجابي	ئمسالة
• خسارة المناظر الطبيعية والاراة الزراعية • خسارة المجتمعات، المنازل، و.« الاعمل	<ul> <li>تحسين الوصول من والى الأراضي المجاورة للسد والبحيرة</li> </ul>	• استملاك الأراضي
•صعوبة الوصول إلى بعض الأما •الترميك •تأكل الترية •سلامة السد	<ul> <li>توفير مصدر إضافي للمواد والطافة</li> <li>القوام بأنشطة ترفيهية في محيط السد والبحيرة</li> </ul>	• تجميع المياه
•جرف المنشق المبنية	<ul> <li>تنمية السيلحة والانشطة الترفيهية</li> <li>فرص حمل جديدة</li> </ul>	• ادارة الحوض الأحلى

der et handesafs	مشروع وزيادة تنغية منطلة بيروت القبري بنياه الشرب درياسة طيير الأكر البيلي والإجتماعي		۵	æ
Environmer Managemer			البينية	الإدارة
ة عن المشروع، خلال	هد ، وإدارة كل من الآثار السلبية الناتجا	لتقادي، ال	تتراح سبل	• سيتم إة
	لمغيل.	لبناء، والتظ	تصميم، وا	فترة ال
	بِية والإجتماعية.	للإدارة البي	عداد خطة	• سيتم إ

سيقوم المقاول بتحضير خطة للإدارة البيئية خلال فترة البناء.

Potential Impacts of Dams (3)	للة للسدود (3)	الآثار المحتم
وكتة	2. الآثار ال	
سلبي	ايجابي	لمسالة
<ul> <li>الأثار الاعتيانية الناجمة خلال البناه: ضجيع، غبار، إعاقة في حركة السير</li> </ul>	<ul> <li>التوظيف المؤقف</li> <li>الطلب المتزايد على الخدمات المحلية</li> </ul>	<ul> <li>الأثار خاتل</li> <li>فترة اليناه</li> </ul>
. البناء	3. أثار ما بع	
<ul> <li>•زيانة في انبعالك غازات الإحقياس الحراري من معطة توليد الكهرباه والبحيرة</li> <li>•إحتمال زيانة الثلوث في الحوض الأسقل</li> <li>•خساتر بمبب القبض</li> <li>•مالمة الممود</li> </ul>	<ul> <li>توظيف مشغلي السد والمحطة</li> <li>انخفاض في الفياضنانات الإقليمية</li> <li>انخفاض في ذاكل التربة في</li> <li>الحوض الأسفل</li> </ul>	<ul> <li>الأثار</li> <li>التشغيلية</li> </ul>

der trattorisch	مشروع زيلاة نطبة منطلة بيروت الفيري بعياء الشرب دراسة عليم الأثر البيلي والإمدنامي		۸	æ
Your Opinior	n Matters		يهمنا	رأيكم
	ركم بعد أن اطلعتم على المشروع.	وجهات نظر	ڏن معرفة	نود ا
, ملاحظات,	والاشارة الى أية هواجس، أو إبداء أي	ح أي سؤال	يدوا بطر	لا تتر
	بة البيئية أو الاجتماعية؟	الأثار الأولم	ي بنظركم	ما هم
	ناص الذين تمثلونهم؟	يتأثر الاشد	يُحتَمل ان	کيف
		تتمعكم؟	میتلار مج	کيف
	الم ا	انتم وعلالتة	متتلارون	کيف

طبيق عانل لاستمالك الأراضي وإعادة الإسكان. التولم بمسع اجتماعي واقتصادي من شقة توفير المعلومات اللازمة عن الأسر والشركات.	<ul> <li>تطبيق عادل لاستمالك الأراضي وإعادة الإسكان.</li> </ul>	• تطبيق عادل لاستملاك الأراضي وإعادة الإسكان. • القيام بمسح اجتماعي واقصادي من شلّه توفير المطومات اللازمة عن الأسر والشركات. بغير ضمان تحقيق علية الإستملاكات بأقل حدّ سكن من الاضطراب والمثقة .
لقيلم بممتح اجتماعي واقتصادي من شُقُه توفير المعلومات اللازمة عن الأسر والشَّركات.	<ul> <li>القِلْم بممح اجتماعي واقصدادي من شنَّه توفير المعلومات اللازمة عن الأسر والشركة بغيرة ضمان تحقيق عملية الإستىلاكات بقال حدّ سكن من الاضطراب والمشقة .</li> </ul>	<ul> <li>القولم بمنع اجتماعي واقتصدي من شلَّه توفير المعومات اللازمة عن الأسر والشركات.</li> <li>بغية ضمان تحقيق صلية الإستدلاكات بأقل حدّ ممكن من الاضطراب والمثقة.</li> </ul>
	بغية ضمان تحقيق عملية الإستملاكات بأقل حدّ ممكن من الاضطراب والمشقة .	بغية ضمان تحقيق صلية الإستىلاكات بأقل حدّ مىكن من الاضطراب والمشقة .
خية ضمان تحقيق عملية الإستملاكات بأقل حدّ ممكن من الاضطراب والمثلقة .		
	<ul> <li>تحضير الوثائق المتعلقة بإعادة الإسكان.</li> </ul>	<ul> <li>تحضير الوثائق المتلقة بإعادة الإسكان.</li> </ul>
حضير الوثائق المتعلقة بإعادة الإسكان.		



مشروع زبادة تخلية منطقة بيروت الغرى بمياه الشرب دراسة تقير لأكر البكروالإحمادين 🏯 🛞 🌲 dar see Addressing Public استشارات العامة Consultation المكان جلسة تحديد النطاق التاريخ ندوة مع المعنيين في القطاع مجلس الانماء والاعمار 3 نيسان مد بسري بلدية مزرعة الضهر 10 نيسان مد الدامور بلدية دميت 12 نيسان 21 نيسان بلدية قرطبا مد جنة مستهلكو المياه في ضواحي بيروت الجنوبية بلدية الحدث 24 نيسان ممتهلكو المياه في مدينة بيروت 5 أيار سبتم عقد جاسات اخترى عند الطلب
 سبتم عقد مجموعة اضافته من المشاورات لنشر نقائج تقيم الأثار النيئية والاجتماعية



## مشروع زيادة تغذية منطقة بيروت الكبرى بمياه الشرب

دراسة تقييم الأثر البيئي والإجتماعي

## 1. مقدمة

قدر عدد سكان لبنان بـ 4.4 مليون في العام 2010، 46% منهم يعيشون في بيروت الكبرى وجبل لبنان. يتلقى حوالي 1.8 مليون شخصاً المياه من جعيتا عبر محطات المعالجة في ضبية، إلا ان إمدادت المياه غير كافية و غير متوازنة موسمياً. والجدير بالذكر أن بعض الأسر المعيشية تتلقى المياه من الإمدادات العامة لأقل من 3 ساعات يومياً.

من المتوقع ان يصل عدد سكان لبنان الى 6.8 مليون بحلول العام 2035. تبلغ الموارد المائية المتجددة في لبنان حوالي 600 متر مكعب/للشخص/سنوياً، بينما يبلغ خط الفقر المائي الذي وضعته الامم المتحدة 1000 متر مكعب/للشخص/سنوياً. بالتالي، هناك مخاطر عالية للنقص المزمن في المياه بحلول العام 2020.

أطلق مجلس الانماء والاعمار بالتعاون مع وزارة الطاقة والمياه ومؤسسة مياه بيروت وجبل لبنان مشروع تغذية منطقة بيروت الكبرى بمياه الشرب للتغلب على العجز الحالي وضمان الإمدادات المستدامة لتلبية الطلب على المدى القصير والمتوسط سيتّم من خلال المشروع تحسين توزيع الإمدادات، بما في ذلك الحدّ من التسّرب ونقل 50 مليون متر مكعب من المياه سنوياً من بحيرة القرعون بغية توزيعها على مستهلكي بيروت الكبرى.

تبحث وزارة الطاقة والمياه منذ عدّة سنوات عن إمكانية تخزين المياه الناتجة عن جريان المياه السطحية المفقودة سنوياً الى البحر عبر إنشاء بحيرات وبناء السدود والخزانات الكبيرة لتعزيز الإمدادات الزراعية وتلبية متطلبات بيروت الكبرى والمراكز السكانية الاخرى على المدى الطويل.

مشروع زيادة تغذية منطقة بيروت الكبرى بمياه الشرب GBWSAP

أطلق مجلس الانماء والاعمار، بالتعاون مع وزارة الطاقة والمياه ومؤسسة مياه بيروت وجبل لبنان، هذا المشروع الجديد لزيادة تغذية منطقة بيروت الكبرى بمياه الشرب GBWSAP بغية تحديد الوسائل الاكثر مستدامة بيئياً والمقبولة اجتماعياً كي تلبي الطلب على المدى الطويل. تنقسم مهام المشروع الى مرحلتين:

المرحلة الاولى

إجراء مراجعة بيئية وإجتماعية واسعة، من ضمنها تقييم أولي للاثر البيئي والاجتماعي لكافة المصادر البديلة واقتراح البديل المفضّل

المرحلة الثانية

اجراء تقييم للاثر البيئي والاجتماعي من الفئة أ، من ضمنها خطة ادارة بيئية، واذا لزم الامر، مستندات اعادة الإسكان، للبديل المفضل الموافق عليه.

سوف يتبع مشروع زيادة تغذية منطقة بيروت الكبرى بمياه الشرب GBWSAP سياسات ضمانات البنك الدولي ومتطلبات الإستشارات العامة، وذلك وفقاً لسياسة مجلس الانماء والاعمار والاجراءات الدولية الثابتة للمستشارين.

تتضمن المصادر البديلة للمياه التالى:

- 1. تحسين توزيع المياه
  - الحد من التسرّب
- 3. تخفيض غير ها من المياه غير المحتسبة
  - 4. بناء السدود

يمكن تحسين الامدادات الحالية للمياه بشكل كبير والتقليل من الخسائر نتيجة التسرّب والوصلات غير القانونية. سوف يساهم تحصيل الفواتير في تحسين استرداد التكاليف والمساعدة في تمويل عمليات خدمات المياه. في حين ان هذه التدابير ستمكّن الامدادات الحالية الإستجابة لمطالب المدى القصير والمتوسط، لا بدّ من توفير موارد اضافية للمياه لتلبية الطلبات على المدى الطويل.

ان الوسائل الأقل تكلفة لضمان امدادات جديدة ومستدامة للمياه هي الحفاظ على ما يزيد عن 160 مليون متر مكعب سنوياً من المياه السطحية العذبة التي تفيض الى البحر ، من خلال بناء سدود مثل:

سد بسري على نهر الاولي
 سد الدامور على نهر الدامور (موقعين)
 سد جنة على نهر ابراهيم

امدادات المياه المتوقعة	حجم التجميع	مساحة الخزان	الار تفاع المقتر ح	النهر	السد
0.56 مليون م <sup>3</sup> /يوم	128 مليون م <sup>3</sup>	5.9 کلم <sup>2</sup>	74 م	نهر الاولي	بسري
<b>0.2</b> مليون م <sup>3</sup> /يوم	32 مليون م <sup>3</sup>	1.2 کلم <sup>2</sup>	90 م	نهر الدامور	الدامور
0.2 مليون م <sup>3</sup> /يوم	37 مليون م <sup>3</sup>	1.0 کلم <sup>2</sup>	105 م	نهر ابراهیم	جنة

يبيّن الجدول التالي مقارنة بين المواقع الثلاثة.

الآثار البيئية والاجتماعية

أيا كان البديل المفضّل ، سوف تنتج آثار بيئية واجتماعية عن المشروع. وقد تكون الآثار سلبية او ايجابية، مؤقتة او دائمة، مباشرة او غير مباشرة.

تتمركز الأثار الايجابية حول تزويد امدادات المياه المستدامة للعامة والتحسينات التي ستنعكس على الحياة الاجتماعية، هذا بالإضافة إلى فرص النمو والتطور الاقتصادي.

وتركز الآثار السلبية الدائمة على استملاك الاراضي، والحاجة الى اعادة إسكان الاسر ونقل الاعمال التجارية. هذا الى جانب المسائل الصحية العامة التي ترافق بناء السدود إجمالاً مثل تكاثر الحشرات والمخاطر المتزايدة للغرق. وتتم مناقشة الآثار الدائمة خلال تصميم المشروع.

تنتج الآثار السلبية المؤقتة بشكل اكثر شيوعا خلال فترة البناء نتيجة نشاطات المقاول ومستخدميه. وعلى الاغلب سوف تزيد من الضجة والغبار ومشاكل ادارة السير والاضطراب الاجتماعي بين المقيمين ونزوح العمال. تتم مناقشة هذه المسائل في خطة سلامة الصحة البيئية العائدة للمقاول، اضافة الى خطة الادارة البيئية والاجتماعية للمشروع.

اخيراءً ان الآثار التشغيلية هي تلك التي سوف تنتج عن تشغيل المرافق. وقد تتضمن الضجة واهتزاز المضخات والتخلص من النفايات. وتتم مناقشة الآثار التشغيلية خلال تصميم المشر وع.

سيتم إقتراح تدابير لتخفيف، تجنّب، وادارة جميع الآثار المنتجة وسيتم التحقق من آلية الإمتثال لخطط. الادارة البيئية.

الحد من إستملاك الاراضي

إن الأثر الأكبر للمشروع هو إستملاك الأراضي. سيتم تطبيق عملية استملاك الأراضي وإعادة الإسكان وفقاً للقانون اللبناني حول نزع الملكية والاجراءات العملية للبنك الدولي OP 4.12 ، وسيعتمد التطبيق الاكثر صرامة في حال وجود ثغرات بين الإجراءين.

سوف يقوم الاستشاري ، قبل تحديد البديل المفضل بشكل نهائي، بإعداد وثيقة الإطار السياسي لا عادة الإسكا RPF التي سوف تتضمن مقارنة مفصلة بين التشريع اللبناني ومتطلبات سياسة البنك الدولي، وتحديد إجراءات إعادة الإسكان التي سوف تتبعها عملية إستملاك الاراضي المتعلقة بالمشروع.

ما ان يتم الاتفاق على البديل المفضل وتحديد مدى إستملاك الاراضي وإعادة الإسكان، سيقوم الاستشاري بمسح اجتماعي واقتصادي من شأنه توفير المعلومات اللازمة عن الأسر والشركات بغية ضمان تحقيق عملية الإستملاكات باقل حد ممكن من الاضطراب والمشقة.