

Republic of Lebanon - Council for Development and Reconstruction

Road and Employment Project (REP)

Environmental and Social Management Plan (ESMP)Report Final

LOT 2: Caza of Zahle

September 2020





Table of Contents

\boldsymbol{L}	ist of T	Tables	4
L	ist of F	igures	5
\boldsymbol{A}	bbrevio	ations and Acronyms	6
\boldsymbol{E}	XECU	TIVE SUMMARY	<i>7</i>
ی	ے تنفیذ؛	ملخص	14
•		oduction	
	1.1	Project Background	
	1.2	Project Rationale	
	1.3	Report Objectives	
	1.4	Methodology	
	1.4.1		
	1.4.2	Methodlogy for Stakeholders Engagement	24
2.	Exis	sting Policies, Legal and Administrative Framework	26
	2.1	Applicable Legal and Regulatory Framework	
	2.2	Institutional Framework	
	2.3	Environmental Standards	
	2.4	World Bank Policies and Guidelines	
	2.4.1		
	2.4.2		
	2.4.3	J	
	2.4.4		
	2.5	Gap Analysis	34
	2.6	International treaties and conventions	36
3.	Des	cription of the Proposed Project	38
	3.1	Roads Location and Classification	40
	3.1.1	Zahle R3a (Zebdol – Makse – Kab Elias)	
	3.1.2	· · · · · · · · · · · · · · · · · · ·	
	3.1.3	Zahle R3c (Talabaya – Chtaura – Jditah – Makse – Chouberkie Tabet)	40
	3.2	Project Activities	
	3.2.1		
	3.2.2 3.2.3		
	3.3	Contractor's Equipment and Materials	
		• •	
	3.4	Site Rehabilitation Staffing	
1	3.5	Site Facilities & Infrastructure	
4.		cription of the Environment and Social Context	
	4.1	Physical Environment	
	4.1.1 4.1.2	1 0 1 7	
	T.J.4	/ UVIVET	

7. En	vironmental and Social Management and Monitoring Plan	107
6.4	Social Mitigation Measures during Operation	106
6.3	Social Mitigation Measures during Rehabilitation	103
6.2.	6 Public and Workers Health and Safety	103
6.2.		
6.2.		
6.2.		
6.2. 6.2.		
6.2	Mitigation Measures during Operation	
	•	
6.1. 6.1.	1	
6.1. 6.1.		
6.1.	e	
6.1.	J	
6.1.	3 Acoustic Environment	95
	2 Air Quality	
6.1.		
6.1	Mitigation Measures during Rehabilitation	
	tigation of Environmental and Social Impacts	
5.6	Summary of Potential Social Impacts	
5.4. 5.5	1 Potential Negative Environmental Impacts	
5.4	Potential Negative Impacts during Operation	
5.3.	•	
5.3.	· • • •	
5.3	Potential Positive Impacts during Operation	86
5.2.	· · · · · · · · · · · · · · · · · · ·	
5.2.		75
5.2	Potential Negative Impacts during Rehabilitation	75
5.1.		
5.1	Positive Impacts during Rehabilitation	
5. Por	tential Environmental and Social Impacts	74
4.3.		
4.3.	· · · · · · · · · · · · · · · · · · ·	
4.3 4.3.	Socio-Economic Condition	
	•	
4.2.		
•	Cultivated trees	
4.2.	3 Results Agriculture areas	
4.2. 4.2.		
4.2.	•	
4.2	Biological Environment and Land use/Land Cover	
4.1.		
4.1.		
4.1.	, , ,	

7.1 Institutional Setup and Capacity Building	107
7.1.1 Training	108
7.2 Mitigation Plans	108
7.2.1 Environmental and Social Mitigation Plans	
7.3 Monitoring Plan	126
7.3.1 Monitoring Plan Implementation	126
7.3.2 Documentation and Reporting.	
7.3.3 Guidelines for Health and Safety Plan during Rehabilitation	
8. Consultation, Disclosure and GRM	
8.1 Public Consultation	133
8.2 . Grievance Redress Mechanism (GRM)	136
8.2.1 GRM for Surrounding Communities	
8.2.2 GRM for Workers	
9. Conclusion	140
References	142
Annexes	144
Annex 1: Figures and Tables Related to Chapter 4	144
Annex 2: Assessment Methodology	177
Annex 3: Road signs, markings, lights, and barricades to be used du	ring rehabilitation
works	_
Annex 4: Code of Conduct	185
Annex 5: Public Consultation Notes, Presentation, Invitation Letter	s and Attendance
	*
Sheets	
Annex 6: Complaint Register Form	200
Annex 7: Archaeological Chance Find Procedures	201

List of Tables

Table 2-1 National Applicable Legal Framework	27
Table 2-2 National Institutions in relation to REP project	
Table 2-3 The allowable contaminants concentration for wastewater when discharg	
different bodies	
Table 2-4 Maximum allowable limits for outdoor air pollutants	
Table 2-5 Sound pressure limits according to MoE Decision 52/1, 1996	
Table 2-6 Noise exposure limits	
Table 2-7 Lebanese noise guidelines for different zones (MoE 52/1, 1996)	
Table 2-8 Comparison of ambient air quality standards between Lebanese and WB sta	
Tuble 2 o Comparison of amoient an quanty standards between Lebanese and WB sta	
Table 2-9 Comparison of allowable noise level standards between Lebanese an	
standards	
Table 2-10 Comparison of allowable wastewater discharge levels standards be	
Lebanese and WB standards	
Table 2-11 International Treaties and Conventions in relation to REP.	
Table 2-12 Labors conventions	
Table 3-1 Roads to be rehabilitated within Zahle Caza	
Table 3-2 American Association of State Highway and Transportation Officials (AAS)	
Road Classification	
Table 3-3 Legend for work station activities	
Table 3-4 Existing road condition survey – Zahle R3a	
Table 3-5 Existing road condition survey – Zahle R3b section 1	
Table 3-6 Existing road condition survey – Zahle R3b section 1	
Table 3-7 Existing road condition survey – Zahle R3c Section 2	
Table 3-8 Existing road condition survey – Zahle R3c Section 2	
Table 3-9 Existing road condition survey – Zahle R3c Section 2	
Table 3-10 Existing road condition survey – Zahle R3c Section 4	
Table 3-11 Contractor's Equipment to be used	
Table 3-12 Quantities of main materials to be used during the whole period	
rehabilitation works	
Table 4-1 Mean sea elevations of Zahle Roads (R3a, R3b, and R3c)	
Table 4-2 Geological outcrops exposed along Zahle R3a	
Table 4-3 Legend of the hydrogeology maps shown in Figure G, Figure H, Figure I in	
1	55
Table 4-4 Ambient air quality in μg/m³ for Zahle R3a and R3c (roads fall in cells	
and 4) – refer to Figure 4-1	
Table 4-5 Ambient air quality in $\mu g/m^3$ for Zahle R3b (road falls in cells 1 and 2) – 1	
Figure 4-2	
Table 4-6 Key Habitats encountered along Zahle R3a. Refer to Figure P (in Annex 1	
Table 4-7 Key Habitats encountered along Zahle R3c (refer to Figure R and Figu	
Annex 1).	
Table 4-8 Relevant sensitive receptors encountered along and near Zahle Road 3a alig	-
Table 4-9 Relevant sensitive receptors encountered along and near Zahle Road 3b alig	gnmen 70
	/()

Table 4-10 Relevant sensitive receptors encountered along and near Z alignment	
Table 5-1 Emission factors for construction equipment (Ahn, Pan, et.al, 2010)	
Table 5-2 Sources of acoustic pollution during road operation	
Table 5-3 Summary of potential negative environmental impacts during reha	
Table 5-4 Summary of potential negative environmental impacts during open	
Table 5-5 Summary of positive environmental impacts during operation	
Table 5-6 Summary of potential positive and negative social impacts during	
Table 5-7 Summary of potential positive social impacts during operation	
Table 7-1 Environmental Management Plan in Rehabilitation Phase	
Table 7-2 Environmental Management Plan in Operation Phase	
Table 7-3 Key performance indicators for the monitoring plan	
Table 7-4 Environmental Monitoring Plan in Rehabilitation Phase	
Table 7-5 Environmental Monitoring Plan in Operation Phase	
Table 8-1 List of Contacted Local NGOs	
Table 8-2: Consulted International NGOs and their Activities	
List of Figures	
Figure 1-1 Lot 1 – Roads Key Plan Drawing (Zahle roads)	25
Figure 3-1 Classification of road segments among Zahle roads	
Figure 3-2 Work stations with road rehabilitation activities along Zahle R3a	and Zahle R3
alignments	
Figure 3-3 Work stations along with road rehabilitation activities along	ng Zahle R3t
alignments	46
Figure 4-1 Ambient Air quality cells for Zahle R3a and R3c (spatial resolu	tion of 5km) -
values shown in Table 4-4	57
Figure 4-2 Ambient Air quality cells for Zahle R3b (spatial resolution of	5km) – values
shown in Table 4-5	58
Figure 4-3 Cultivated trees bordering Zahle 3a	62
Figure 4-4 Commercial and residential units adjacent to Zahle R3a	62
Figure 4-5 Residential units bordering Zahle R3b	63
Figure 4-6 Agricultural lands surrounding Zahle R3b	
Figure 4-7 Community services and residential areas on Zahle R3c section 1	
Figure 4-8 Small segment of a wooded land on Zahle R3c section 2	65
Figure 4-9 Beirut-Damascus International road Zahle R3c section 2	
Figure 4-10 Agricultural lands on Zahle R3c section 3	
Figure 4-11 Industrial area on Zahle R3c section 3	
Figure 4-12 Residential areas and retail shops on Zahle R3c section 4	
Figure 4-13 Anjar Citadelle on the right and agricultural lands on the left	
Figure 7-1 Institutional setup	
Figure 8-1 Schematic illustration of the GRM	

Dar Al Handasah Nazih Taleb & Partners

Abbreviations and Acronyms

ATC Automatic Traffic Count

CDR Council for Development and Reconstruction

CoC Code of Conduct CoM Council of Ministers

DLIPS Department of Labour Inspection, Prevention and Safety

EHS Environment Health and Safety

ESMP Environmental and Social Management Plan

EIA Environmental Impact Assessment EMoP Environmental Monitoring Plan

ESMF Environmental and Social Management Framework

EU European Union

GBV Gender Based Violence
GDP Gross Domestic Product
GOL Government of Lebanon
GRM Grievance Redress Mechanism
IFC International Finance Cooperation

IUCN International Union for Conservation of Nature and Natural Resources

ILO International Labour Organization
LULC Land Use Land Cover Map
MoA Ministry of Agriculture
MOE Ministry of Environment

MoIM Ministry of Interior and Municipalities

MoL Ministry of Labour

MOPH Ministry of Public Health

MOPWT Ministry of Public Works and Transportation

MoSA Ministry of Social Affairs

NGOs Non-Governmental Organizations

OP Operational Plan

OHS Occupational Health and Safety

PAPs Project Affected Persons

PAs Protected Areas

PHS Public Health and Safety
PIU Project Implementation Unit

PM Particulate Matter

REP Roads and Employment Project

SAP Safeguards Action Plan

SEA Sexual Exploitation and Abuse

SH Sexual Harassment

UNESCO United Nations Educational, Scientific and Cultural Organization

WB World Bank
WBG World Bank Group
WEF World Economic Forum
WWTP Waste Water Treatment Plant

EXECUTIVE SUMMARY

Introduction

Lebanon Roads and Employment Project (REP), funded by the World Bank (WB), aims to improve the road conditions and traffic safety by rehabilitation of road networks in Lebanon, especially in rural lagging regions, and to create job opportunities for displaced Syrians and Lebanese citizens through the labor-intensive works of rehabilitation.

The project works will be executed on the main road network which is under the jurisdiction of the Ministry of Public Works and Transportation (MoPWT). In this context, the Lebanese Council for Development and Reconstruction (CDR) will implement Lebanon REP on behalf of the government/MoPWT.

Considering that the anticipated civil works will result in environmental and social impacts, an Environmental and Social Management Plan (ESMP) shall be prepared under the requirements of OP4.01 that classifies the project as Category B to limit potential implications. Accordingly, Dar Al Handasah Nazih Taleb & Partners developed in this report a specific ESMP for Zahle Caza.

The objective of the ESMP is to identify and assess the potential environmental and social impacts of REP and consult relevant stakeholders to prepare a management plan that includes mitigation measures for the expected social and environmental risks and a monitoring plan, as well as to define responsibilities in the operationalization of the ESMP.

Project Description

The project covers classified roads in 25 Cazas throughout Lebanon with an expected total length of 835 km. Three of the proposed roads fall in Zahle Caza.

This ESMP is specific to three selected roads for rehabilitation in Zahle with a total length of 26.05 km:

<u>Zahle R3a (Zebdol – Makse – Kab Elias):</u> Zahle R3a consists of a single alignment that has a total length of 4.5 km. It starts at Zebdol, passes through Makse and ends in Kab Elias

<u>Zahle R3b (Anjar – Mejdel-Anjar):</u> Zahle R3b consists of two sections, intersecting at Anjar that have a combined length of 5.55 km.

- Section 1 is a short segment within Anjar.
- Section 2 starts at Anjar and ends at Mejdel-Anjar

<u>Zahle R3c (Talabaya – Chtaura – Jditah – Makse – Chouberkie Tabet):</u> Zahle R3c consists of four sections that have a combined length of 16.0 km.

- Section 1 starts at Talabaya and ends at Chtaura (at 902 m).
- Section 2 starts at Chtaura passes through Jditah, and ends in Makse
- Section 3 starts at Chouberkie Tabet and ends in Jditah
- Section 4 is located in Talabaya.

Road upgrading activities are limited to maintenance, minor construction, as well as to traffic management and regulation. In the case of Zahle Caza, rehabilitation activities to be performed vary between Zahle R3a, Zahle R3b; and Zahle R3c depending on the current state of each surveyed road. In summary, activities to be performed in Zahle Caza include pavement works (complete reconstruction when needed and milling and overlay for roads that are in better condition); improvement and installation of drainage facilities, construction of retaining walls installation of safety barriers, marking and signing, and fixing of lighting poles. Rehabilitation works will involve 159 workers and require a total of 18 months.

Legal Framework

This ESMP was conducted in accordance with the World Bank safeguards and the Lebanese laws and regulations namely Law No. 444 (2002) about Environmental Protection.

Two World Bank safeguards policies apply to Lebanon Roads and Employment Project: OP 4.01 Environmental Assessment and OP 4.12 Involuntary Resettlement. Given that the planned project will mainly focus on the rehabilitation of roads, the work in these areas will be done under OP 4.01.

OP 4.12 was triggered by this project, however, in the case of Zahle and in accordance with sitespecific plans, no involuntary resettlement or land acquisition will take place. In other words, there will be no displaced persons by the project activities (this includes locals and Syrian refugees).

Finally, despite that OP 4.11 was not triggered by this project, in the case of Zahle, Anjar Citadelle is located directly on the border of Zahle R3b section 2, thus, the ESMP provides measures in accordance with the Lebanese regulations and the World Bank Guidelines - OP 4.11 to avoid potential impacts on physical cultural resources. The Contractor must follow the indicated steps in the Archeological Chance Finds Procedure (particularly, whenever new archaeological remains, antiquity, or any other object of cultural or archaeological importance are encountered during rehabilitation).

Consultation

Consulting with the main stakeholders and ensuring they agree on sensitive issues improves the chances that the project will not be subject to last-minute disputes.

This ESMP was publicly consulted where a public participation meeting was arranged for Zahle Caza. The public participation meeting was held at the Union of Municipalities of Middle Bekaa on Wednesday February 26, 2020. The number of attendees was 19 of which five were women. Attendees were informed about the project design, activities, objectives, the identified natural, economic, and social resources of importance in the area, the project's possible environmental and social risks, the planned mitigation measures and Grievance Redress Mechanism (GRM).

During the meeting, attendees were first worried about the monitoring process of rehabilitation works. In this context, the consultant and CDR representative explained the monitoring process for this project and highlighted the role of municipalities and local communities in monitoring the process of work during rehabilitation. Further, the CDR explained that this ESMP includes a GRM to ensure the management of any project-related complaints. This GRM was communicated to the attendees.

The second main concern was the coordination with relevant authorities, especially with respect to public works (i.e. wastewater and water infrastructure, etc.). The head of municipalities were worried whether there would be coordination among ministries and infrastructural institutions before the project implementation to avoid re-excavations of roads and further disturbances and pressures. In this context, the public was informed that CDR will ensure that a full coordination among municipalities and authorities prior to project execution.

A side meeting with the female attendees (five women) was held to further understand their concerns. Women were mainly worried about the employment issue. According to them, workers must be hired from the surrounding local communities with a preference for Lebanese workers. In this context, the consultant explained that the ESMP will recommend the contractor to conduct to hire local labors, with a fair allocation between Lebanese and Syrians, during the rehabilitation phase. Further, they were worried about the type of activities and obstruction of roads (namely when roads are close to schools). It was thus explained that the Contractor will communicate with the concerned municipalities and disseminate the project work schedule prior to the commencement of works. Further, the rehabilitation works should not be performed during peak traffic hours or during holidays. It is also suggested to perform works at night to ensure that access to surrounding shops, residential entities and schools is not hindered. Finally, potential complaints from work activities can be sent to CDR in the context of the project GRM mechanism.

As for NGOs Consultation, this ESMP has targeted them according to their position in Lebanon. They consist of two levels as follows: (1) Local: they are specific to each Caza. Their mission is to address different concerns and issues among the local society including social, economic, gender equality, environment, poverty, women empowerment, etc. and (2) International: they are covering the whole country and their consultation will be applied to all the ESMPs of the REP. When the crisis in Syria erupted in early 2011, numerous International NGOs responded to the humanitarian crisis and worked directly with the Syrian in Lebanon by providing aid and responding to their critical situation.

Invited local NGOs include Himaya, Kafa, and Lost, all of which cover the Zahle area. As for international NGOs, ACTED, ANERA, and DRC were invited. Out of all invited NGOs only Himaya and ANERA attended the consultation meeting. During the meeting, they suggested to offer guidelines and training for workers once the implementation of the project starts. In this context, the consultant suggested that they communicate with CDR in this respect.

Baseline Assessment

The environmental and social assessment recorded the existing conditions within the project area including physical, biological, and socioeconomic conditions prior the project implementation and operation. Baseline data and field surveys were conducted to describe the status of the following environmental receptors: air quality, water quality, soil quality, geological conditions, climate and meteorology, natural habitats and biodiversity, land-use/land-cover, acoustic environment, cultural resources, and socio-economic conditions (employment opportunities, labor influx, social tensions, labor induced Sexual Exploitation and Abuse (SEA) Sexual Harassment (SH), occupational health and safety).

The geology of the studied roads was investigated for outcropping formations, subsurface stratigraphy, structure (faults, folds, seismic, etc.), hydrogeology (groundwater and sea water intrusions) and hydrology (surface water). The roads in Zahle Caza mostly fall on Quaternary, Cretaceous, and Jurassic geological time periods. The Assessments showed that part of the Zahle roads fall on karstic formation that has high permeability and transmissivity and other segments of the roads fall on semi aquiferous formations that have high porosity and weak transmissivity. In other words, accidental discharge of wastewater or solid waste can easily infiltrate the subsurface. Additionally, Zahle R3a, R3b and R3c are considered to be highly sensitive due to the surrounding extensive winter drainage channels that discharge into the downstream "Litani" river, and the surrounding springs such as Chtaura, Ain el Barake, and Anjar that are in close proximity of the road alignments. Therefore, discharge of road rehabilitation waste will significantly impact these highly sensitive loactions.

Air quality is also an essential component in assessing social wellbeing and health status of a community. The study relied on UNDP/MoE project "Air quality assessment in an East Mediterranean country: the case of Lebanon" and showed that the levels of CO, SO₂, O₃, NO₂, and PM₁₀ are within the national limit values (Decision 52/1 dated 1996) confirming that the studied area for the three roads do not include major air polluting activities.

Regarding natural habitats and biodiversity, given the nature of the project, the direct influence area concerns existing roads. Consequently, a rapid biological assessment has been carried out to draw the ecological profile of the adjacent areas to the concerned roads. The field investigation did not aim for an exhaustive inventory of the biodiversity of the project area but a general overview of present species (mainly flora) and habitats. The assessment showed that Zahle roads are mainly bordered by agricultural and residential/commercial areas. The criticality of Zahle R3a, R3b and R3c is linked to the presence of extensive winter drainage channels that discharge into the downstream "Litani" river, and of surrounding springs that are in close proximity.

Finally, a socio-economic survey was conducted in the project area to map the demographic, social, and economic baseline conditions at the level of Zahle Caza. A set of social indicators were investigated including Zahle's demographic profile (age and gender distribution), employment and livelihood, the availability of public and private education and health institutions, the global level of education (educational attainment) and standards of public health, access to public utility and community services, land use patterns, archeology and cultural heritage, and impacts of the Syrian crisis. The assessment allowed drawing conclusions regarding the project's potential impacts on the socioeconomic conditions of the study area. In specific, the road segments between stations [1+600 - 3+400] of Zahle R3a, [2+050 - 3+898] of Zahle R3c section 1, [0+500 - 2+500] (Chtaura - Zahle highway followed by Beirut-Damascus International road) and [2+500 - 6+000] of Zahle R3c section 2 and Zahle R3c section 4 (Zahle - Chtaura highway) are surrounded by residential agglomerations, retail shops and other nearby sensitive receptors (schools and places of worship) at a distance of less than 10 m. Additionally, several roads in Zahle Caza are bordered by agricultural areas such as Zahle R3b section 1, R3c section 3, the road segments between stations [0+000-1+600] of Zahle R3b section 2 and [0+000-1+600]1+600] and [3+400 - +4+615] of Zahle R3a and the first segment of Zahle R3c section 1. Finally, the archeological site, Anjar Citadelle, is located directly on the border of Zahle R3b section 2 between stations [0+000-1+600].

Impacts Evaluation

The purpose of this section is to identify and quantify all potential impacts, both adverse and beneficial, of the project on the existing environment during both rehabilitation and operational phases. The assessment studied the impacts of the proposed project on air quality, water quality, soil quality, acoustic environment, visual intrusion, land-use/land- cover and socio-economic impacts.

Regarding the operation phase, the assessment entails the "Defects Liability Period' during which the Contractor is responsible for maintenance activities.

Given that the project aims to upgrade existing roads, the environmental impacts are expected to include dust raised during rehabilitation, increase in noise pollution derived from rehabilitation machinery, degradation of water quality, disruption to traffic movement and consequently tourism particulary for Zahle R3b section 2, potential damage to existing utilities, and disturbance of local biodiversity including agricultural lands. During the rehabilitation phase, impacts on air and water quality have been evaluated as direct and irreversible. The rehabilitation phase requires the use of many heavy machinery and equipment which are usually associated with impacts on air quality. Dust and odor emissions are expected to be high during this phase. Moreover, potential impacts on water quality from rehabilitation activities are aligned with accidental spillages and contaminated storm water runoff.

Finally, in addition to the expected temporary disturbance of the natural ecosystems (noise pollution and potential soil and water contamination), direct destruction of vegetation and population might occur in cases of extreme dust exposure and if waste (excavated materials) was discharged directly into the roadside shrub-lands and riparian ecosystems. The concerned roads generally involve paths that are already under anthropogenic influences, the potential impacts of the project on the local biodiversity are expected to be limited to (a) potential illegal dumping and discharge of wastes into drainage channels and the surrounding springs such as Chtaura, Ain el Barake, and Anjar that are in close proximity of the road alignments (if the contractor did not follow the set waste management plan) and (b) dust accumulation on nearby vegetation and agricultural lands. Though, it is important to mention that rehabilitation works will be temporary and once the road is sealed and rehabilitated as needed, the impacts of vehicle-generated dust from unpaved roads will be reduced.

Potential social risks related to the project include (1) labor influx (in case the Contractor doesn't recruit labor from the surrounding community) and potential risk of labor induced SH towards female workers and SEA towards women in the surrounding community; (2) Potential risk of child labor; (3) Poor labor conditions; (4) Dissatisfaction with job allocation that may lead to social tensions; (5) Risk of under-participation or underemployment of women; (6) Nuisance and traffic disturbance; and (7) Temporary obstruction of access routes to sensitive receptors which is expected to be high specifically for Zahle R3a, Zahle R3b section 2 Zahle R3c section 1, R3c section 2 and R3c section 4 that are mostly populated and surrounded by sensitive receptors such as schools and places of worship. Further, excavation, movement, or disturbance of soils during the rehabilitation works have the potential to impact archaeological materials, if present within the project area (possibly near Anjar citadel, an area of moderate to high archaeological potential)).

Whereas, the potential positive impacts of the project are to create direct and indirect short-term jobs for Lebanese and Syrians living in the surrounding community and enhance the economic development and livelihood opportunities.

Once roads are rehabilitated, the project is expected to improve drainage systems (less runoff water), road safety conditions, reduce traffic congestion, and ultimately enhance livelihood opportunities. On the other hand, the main expected environmental impacts on water and soil could result in from maintenance activities during the "**Defects Liability Period'** (during which the Contractor is responsible for maintenance activities), if activities were not managed properly.

Development of the ESMP

An ESMP is essential to ensure that the identified impacts are maintained within the allowable levels, unanticipated impacts are mitigated at an early stage, and the expected project benefits are realized. Thus, to mitigate the identified impacts/risks, the prepared ESMP for roads in Zahle Caza was prepared before initiating any civil works. The aim of this ESMP is to assist in the systematic and prompt recognition of problems, encouraging effective actions to correct them and ultimately achieve the goal of good environmental and social performance. A sound understanding of environmental priorities and policies, properly managing the project, acknowledging the regulatory requirements and keeping updated operational information are fundamental to ensure the effective and satisfactory environmental performance.

A proper management plan was provided for specific concerns regarding the roads in Zahle, as shown in the conducted environmental and social assessment. The plan includes measures and equipment to control exhaust emissions, dust and odor emissions, and soil manipulation activities during the rehabilitation phase. Moreover, proper measures and guidelines on the control of accidental spills of construction material were provided to prevent soil contamination. Any accidental spillage of wastewater onto open ground can easily infiltrate the karstic limestone and is highly likely to pollute water present in the subsurface. Moreover, any discharge of wastewater into the winter channels will mainly lead to adverse impacts to the downstream "Litani River".

Despite that rehabilitation works (1) will not require deep excavation, (2) are limited to the public domain of the road, and (3) will not enter the premises of Anjar Citadel (Zahle R3b section 2 between stations [0+000 – 1+600]), this ESMP provides procedures to be followed by the Contractor whenever new archaeological remains are encountered to ensure the protection of cultural heritage. A chance-find procedure was developed to address the possibility of archaeological deposits becoming exposed during ground altering activities within the project area and to provide protocols to follow in the case of a chance archaeological find to ensure that discoveries are documented and protected as required. It is recommended that due to the moderate to high archaeological potential of the area (near Anjar citadel), all on site personnel and contractors be informed of the Archaeological Chance Find Procedure and have access to a copy while on site. This includes a close coordination between the Contractor and the Directorate General of Antiquities if needed for Zahle R3b.

Regarding biodiversity, recommendations are provided to guide the project Contractor in reducing the negative impacts on natural habitats and biodiversity. Mitigation actions suggested in this ESMP include recommendations regarding rehabilitation work and solid waste management in order to avoid degrading the sites or disturbing the local fauna. Although the concerned roads are mainly under anthropogenic influences, Contractors must be careful during the rehabilitation work so that the direct impacts (direct destruction) on ecosystems and associated fauna would be minimal. Waste management plan must be adopted to avoid soil and water contamination that could have irreversible impacts on biodiversity. In other words,

Geoflint s.a.r.l, Lebanon - S-12 -

rehabilitation debris should not be dumped into the natural habitat (e.g. springs and water channels encountered in Zahle Caza along the studied roads).

The social risks of this project can be mitigated through periodic monitoring of labor conditions, specific required clauses within contracts that aim to protect workers, and the Code of Conduct (CoC) for Gender Based Violence (GBV) issues. This ESMP guides the Contractor (1) to preferably hire local workers or ensure a fair distribution between Lebanese and Syrian, (2) not to hire individuals below the legal working age in accordance with the labor law of Lebanon, and (3) to ensure proper compliance and implementation of the CoC. Similarly, close coordination with the affected municipalities is recommended in relation to road obstruction issues. In addition, a robust GRM must be clearly communicated to all project-affected persons before and during project implementation.

Further, the ESMP generated key project indicators to monitor project implementation success. It is designed to guarantee effectiveness in the measurement of major project outcomes and outputs based on measurable indicators. The risk of environmental and social impacts can be monitored (e.g. monitoring of solid waste disposal and wastewater discharge, monitoring of underage labor, and monitoring of worker behaviors during the rehabilitation work.). Project monitoring will be undertaken by the implementing agency (CDR) to ensure the project is being implemented in line with the proposed objectives and is on track to achieve expected results. Project progress reports will be prepared by CDR and submitted to the WB for review.

Finally, a multi-layer GRM was established for the concerned roads in Zahle Caza. Procedures of GRM were explained during consulatation session. It will ensure that any complaint is identified and handled properly and within specified timeline. This includes anonymous complaints.

Conclusion

Assessments showed that the proposed project has potential implications, both adverse and beneficial, on the concerned environmental and social issues. In this context, the Contractor shall be committed to putting in place several measures to mitigate the negative environmental, safety, health, and social impacts associated with the development cycle of the project, adhering to WB social and environmental standards and policies.

ملخص تنفيذي

مقدمة

يهدف مشروع الطرق والعمالة في لبنان الممول من البنك الدولي إلى تحسين أحوال الطرق والسلامة المرورية من خلال إعادة تأهيل شبكة الطرق في لبنان، وخاصة في المناطق الريفية النائية، كما ويهدف إلى خلق فرص عمل للمواطنين اللبنانيين والنازحين السوريين من خلال مشاركة العمالة في أعمال إعادة التأهيل.

سيتم تنفيذ أعمال المشروع ضمن شبكة الطرق الرئيسية الخاضعة لسلطة وزارة الأشغال العامة والنقل. في هذا السياق، سينفّذ مجلس الإنماء والإعمار المشروع بالنيابة عن الحكومة / وزارة الأشغال العام والنقل.

تجدر الإشارة إلى أن الأعمال المتوقعة قد تؤدي إلى آثار بيئية واجتماعية سلبية مرافقة لأعمال التنفيذ، وعليه وجب إعداد خطة إدارة بيئية واجتماعية وفقًا لمتطلبات سياسة العمليات في البنك الدولي رقم (OP4.01)، والتي تصنف المشروع على أنه الفئة B وذلك من أجل الحد من التداعيات الممكن حدوثها وتخفيف الأثار السلبية وتطوير الأثار الإيجابية. وبناءً على ذلك، طورت شركة دار الهندسة نزيه طالب وشركاه في هذا التقرير خطة إدارة بيئية واجتماعية مخصصة لتأهيل الطرقات ضمن قضاء زحلة.

إن الهدف من خطة الإدارة البيئية والاجتماعية هو تحديد وتقييم التأثيرات البيئية والاجتماعية المحتملة للمشروع والتباحث مع الأطراف المعنيين لإعداد خطة إدارة تتضمن تدابير وسبل التخفيف من المخاطر الاجتماعية والبيئية المتوقعة، كما وتطوير خطة رصد ومراقبة، بالإضافة إلى تحديد المسؤوليات في تفعيل خطة الإدارة البيئية والاجتماعية.

وصف المشروع

يشمل المشروع الطرق المصنفة في ٢٥ قضاء في جميع أنحاء لبنان بطول إجمالي يصل إلى حوالي ٨٣٥ كم تقريباً، بحيث يوجد طريقين مقترحة في قضاء زحلة.

تم تطوير خطة الإدارة البيئية والاجتماعية مخصصة لأعمال التأهيل ضمن هذه الطريق في قضاء زحلة بطول إجمالي يصل إلى حوالي ٢٦،٠٥ كم تقربيا، مقسمة على الشكل التالي:

- طريق زحلة المسمى (R3a) زبدول مكسة قب الياس: بحيث يمتد طريق واحد بطول إجمالي يبلغ ٤٠٥ كم تقريباً. إن الطريق يبدأ عند زبدول ويمر عبر مكسة وينتهي في قب الياس.
- طريق زحلة المسمى (R3b) عنجر مجدل عنجر: بحيث يمتد الطريق بطول إجمالي يبلغ ٥,٥٥ كم، وهو عبارة عن قسمين يتقطعا في عنجر.
 - القسم الأول هو قسم قصير ضمن عنجر.
 - القسم الثاني يبدأ في عنجر وينتهي في الجدل-عنجر.
- طريق زحلة المسمى (R3c) تعلبايا شتورة جديتا مكسة شبرقية تابت: بحيث يمتد الطريق بطول إجمالي يبلغ ١٦ كم، وهو عبارة عن أربعة أقسام.
 - القسم الأول يبدأ في تعلبيا وينتهي في شتورة (٩٠٢م).
 - القسم الثاني يبدأ في شتورة ويمر عبر جديتا وينتهي في مكسة.
 - القسم الثالث يبدأ في شبر قية تابت وينتهى في جديتا.
 - القسم الرابع متواجد في تعلبايا.

تقتصر أعمال تطوير الطرق على الصيانة وبعض أعمال الإنشاء البسيطة، وكذلك على إدارة وتنظيم حركة المرور. في قضاء زحلة، تتنوع أنشطة إعادة التأهيل بين طريق زحلة المسمى R3a وطريق زحلة المسمى R4b وطريق زحلة المسمى نظراً لحالة الحالية للطرق التي تم مسحها.

لذلك فإن الأنشطة التي يتعين القيام بها في قضاء زحلة تشمل أعمال الرصف الإسفلتي (على مثال رصف كامل الطريق عند الحاجة وإزالت الأسفلت القديم) ؛ أعمال الإنارة (إعادة تأهيل أعمدة الإضاءة وتوفير أعمدة جديدة عند الحاجة)، وتحسين وتركيب مجاري الصرف الصحي، وبناء الجدران الدعم، وتركيب حواجز الأمان، ووضع العلامات وإشارة المرور. سوف توفر أعمال إعادة التأهيل فرص عمل لحوالي ١٥٩ عاملاً وسوف تتطلب جوالي ١٨ شهراً لإنهاء الأعمال.

الإطر القانونية

سوف يتم تنفيذ خطة الإدارة البيئية والاجتماعية وفقًا لسياسات البنك الدولي وبحسب القوانين والأنظمة اللبنانية ، ولا سيما القانون رقم ٢٠٠٢/٤٤٤ (قانون حماية البيئة).

إن مشروع الطرق والعمالة في لبنان يتبع سياستان وقائيتان من سياسات البنك الدولي هما سياسة التقييم البيئي رقم (OP (4.12) وسياسة إعادة التوطين القسري (غير الطوعي) رقم (OP 4.12). وحيث أن المشروع المنوي إنشائه يركز بشكل رئيسي على إعادة تأهيل الطرق موجودة سابقاً، فإنه سوف يتم العمل في إتباع سياسة العمليات المرتبطة بالتقييم البيئي رقم (OP 4.01).

وفقاً لمكونات مشروع التأهيل في قضاء زحلة فإنه لن تتم إعادة التوطين القسري أو إستملاك أراضي. وعليه، فلن يكون هناك أي نازحين و/أو مهجرين بسبب أنشطة المشروع (وهذا يشمل السكان المحليين واللا جئيين السوريين) مما لا يتطلب تطبيق سياسة إعادة التوطين القسري (غير الطوعي) رقم (OP 4.12).

إجتماعات المشاركة العامة

إن الهدف الرئيسي للتشاور مع أصحاب العلاقة المعنيين هو التأكد من مدى موافقتهم على القضايا الحساسة لأجل تحسين فرص عدم تعرض للمشروع وخلق نزاعات تؤدي لتوقفة و/او إلغائه.

تمت المناقشة والتباحث في خطة الإدارة البيئية والاجتماعية بشكل علني مع المعنبين بحيث تم ترتيب اجتماع للمشاركة العامة في قضاء زحلة. وعقد اجتماع المشاركة العامة في اتحاد بلديات البقاع الأوسط يوم الأربعاء ٢٦ شباط ٢٠٢٠. وبلغ عدد الحاضرين ١٩ منهم خمس نساء. تم إطلاع الحضور على تصاميم المشروع وأنشطته وأهدافه والموارد الطبيعية والاقتصادية والاجتماعية المحددة ذات الأهمية في المنطقة ، والمخاطر البيئية والاجتماعية المحتملة للمشروع ، وتدابير التخفيف المخطط لها وآلية معالجة المظالم (GRM).

خلال الاجتماع ، كان الحضور قلقًا بشكل رئيسي بشأن عملية مراقبة أعمال إعادة التأهيل. في هذا السياق ، شرح ممثل الشركة الإستشارية وممثل مجلس الإنماء والإعمار عملية المراقبة لهذا المشروع وسلطوا الضوء على دور البلديات والمجتمعات المحلية في مراقبة سير العمل أثناء إعادة التأهيل. كما وتم وأوضح ممثل مجلس الإنماء والإعمار أن خطة الإدارة البيئية والاجتماعية هذه تتضمن آلية معالجة المظالم لضمان إدارة أي شكاوى متعلقة بالمشروع وتم إبلاغهم عن الآلية المتبعة.

كما وأبدى الحضور إهتماما حوا كيفية التنسيق مع السلطات ذات الصلة، لا سيما فيما يتعلق بالأشغال العامة (مثل البنية التحتية للمياه العادمة والمياه ، إلخ). وأعرب رئيس البلديات عن قلقه من ضعف التنسيق بين الوزارات فيما خص أعمال البنية التحتية قبل تنفيذ المشروع لتجنب إعادة حفر الطرق والمزيد من الاضطرابات والضغوط. في هذا السياق، تم إبلاغ الجمهور بأن مجلس الإنماء والإعمار سيضمن التنسيق الكامل بين البلديات والسلطات قبل تنفيذ المشروع.

تم عقد اجتماع جانبي مع الحاضرات (خمس نساء) لفهم مخاوفهن بشكل أكبر وكانت النساء قلقات بشكل رئيسي بشأن قضية العمالة. حسب رأيهم، يجب تعيين عمال من المجتمعات المحلية المجاورة مع تفضيل العمال اللبنانيين. وفي هذا السياق، أوضح ممثل الشركة الإستشارية بأن خطة الإدارة البيئية والاجتماعية ستوصي المقاول بتوظيف العمالة المحلية، مع تقسيم عادل بين اللبنانيين والسوريين، خلال مرحلة إعادة التأهيل. كما و كانوا قلقين بشأن نوع الأنشطة وإعاقة الطرق (أي عندما تكون الطرق قريبة من المدارس). وبالتالي تم التوضيح بأن المقاول سيتواصل مع البلديات المعنية وينشر جدول أعمال المشروع قبل بدء الأعمال، كما ولن يتم إجراء أعمال إعادة التأهيل خلال ساعات الذروة المرورية أو خلال العطلات. كما ويُقترح أيضنًا أداء الأعمال ليلًا لضمان عدم إعاقة الوصول إلى المتاجر والكيانات السكنية والمدارس المحيطة شرط عدم التسبب بإز عاج. أخيرًا، تم التأكيد على إمكانية التقدم بشكاوى عن أنشطة العمل التي تسبب ضرر إلى مجلس الإنماء والإعمار في سياق آلية معالجة المظالم الخاصة بالمشروع.

أما بالنسبة لاستشارات المنظمات غير الحكومية NGOs، فقد استهدفتهم خطة الإدارة البيئية والاجتماعية بحسب موقعهم في لبنان. وهي تتكون من مستويين على النحو التالي: (١) محلي: خاص بكل قضاء. مهمتهم هي معالجة الاهتمامات والقضايا المختلفة بين المجتمع المحلي بما في ذلك الاجتماعية ، والاقتصادية ، والمساواة بين الجنسين ، والبيئة ، والفقر ، وتمكين المرأة ، وما إلى ذلك و (٢) دولي: يغطي البلد بأكمله وسيتم تطبيق استشاراتهم على الجميع خطط الإدارة البيئية والاجتماعية الخاصة بالتقرير. عندما اندلعت الأزمة في سوريا في أوائل عام ٢٠١١ ، استجابت العديد من المنظمات غير الحكومية الدولية للأزمة الإنسانية وعملت مباشرة مع السوريين في لبنان من خلال تقديم المساعدة والاستجابة لحالتهم الحرجة.

تشمل المنظمات غير الحكومية المحلية المدعوة "حمايه" و "كفى" و "لوست" ، وجميعها تغطي منطقة زحلة. أما بالنسبة للمنظمات غير الحكومية الدولية ، فقد تمت دعوة ACTED و ANERA و DRC. من بين جميع المنظمات غير الحكومية المدعوة ، حضر الاجتماع التشاوري فقط من قبل حمايه و ANERA . خلال الاجتماع ، وقد اقترحوا تقديم إرشادات وتدريب للعمال بمجرد بدء تنفيذ المشروع. كما واقترح ممثل الشركة الإستشارية التواصل مع مجلس الإنماء والإعمار في هذا الصدد.

وصف البيئة المحيطة بالمشروع

تمت دراسة البيئة الفيزيائية والكيميائية والبيولوجية والاجتماعية والاقتصادية ضمن منطقة المشروع في الوضع الحالي وقبل تنفيذ المشروع. إذ قام فريق العمل بجمع البيانات الأساسية وإجراء المسح الميداني للعناصر البيئية التالية: جودة الهواء وجودة المياه وجودة التربة والظروف الجيولوجية ووضع المناخ والأرصاد الجوية والموائل الطبيعية والتنوع البيولوجي واستخدام الأراضي / الغطاء الأرضي ونسبة الضوضاء والموارد الثقافية والظروف الاجتماعية الاقتصادية (فرص العمل وتوفر اليد العاملة والمشاكل الاجتماعية والاستغلال و/أو الانتهاك الجنسيين الناجمين عن العمل والتحرش الجنسي والصحة والسلامة المهنية).

أظهرت الدراسة أن الوضع الجيولوجي ضمن الطرق المقترحة لناحية الطبقات الصخرية المتكشفة والطبقات الجوفية ومياه البحر) والهيدر ولوجيا والتكوينات التكتونية (فوالق ، طيات ، الوضع الزلزالي ، إلخ) ، الهيدر وجيولوجيا (المياه الجوفية ومياه البحر) والهيدر ولوجيا (المياه السطحية والأنهر) أن معظم الطرق في قضاء زحلة تتموضع ضمن حقبة جيولوجية من العصر الرباعي والطباشيري والجوراسي. كما وأظهرت التقييمات أن جزءًا من طرق زحلة يقع على تكوين كارستي عالي النفاذية وأن أجزاء أخرى من الطرق تقع على تكوينات شبه مائية ذات مسامية عالية ونفاذية ضعيفة. وبعبارة أخرى ، فإن التصريف العرضي لمياه الصرف أو النفايات الصلبة يمكن أن يتسلل بسهولة إلى باطن الأرض. بالإضافة إلى ذلك ، تعتبر زحلة R3a و R3b حساسة الغاية بسبب قنوات الصرف الشتوية الواسعة المحيطة التي تصب في مجرى نهر "الليطاني" والينابيع المحيطة مثل شتورة وعين البركة وعنجر، االموجدة بمحاذاة الطريق. لذلك، فإن أي تصريف لنفايات إعادة تأهيل الطرق السائلة و/أو الصلبة سيؤثر بشكل كبير على هذه المواقع شديدة الحساسية.

تعد جودة الهواء أيضًا عنصرًا أساسيًا في تقييم الرفاهية الاجتماعية والحالة الصحية للمجتمع. اعتمدت الدراسة على مشروع برنامج الأمم المتحدة الإنمائي / وزارة البيئة "تقييم جودة الهواء في بلد شرق البحر الأبيض المتوسط: حالة لبنان" وأظهرت أن مستويات ثاني أكسيد الكربون وثاني أكسيد الكبريت وثاني أكسيد الكبريت وأكسيد النيتروجين وأكسيد النيتروجين و جزئيات الغبار المنطاير (PM10) تقع ضمن القيم الوطنية (القرار ١/٥٢ بتاريخ ١٩٩٦ م) مؤكدا أن المنطقة المدروسة للطرق الثلاثة لا تحتوى على أنشطة ملوثة للهواء.

فيما يتعلق بالموائل الطبيعية والتنوع البيولوجي ، نظرًا لطبيعة المشروع ، فإن منطقة التأثير المباشر تتعلق بالطرق الحالية. وبالتالي ، تم إجراء تقييم بيولوجي سريع لرسم الصورة البيئية للمناطق المتاخمة للطرق المعنية. لم يهدف البحث الميداني إلى إجراء جرد شامل للتنوع البيولوجي لمنطقة المشروع ولكن يهدف إلى نظرة عامة علمة على الأنواع الحالية (النباتات بشكل أساسي) والموائل. أظهر التقييم أن طرق زحلة تحدها بشكل أساسي مناطق زراعية وسكنية / تجارية. كما وتظهر أهمية طرق زحلة R3a و R3b و R3c بوجود قنوات تصريف شتوية الواسعة التي تصب في مجرى نهر "الليطاني" والينابيع المجاورة القرينة.

أخيرًا ، تم إجراء مسح اجتماعي اقتصادي في منطقة المشروع لرسم خريطة للظروف الأساسية الديمو غرافية والاجتماعية والاقتصادية على مستوى قضاء زحلة. تم التحقيق في مجموعة من المؤشرات الاجتماعية بما في ذلك الملف الديموغرافي لمدينة زحلة (توزيع العمر والجنس)، والتوظيف وسبل العيش، وتوافر مؤسسات التعليم والصحة العامة والخاصة، والمستوى التعليم العالى (التحصيل العلمي) ومعايير الصحة العامة، والوصول إلى المرافق العامة والخدمات المجتمعية، وأنماط استخدام

الأراضي، والأثار والإرث الثقافي، وآثار الأزمة السورية. سمح التقييم باستخلاص النتائج فيما يتعلق بالتأثيرات المحتملة للمشروع على الظروف الاجتماعية والاقتصادية لمنطقة الدراسة وعلى وجه التحديد، مقاطع الطريق بين المحطات [1+0.0+1]+0.0+1 للمشروع على الظروف الاجتماعية والاقتصادية لمنطقة الدراسة وعلى وجه التحديد، مقاطع الطريق بين المحطات [1+0.0+1]+0.0+1 (شتورة - طريق زحلة السريع متبوعًا بطريق بيروت دمشق الدولي) و [1+0.0+1]+0.0+1 من قسم (۱) زحلة [1+0.0+1]+0.0+1 وقسم زحلة [1+0.0+1]+0.0+1 وقسم زحلة (مدارس (طريق زحلة - شتورة السريع) محاطة بالتجمعات السكنية ومحلات البيع بالتجزئة ومستقبلات حساسة أخرى قريبة (مدارس و دور العبادة) على مسافة تقل عن ۱۰م.

بالإضافة إلى ذلك ، فإن العديد من الطرق في قضاء زحلة تحدها مناطق زراعية مثل قسم (١) زحلة R3b ، قسم (٣) زحلة R3c ، وأجزاء الطريق بين المحطات $[\cdot + \cdot \cdot \cdot + \cdot + \cdot - \cdot]$ من زحلة قسم (٢) و $[\cdot + \cdot \cdot \cdot + \cdot + \cdot]$ و $[\cdot + \cdot \cdot \cdot + \cdot + \cdot]$ من زحلة R3a والمقطع الأول من زحلة قسم (١) R3c . أخيرًا ، يقع الموقع الأثري ، Anjar Citadelle ، مباشرة على حدود زحلة قسم $[\cdot + \cdot \cdot \cdot + \cdot]$.

وصف الأثار المحتملة للمشروع

إن الهدف من هذا القسم هو تحديد وتقدير جميع الأثار المحتملة، السلبية والإيجابية للمشروع على الوضع البيئي خلال مرحلتي إعادة التأهيل والتشغيل. ولذلك تم دراسة تقييم آثار المشروع المقترح على جودة الهواء وجودة المياه وجودة التربة وجودة المهواء ونسبة الضوضاء والتلوث النظري واستخدام الأراضي / الغطاء الأرضى والأثار الاجتماعية والاقتصادية.

فيما يتعلق بمرحلة التشغيل ، يستلزم التقييم "فترة الضمان" التي يتحمل خلالها المقاول مسؤولية أنشطة الصيانة.

كون المشروع يهدف بشكل أساسي إلى تحديث الطرق القائمة، فمن المتوقع أن تشمل الأثار البيئية الغبار الناتج أثناء أعمال إعادة التأهيل وزيادة التلوث الضوضائي الناتج عن آلات البناء وتدهور جودة المياه وتعطيل حركة المرور والحركة السياحية (كريق وحلة R3b القسم (٢)) والأضرار المحتملة للمرافق القائمة واضطراب التنوع البيولوجي.

وعليه فإنه تم تقييم الآثار خلال مرحلة إعادة التأهيل على نوعية الهواء والماء على أنها مباشرة ولا يمكن عكسها. تتطلب مرحلة إعادة التأهيل استخدام العديد من الآلات والمعدات الثقيلة التي ترتبط عادة بالتأثيرات على جودة الهواء مما يؤدي إلى توقع حدوث انبعاثات للغبار والروائح المزعجة خلال هذه المرحلة. أما الآثار المحتملة على جودة المياه من أنشطة إعادة التأهيل فهي مرتبطة بحدوث تسرب ملوثات عرضية وعند جريان المياه السطحية.

بالإضافة إلى بعض الاضطراب المؤقتة المتوقعة على الأنظمة البيئية الطبيعية (التلوث الضوضائي والتلوث المحتمل للتربة والمياه)، فإنه قد يحدث تأثير سلبي مباشر على النباتات والسكان إذا تم إلقاء النفايات (الحفريات) بشكل مباشر ضمن الأراضي على جانبي الطريق وعند النظم البيئية الشاطئية. إلا أنه ونظرًا لأن الطرق المقترحة تتضمن عمومًا نشاطات بشرية، فإن من المتوقع أن تقتصر التأثيرات المحتملة للمشروع على التنوع البيولوجي المحلي على (أ) إلقاء النفايات بشكل غير قانوني وتصريف النفايات في قنوات الصرف والينابيع المحيطة مثل شتورة ، عين البركة وعنجر على مقربة من محاذاة الطريق (إذا لم يتبع المقاول خطة إدارة النفايات المحددة) و (ب) تراكم الغبار على النباتات والأراضي الزراعية القريبة. على الرغم من أنه من المهم الإشارة إلى أن أعمال إعادة التأهيل ستكون مؤقتة وبمجرد إغلاق الطريق وإعادة تأهيله حسب الحاجة، سيتم تقليل آثار الغبار الناتج عن المركبات من المطرق غير المعبدة.

تشمل المخاطر الاجتماعية المحتملة المتعلقة بالمشروع:

(١) تدفق اليد العاملة (في حالة عدم توظيف المقاول للعمالة من المجتمع المحيط بها) والمخاطر المحتملة تجاه العاملات من النساء في المجتمع المحيط (بسبب قرب السكان والمدارس من الطرق المراد إصلاحها) (7) الخطر المحتمل لعمل الأطفال (7) ظروف العمل السيئة (7) عدم الرضا عن تخصيص الوظائف (9) خطر نقص مشاركة المرأة أو قلة تقدير دور النساء (7) الإزعاج بشكل عام وإضطراب المرور (7) عرقلة مؤقتة لسهولة الوصول إلى المواقع الحساسة، والتي من المتوقع أن تكون مرتفعة خصيصًا في طريق زحلة R3a وزحلة R3b قسم (7) وحلة R3c قسم (7) و R3c قسم (7) و التي تكون في الغالب مأهولة ومحاطة بمستقبلات حساسة مثل المدارس ودور العبادة. علاوة على ذلك (7) فإن أعمال الحفريات أثناء أعمال إعادة التأهيل يمكن أن تسبب تأثير سابي على الأثار في حال وجدت ضمن منطقة المشروع (ربما بالقرب من قلعة عنجر (7) وهي منطقة ذات إمكانيات وجود أثار بدرجة متوسطة إلى عالية)).

Geoflint s.a.r.l, Lebanon - S-17 -

أما من الناحية الإيجابية فإنه من المتوقع أن تخلق الآثار الاجتماعية الإيجابية للمشروع فرص عمل قصيرة الأجل للسكان المحليين واللاجئين السوريين الذين سيقومون بأنشطة إعادة التأهيل.

بمجرد إتمام أعمال التأهيل، فإنه من المتوقع أن يؤدي المشروع إلى تحسين ظروف السلامة على الطرق والحد من حوادث المرور وازدحام المرور وفي نهاية المطاف تعزيز فرص كسب العيش. من ناحية أخرى ، يمكن أن تنتج الأثار البيئية المتوقعة الرئيسية على المياه والتربة من أنشطة الصيانة خلال "فترة الضمان" التي يتحمل خلالها المقاول مسؤولية أنشطة الصيانة إذا لم تتم إدارتها بشكل صحيح.

خطة الإدارة البيئية

تعتبر خطة الإدارة البيئية والاجتماعية ضرورية لضمان الحفاظ على التأثيرات المحددة ضمن المستويات المسموح بها وتخفيف الأثار السلبية غير المتوقعة في مرحلة مبكرة وتحقيق فوائد المشروع المتوقعة. وبالتالي فإنه من أجل التخفيف من الأثار السلبية و/أو المخاطر المحددة، فقد تم إعداد خطة الإدارة البيئية والاجتماعية لطريق زحلة قبل البدأ الشروع في أي أعمال مدانية. إن الهدف من خطة الإدارة البيئية والاجتماعية هو المساعدة في التعرف السريع على المشكلات وتشجيع الإجراءات الفعالة التصحيحها وتحقيق الهدف من تطبيق الخطة البيئية والاجتماعية في نهاية المطاف. إن الفهم السليم للأولويات والسياسات البيئية وإدارة المشروع بشكل صحيح وتحديد المتطلبات التنظيمية وتحديث المعلومات المتعلقة بفترة التشغيل هي أمور أساسية لضمان الأداء البيئي الفعال والمرضى.

قد تم توفير خطة إدارة مناسبة لمتطلبات محددة ضمن مشروع طرق زجلة الموضحة في التقييم البيئي والاجتماعي الذي تم إجراؤه. تتضمن الخطة تدابير ومعدات للتحكم في انبعاثات العوادم وانبعاثات الغبار والروائح وأنشطة معالجة التربة خلال مرحلة إعادة التأهيل. علاوة على ذلك، تم توفير التدابير التوجيهية المناسبة للسيطرة على التسربات العرضية لمواد البناء لمنع تلوث التربة والمياه الجوفية.

إن أي تسرب عرضي لمياه ملوثة (كالصرف الصحي و/أو الزيوت و/أو الوقود) على أرض مفتوحة يمكن أن يتسلل بسهولة عبر الطبقات الجيرية الكارستية ويسبب تلوث للمياه الجوفية الموجودة في باطن الأرض. كما وأن أي تصريف لمياه ملوثة إلى القنوات الشتوية سيؤدي بشكل رئيسي إلى تأثيرات ضارة على مجرى "نهر اليلطاني".

بالرغم من أن أعمال إعادة التأهيل (١) لن تنطلب حفرًا عميقًا ، (٢) تقتصر على نطاق الطريق ، و (٣) لن تدخل مباني قلعة عنجر (زحلة R3b قسم ٢ بين المحطات [٠ + ٠٠٠ - ١ + ٢٠٠]) ، توفر خطة الإدارة البيئية والاجتماعية هذه الإجراءات التي يجب على المقاول اتباعها عند العثور على بقايا أثرية جديدة لضمان حماية التراث الثقافي. لذلك، تم تطوير إجراء لمعالجة أية إحتمال للهثور على أثار خلال أنشطة الحفر داخل نطاق المشروع وتطوير بروتوكولات مناسبة من أجل اتباعها في حالة العثور على الآثار لضمان توثيق الاكتشافات وحمايتها على النحو المطلوب. وعليه، من المستحسن يجب أن يتم إبلاغ جميع الموظفين والمقاولين في الموقع إمكانية تواجد أثار والمواقع المحتمل وجودها. وهذا يشمل التنسيق الوثيق بين المقاول والمديرية العامة للآثار إذا لزم الأمر في زحلة R3b.

فيما يتعلق بالتنوع البيولوجي ، يتم تقديم التوصيات لتوجيه مقاول المشروع في الحد من الآثار السلبية على الموائل الطبيعية والتنوع البيولوجي. تضمنت إجراءات التخفيف المقترحة في خطة الإدارة البيئية والاجتماعية توصيات بشأن أعمال إعادة التأهيل والجداول الزمنية وإدارة النفايات الصلبة لتجنب تدهور المواقع أو إزعاج الحيوانات المحلية. يجب أن يلتزم المقاولون بالحذر أثناء أعمال إعادة التأهيل حتى تكون الآثار المباشرة على الأنظمة البيئية والحيوانات المرتبطة بها ضئيلة. يجب اعتماد خطة إدارة النفايات لتجنب تلوث التربة والمياه التي يمكن أن يكون لها آثار لا رجعة فيها على التنوع البيولوجي. وبشكل أخص، لا يجب إلقاء بقايا حفريات في الموائل الطبيعية (مثل الجداول المائية والقنوات المائية في قضاء زحلة على طول الطرق المؤهله).

يمكن التخفيف من المخاطر الاجتماعية لهذا المشروع من خلال المراقبة الدورية لظروف العمل والبنود المحددة المطلوبة ضمن العقود لحماية العمالة وتجنب العنف القائم على نوع الجنس. توجد الخطة القواعد السلوكية البيئية والاجتماعية للمقاول على النحو التالى:

(١) الأفضل توظيف عمال محليين ، (٢) عدم توظيف أفراد دون سن العمل القانوني وفقًا لقانون العمل في لبنان (٣) ضمان الامتثال والتنفيذ المناسبين لقواعد السلوك وبالمثل ، يوصى بالتنسيق الوثيق مع البلديات المتضررة فيما يتعلق بقضايا عرقلة

الطرق. بالإضافة إلى ذلك ، يجب إبلاغ آلية معالجة المظالم بوضوح لجميع الأشخاص المتأثرين بالمشروع أثناء تنفيذ المشروع وقبله.

علاوة على ذلك، أنتجت خطة الإدارة البيئية والاجتماعية مؤشرات رئيسية للمشروع لرصد نجاح تنفيذ المشروع وهي مصممة لضمان الفعالية في قياس النتائج الرئيسية للمشروع على أساس مؤشرات قابلة للقياس. يمكن رصد مخاطر الآثار البيئية والاجتماعية (مثل مراقبة التخلص من النفايات الصلبة وتصريف مياه الصرف الصحي ومراقبة العمالة القاصرة ومراقبة سلوكيات العمال أثناء أعمال إعادة التأهيل). ستقوم مجلس الإنماء والإعمار بمراقبة المشروع لضمان تنفيذ الخطة بما يتماشى مع الأهداف المقترحة وأنه يسير على الطريق الصحيح لتحقيق النتائج المتوقعة. كما وسيقوم بإعداد التقارير المرحلية للمشروع وتقديمها إلى البنك الدولى للمراجعة.

و أخيراً ، تم إنشاء آلية معالجة المظالم متعددة البنود للطرق المعنية في قضاء زحلة. بحيث تتضمن تحديد أي شكوى والتعامل معها بشكل صحيح وضمن الجدول الزمني المحدد.

الخلاصة

أظهرت التقييمات أن للمشروع المقترح آثارا محتملة، سلبية وإيجابية على حد سواء على كافة الأطر الاجتماعية والبيئية . وعليه، يجب أن يلتزم المعتهد بتنفيذ التدابير التخفيفية للآثار السلبية البيئية والاجتماعية والصحية والسلامة العامة والاجتماعية المرتبطة بعمل المشروع مع الالتزام بالمعابير والسياسات الاجتماعية والبيئية للبنك الدولي

1. Introduction

1.1 Project Background

The Roads and Employment Project (REP) funded by the World Bank (WB) aims to improve the efficiency of road sector expenditures through the prioritization of road works and the improvement of road asset management techniques.

The project will have the following components:

- Component 1: Roads Rehabilitation and Maintenance
- Component 2: Improving Road Emergency Response Capacity
- Component 3: Capacity Building and Implementation Support

This ESMP report only deals with the first component of the REP project. This includes the rehabilitation and maintenance of primary, secondary, and tertiary roads, including road safety and spot improvements. The investments under this component will improve transport connectivity and create jobs for Lebanese and Syrians.

A set of criteria were decided upon to objectively select the roads to be rehabilitated. The main criteria are pavement and road safety condition; traffic level; road functional classification; fairness in road distribution between different towns; and finally, potential for job creation and other socioeconomic benefits.

The project covers classified roads in 25 Cazas¹ throughout Lebanon with an expected total length of 835 km and grouped into six lots as follows:

- Lot 1: roads in Cazas of Jbeil, Kesrouane and El Maten.
- Lot 2: roads in the Cazas of Aley, Baabda, Chouf and Zahle.
- Lot 3: roads in the Cazas of Bent jbeil, Hasbaya, Jezzine, Marjaoun, Nabatiye, Rachaya, Saida, Sour and Bekaa West.
- Lot 4: roads in the Cazas of Akkar, Minieh-Danniyeh and Zgharta.
- Lot 5: roads in the Cazas of Batroun, Bcharre, Koura and Tripoli.
- Lot 6: roads in the Cazas of Baalbeck and Hermel.

The maintenance and rehabilitation activities include asphalt overlays, drainage works, base and subbase reconstruction on selected sections, slope stabilization works, retaining walls, road safety activities (edge safety barriers, marking, signing, etc...) as well as roadside improvements.

Considering that the anticipated civil works will result in environmental and social impacts, an environmental and social management plan (ESMP) shall be prepared under the requirements of OP4.01, that classifies the project as Category B. Accordingly, Dar Al Handasah Nazih Taleb & Partners will develop an Environmental and Social Management Plan for Lot 1 and Lot 2 as it

_

¹ Caza is a synonym of District: Second largest administrative division below the national level. Each governorate is divided into districts or cazas (REACH, 2015). Lebanon is divided into six administrative regions (called Governorate or Mouhafaza) and 25 sub-regions (called Caza) not including Beirut.

was assigned by the CDR to prepare all the tender documents needed for the rehabilitation of roads included in these lots under CDR contracts No.20373 and No.20374.

This report is the specific ESMP for Zahle Caza (LOT 2) and is structured as follows:

Executive Summary

Chapter 1 – Introduction;

Chapter 2 – Existing Policies and Regulatory Framework

Chapter 3 – Description of the Proposed Project

Chapter 4 – Description of the Environment and Social Context

Chapter 5 - Potential Environmental and Social Impact

Chapter 6 – Mitigation of Environmental and Social Impacts

Chapter 7– Environmental and social Management and Monitoring Plan

Chapter 8 – Consultation, Disclosure and GRM

Chapter 9-Conclusion

References

Annexes

1.2 Project Rationale

According to the World Economic Forum's (WEF) Competitiveness Index 3, Lebanon's infrastructure is the second main restriction to growth and its supply and quality is substantially below various sets of comparator countries. This situation can further threaten the country's delicate political, social, and economic situation. As the influx of Syrian refugees continues to increase, the capacity of the existing and deteriorating infrastructure will no longer be appropriate to meet the excess demand, and pressing public investments will be needed. In other words, road rehabilitation needs have been heightened by the influx of Syrian refugees, which has substantially increased traffic demand and the utilization of the road network.

More specifically, according to the Global Competitiveness Report of the World Economic Forum in year 2018, Lebanon ranked as the 127th for quality of roads out of 140 studied countries, and achieved a very low score of 2.6 out of 7. Moreover, in terms of road connectivity, Lebanon ranked 95th and achieved a poor connectivity score index of 48.7 out of 100 (Schwab, 2017). In terms of road conditions, approximately 95% of the roads are paved but lack proper maintenance. In Lebanon, road traffic injuries are growing to be a public health and developmental concern. Yearly, more than 1,000 people are killed due to road conditions, where one-third of the mortality cases happen to pedestrians, motorcyclists, and other vulnerable groups (Choueiri et al., 2013). Moreover, Lebanon has one of the highest per capita rates of road accidents in the world. The World Health Organization estimated that the total number of road traffic fatalities in 2015 to be 1,088, and their associated economic cost is between 3 percent and 5 percent of GDP (World Bank, 2017).

To deal with increasing road traffic and safety challenges, the Lebanese Government announced the implementation of "Road and Employment Project" which aims to improve transport connectivity and to create direct and indirect jobs for Lebanese and Syrians.

However, infrastructure projects can exert a substantial strain on the environment and natural resources. Sustainable infrastructure designs are the only solution to reduce the built-up pressure and promote the well-being of local communities. With sustainable practices and proper waste

management plans enforced, the burden on the environment can be reduced. Sustainable construction can generally be defined and achieved by satisfying the following criteria: increase the lifetime; limit material consumption; use durable materials; and; consider the environmental impact of the construction process (Hoeckman et al, 2012). Similarly, the socio-economic effects of infrastructure projects can be reduced through transparency and fair compensation processes (Morris, 2007). In this context, integrating environmental and social issues and concerns in development plans and strategies would be crucial in the context of Lebanon's commitment to sustainable development. This ESMP is prepared for economic decisions and development to go hand in hand with environmental and social protection. Accordingly, the developed ESMP should be viewed as a decision-making instrument for growth and environmental protection and should not be considered as a development restraint.

1.3 Report Objectives

The main aim of this study is to bring into focus all the environmental and social aspects that could affect directly and indirectly the project area and the society. This study will enable the project developers and the authorities to consider the potential environmental and social consequences, and accordingly ensure that mitigation measures, monitoring plans, and contingency strategies are provided to mitigate these identified negative impacts.

This ESMP for Zahle Caza was developed in accordance with environmental laws and regulations in Lebanon and WB guidelines to ensure that all environmental and social requirements related to the project are properly implemented by the selected contractor during the rehabilitation phase of the project and by the concerned municipalities and MoPWT during the operation of the project.

The specific objectives of this ESMP are to:

- 1. Establish an environmental and socio-economic baseline
- 2. Set the Legal, Institutional, Standards & Policies Frameworks
- 3. Conduct an inclusive public consultation session that takes into consideration the views of PAPs to feed into project design
- 4. Identify potential social and environmental impacts caused by the project
- 5. Manage the various environmental and social impacts by specifying several project specific mitigation measures, as stated in the Environmental and Social Management Framework (ESMF) document prepared by CDR;
- 6. Achieve feasible and applicable mitigation measures during all the project's phases;
- 7. Provide appropriate compensation for any loss caused by project implementation;
- 8. Emphasize, improve, and enhance the positive outcomes of the project;
- 9. Guide on creating short term jobs for communities within a gender workforce equality environment;
- 10. Identify the responsible authorities and assign roles for different organizations in the efficient implementation of this ESMP.
- 11. Ensure transparency throughout the project preparation and implementation
- 12. Implement a robust GRM that is clearly communicated to all project-affected people.

1.4 Methodology

This ESMP report was prepared by Geoflint s.a.r.l at the request of Dar Al Handasah Nazih Taleb & Partners, as a fulfillment of the environmental and social requirements stated in component 1 (Road Rehabilitation and Maintenance) of the REP project.

The report (1) provides the relevant information regarding the environmental and social baseline conditions prevailing along the chosen roads to be rehabilitated in Zahle (Zahle R3a, Zahle R3b, and Zahle R3c that are part of Lot 2 and have a total length of 26.05 km, refer to Figure 1-1), (2) discusses the project activities, (3) identifies the possible adverse impacts during both roads rehabilitation and operation, and (4) sets out an ESMP for the three roads within Zahle Caza to alleviate or prevent any likely negative impacts on the local environment.

The methods used for data collection and stakeholders' engagement are elaborated in this chapter.

1.4.1 Collection of Environmental and Social Baseline Information

Baseline data (environmental and social baseline information) were collated in conjunction with the project design concept and plans to highlight issues and opportunities identified within the site location and to inform the project proponents about any constraints or potential impacts.

Available data was collected from concerned municipalities, literature review, and field survey and side meetings when needed for the social assessment.

Meteorological data, which play a vital role in transport and dispersion of air pollutants, were investigated and collected in shape of a statistical distribution of weather conditions over a period of time. Also, the ambient air quality for the targeted areas was acquired from the Ministry of Environment (MoE) in order to assess the social wellbeing and health status of the communities. In addition, water quality of nearby water resources was investigated in order to accurately assess the potential impacts of the rehabilitation works. The geology, hydrogeology and seismicity of the targeted areas were studied in order to identify any viable water resources and define the level of seismic hazards of the area.

Site visits were conducted for road, social, acoustic environment and natural habitat assessments. Regarding natural habitat assessment, a single field visit was set for each road (given the limited timeframe of this study). The field investigation did not aim for an exhaustive inventory of the biodiversity of the project area but a general overview of present species (mainly flora) and key habitats. This general approach allows the identification of the conservation status of the natural habitats. Walking transects were recognized to obtain an understanding of the vegetation communities in the area and record existing species. Knowing that a single visit is not enough, the study had to consider some species as potentially present and it was difficult to perform a complete faunal survey. Further, Land Use Land Cover (LULC) maps were generated for the concerned areas.

Regarding the social assessment, socio-economic information about the area was obtained from several national sources and studies, as well as from the Ministry of Social Affairs (MoSA), and informal meetings with municipal council members during the field visits. Moreover, sensitive receptor maps were generated for the concerned roads in Zahle for a better understanding of the project potential social implications.

1.4.2 Methodlogy for Stakeholders Engagement

According to Bourne (2016), every stakeholder and every stakeholder community is unique and has their own distinct set of expectations and perceptions. Engaging with and influencing such diverse parts within a community through a traditional "one-size-fits-all" approach is no longer deemed effective. As a result, an operative communication strategy was set, accounting for the complexity of the people whose support and involvement are vital to project success.

Multiple communication means were used to secure stakeholder involvement. The aim was that project's stakeholders become aware of the project's components and results, and that they get prepared to have the needed involvement in the work.

The Stakeholder Circle methodology was used as it provides a flexible approach for defining the stakeholder community, and recognizing the information and communication needed to influence each stakeholder's prospects and actions.

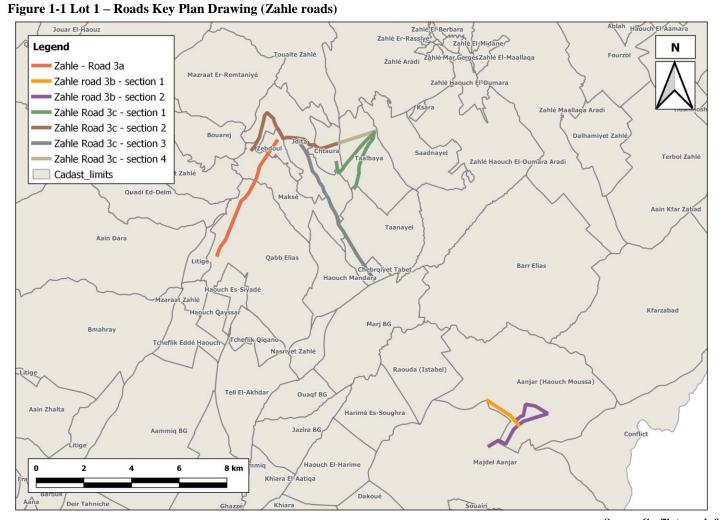
The five steps to the Stakeholder Circle methodology (Bourne, 2016) were conducted and are listed below.

- 1. Identification of all stakeholders
- 2. Prioritization to determine who is important
- 3. Visualization to understand the overall stakeholder community
- 4. Engagement through effective communications
- 5. Monitoring the effect of the engagement.

The aim was to understand stakeholders' needs, identify support from the key positive stakeholders, and reduce opposition from negative stakeholders.

Subsequently, a directed communication with the identified important stakeholders was conducted. The aim was to make as much information as possible easily accessible. Additional different channels to deliver information were used (this includes formal and informal channels).

Emails and direct phone calls to personalize the direct communication with identified stakeholders were adopted. Further, formal invitation letters were sent to these stakeholders for the arranged public meeting at the Union of Municipalities of Middle Bekaa.



Source: Geoflint s.a.r.l. & Dar Al Handasah Nazih Taleb & Partners, 2020

ESMP Report Zahle Caza

Geoflint s.a.r.l, Lebanon - P-25 -

2. Existing Policies, Legal and Administrative Framework

The environmental, economic and social implications of the proposed project must be addressed within the context of applicable legal and policy framework impacting the decision-making process at the national, regional and international levels. More specifically, the ESMP is conducted in accordance with the World Bank Safeguards and national and international laws/regulations that are related to social and environmental impact assessments (EIAs).

The project must comply with environmental regulations, labor and occupational health and safety laws to avoid adverse impacts on the environment, health and safety of workers and affected communities. More specifically, it must comply with Lebanese Labor laws, International Labor Organization (ILO) Labor standards, applicable collective agreements and international Human rights conventions.

2.1 Applicable Legal and Regulatory Framework

This section detailing the applicable legal provisions aims to provide a review of relevant national and international legal instruments as well as legislation, regulations, and policy documents, which are applicable to the proposed project in the Republic of Lebanon. The following table presents an overview of the main Lebanese environmental legislations dealing with the management of natural resources, solid waste and wastewater as well as air quality and pollution control. Moreover, laws, decisions in relation labors, human rights and biodiversity are elaborated in this section as well.

Geoflint s.a.r.l, Lebanon - P-26 -

Road and Employment Project (REP)
Republic of Lebanon - Council for Development and
Reconstruction
Dar Al Handasah Nazih Taleb & Partners

Table 2-1 National Applicable Legal Framework

Relevant Sector Legislation Date Brief Description				Relevance to The Project
	Decree 2761	19/12/1933	Guidelines related to Wastewater Management and Disposal	Wastewater generated by the project activities should be managed and disposed of according to this decree. This decree provides guidelines related to wastewater management and disposal to avoid pollution caused by the discharge of liquid waste illegally into water streams and valleys.
	Decree 8735	23/081974	All generated rehabilitation solid wastes are to be properly collected, handled and disposed	Solid wastes generated by project activities should by managed according to guidelines set in this decree.
	Law 558	24/071996	Law for the protection of forests	The requirements of the law shall be adhered to for the protection of forests.
Environment	Decision 52/1	29/06/1996	Environment quality standards and criteria for air, water and soil pollution. Revised standards for water, air and soil pollution (partly updated in Decision 8/1 dated 30/1/2001).	Decision 52/1 was referenced in the study to specify the National Standards for Environmental Quality and the Environmental Limit Values for Air and Water. The described decision (Annex 12 in decision 52/1) was used for monitoring air emissions.
	Decision 8/1	30/01/2001	Amendment to part of MoE Decision 52/1 dated 29/6/1996. National Standards for Environmental Quality (NSEQ) that covered air and liquid emissions for all sectors.	This decision will be used to monitor air and water quality during implementation of project activities.
	Law 444	29/07/2002	anyiranment, Environmental Impact Assessment, Protection of environmental	It is essential for the proposed project as the protection of the environment is a must throughout all of the steps of the project.
	MOE Decree 8803/2002 and its amendments	04/10/2002	Organizes the activity of quarries and crushers, licensing procedures, as well as the operation, management and rehabilitation of quarries.	Ensures the provision of construction material and the disposal of construction waste comply with the decree

Geoflint s.a.r.l, Lebanon - P-27 -

	Law 77	13/04/2018	Water Resources Law	Penalizes unauthorized discharges or disposal of any kind of waste in water resources
	Law 78	13/04/2018	Law for the protection of air quality	The requirements of the law shall be adhered to for the management of air emissions from the project
	Law 80		Integrated Solid Waste Management which sets integrated solid waste management principles and provides guidelines for the management of waste.	Solid waste generated during the project should be managed in accordance with Law 80, which includes limiting quantities generated when possible, as well as properly disposing of any generated waste.
Health and	Law 64	12/8/1988	Protection against hazardous wastes that could harm air, water, biodiversity, soil, and people.	Precautionary measures should be taken to limit any potential damage from generated hazardous wastes (if any)
safety	Decree 11802	30/01/2004	Occupational health and safety decree	The occupation health and safety conditions during the rehabilitation period should comply with this decree.
	Labor Law	23/09/1946	Labor Law that sets basic labor rights in Lebanon including minimum working age, working and resting hours etc	It protects employees from any sort of violations dictated in this law
	Law 335	2/8/2001	This law is the ratification of ILO convention No. 182: The agreement required the ratifying country to take immediate and effective measures to prohibit the worst forms of labor and eliminate it and specify the types of work that harm the health, safety or ethical behavior of children and their location.	and protects them from engaging in any work
Labor Laws	Law 400	5/6/2002	This law is the ratification of ILO convention No. 138: This agreement aims to develop a general instrument on the subject of minimum age for employment to gradually replace the instruments applied in specific economic sectors, aiming to completely eliminate child labor	Minimum age of employment on tasks and works that pose risks or hazards to health and safety
	Decree 8987	29/09/2012	Prohibition of employment of minors under the age of 18 in work that may harm their health, safety or morals	Adhere to the requirements of this decree with regards to employment for this project.
	Decree 3791	30/06/2016	Sets minimum wage for employees and workers	Adhere to the requirements of this decree with regards to wages of employees on this project.
Traffic	Law 243		Aims at the elimination of any kind of traffic violations such as: exceeding the speed limit, driving without a license or driving under any substance alternating the normal mental and physical state.	

Geoflint s.a.r.l, Lebanon - P-28 -

Road and Employment Project (REP)
Republic of Lebanon - Council for Development and
Reconstruction
Dar Al Handasah Nazih Taleb & Partners

	Decree law 166	7/11/1933		Defines chance find procedures that should be followed in case antiquities were identified in the project site
	Decree 340	01/03/1943	The text of Article 522 of the Lebanese Penal Code, applies to cases of assault of women, by force, violence, and manipulations which are acts that affect a woman's dignity, physical health, psychological state, and moral integrity.	
General	Law 118		Municipalities councils.	Defines the roles of municipalities in the provision of environmental services such as solid waste management, wastewater management, etc.
	Law 58	29/05/1991	Law of properties and expropriation	Despite that no expropriation activities will be done; this law is added because OP 4.12 was triggered by the project
	Law 53	14/09/2017	Abolishment of article 522 of the penal code that exempts a rapist from	This law was mentioned as the project may hold risks on women during rehabilitation works (influx of workers (men) to the concerned area).

Lebanon's legislative body is represented by the Lebanese Parliament that approves and issues Laws. Lebanon's executive body is represented by the Council of Ministers (COM) and is headed by the Presidency of the Council of Ministers. The COM enacts regulations in the form of Decisions (denoted COM Decision Number) and Decrees. Decisions are issued by a specific minister and are limited to the affairs of the ministry that promulgated it. Ministerial Decisions are subject specific.

Geoflint s.a.r.l, Lebanon - P-29 -

2.2 Institutional Framework

Institutional and Implementation Arrangements

The project works will be executed on the main road network which is under the jurisdiction of the Ministry of Public Works and Transport (MoPWT). MoPWT is in charge of the construction and maintenance of the main road network, consisting of the primary, secondary, and tertiary roads.

In Lebanon, donor-funded road works projects are implemented by CDR upon the request of the Council of Ministers (CoM). Therefore, in the context of REP project, CDR will execute the project on behalf of the government/MoPWT.

The main national institutions that are in relation to this project and their corresponding mandates are presented in the table below.

Table 2-2 National Institutions in relation to REP project

Institutions	Roles and Responsibilities	
MoPWT	MoPWT is responsible for the management of public roads, and for developing a sustainable strategy for the transportation sector within the urban and rural areas. MoPWT will work closely with CDR during project implementation to ensure that important decisions on road (selection priorities, road designs, equipment specifications, and road asset management) are well coordinated. MoPWT will be responsible to manage the rehabilitated roads upon the completion of the project.	
The Council for Development and Reconstruction is a public institution establishe Decree No. 5 dated 31st January 1977. CDR's main responsibilities is to: Coordinate with relevant government agencies and with the relevant government particularly MoPWT, regarding roads priorities, technical aspects, and requirements. Monitor the project. In particular, every six months CDR must submit to the Bar progress reports summarizing all project aspects and progress achieved in implementation.		
Municipalities ²	Municipalities are responsible for their municipal area. According to Decree 118/1977, municipalities are responsible for supervising projects' implementation in their municipal territories. In this context they were consulted for this project.	
Ministry of	MoE is responsible for planning and monitoring of environmental issues.	
Environment	MoE is in charge of protecting the environment in general, setting regulations and standards,	
(MoE)	and advising on implementing projects and programs in a sustainable manner. Accordingly, this ESMP must comply with the Lebanese environmental standards and regulations issued by MoE.	
Ministry of	MoA is responsible for monitoring all activities related to forestry and agriculture. It	
Agriculture	regulates the introduction of new species in agriculture and livestock, protects, supervises	
(MoA)	and manages natural resources and provide technical assistance whenever necessary.	
	The REP will not involve the construction of new roads or widening of existing ones (i.e. no tree cutting will occur). However, in the context of building retaining walls, if the contractor had to cut native trees, the MoA must be consulted. Tree cutting permits are provided by MoA.	
Ministry of Labour (MoL) MoL is responsible for all labour and employment issues. Labour inspection responsibility of the Department of Labour Inspection, Prevention and Safety (under the Labour Relations Authority of the MoL.		

² Concerned Municipalities for Zahle R3a (Makse and Kab Elias, Zahle R3b (Anjar), Zahle R3c (Chtaura-Jdita, Talabaya)

DLIPS supervises the implementation of all laws, regulations, decrees and rules pertaining to the terms and conditions of employment, and the protection of workers in the workplace, including the provisions of international labour Conventions ratified. Labour inspectors ensure the supervision of compliance with regulations regarding conditions of employment and protection of workers including occupational safety and health. This ESMP must be in accordance with labor laws, regulations and conventions.

2.3 Environmental Standards

The National emission levels for wastewater effluent, ambient noise and ambient air quality are provided in this section.

Wastewater Discharge Targets

The allowable contaminants concentration for wastewater when discharged into the sewage network, sea or surface water are indicated in the MoE decision 8/1 dated 30/1/2001. The table below shows a list of allowable contaminants concentrations.

Table 2-3 The allowable contaminants concentration for wastewater when discharged into different bodies

Contaminants	Surface Water	Sewage Network	Sea Water
pH	6 – 9	6 – 9	6 – 9
BOD mg/l	25	125	25
COD mg/l	125	500	125
temperature Co	30	35	35
Total nitrogen mg/l	30	60	30
Total phosphorus mg/l	10	10	10
Oil and grease mg/l	30	50	30
Mercury mg/l	0.05	0.05	0.05
Total suspended solids mg/l	60	600	60
Total coliform bacteria (Most Probable Number/100 ml)	2,000	-	2,000

Air Emissions Targets

The maximum allowable limits for outdoor air pollutants are specified in Annex 14 of the MoE Decision No. 52/1 dated 1996. The table below shows the list of allowable criteria pollutants concentrations.

Table 2-4 Maximum allowable limits for outdoor air pollutants

Pollutants	Maximum Limit (μg/m³)	Exposure duration
	350	1 hr
Sulphur dioxide (SO ₂)	120	24 hrs
	80	1 yr
	200	1 hr
Nitrogen dioxide (NO ₂)	150	24 hrs
	100	1 yr
Ozone (O ₃)	150	1 hr
Ozone (O ₃)	100	8 hrs
Carbon monoxide (CO)	30,000	1 hr
Carbon monoxide (CO)	10,000	8 hrs
Total Suspended Particles (TSP)	120	24 hrs
PM_{10}	80	24 hrs
Lead (Pb)	1	1 yr

Benzene	5 ppb	1 yr

Noise Emissions Targets

The expected noise pollution levels should not exceed the values listed in the MoE Decision 52/1 dated 1996. The limited; values are presented in the table below.

Table 2-5 Sound pressure limits according to MoE Decision 52/1, 1996

Phase	Sound Pressure Level dB(A)
Working Location (less than 8 working hrs.)	90
Working Location (requires good speech hearing)	80

Therefore, the maximum national standard of 90 (dB) for occupational noise exposure limits should not exceed an average duration of 8 hours working days. If the limits are higher than the acceptable limits, then the exposure duration should be reduced as mentioned in the table below.

Table 2-6 Noise exposure limits

Sound Pressure Level dB(A)	Exposure Duration (hrs.)
95	4
100	2
105	1
110	0.5
115	0.25

Moreover, the following table indicates the Lebanese noise guidelines in different zones and at different periods of the day.

Table 2-7 Lebanese noise guidelines for different zones (MoE 52/1, 1996)

Area classification	Maximum accepted noise level dB(A)		
Area classification	Day ¹	Evening ²	Night ³
Residential area with few construction sites, activities or on a	50 – 60	45 – 55	40 – 50
highway	30 – 00	45 – 55	40 – 30
Urban residential area	45 - 55	40 - 50	35 - 45
Residential suburb	40 - 50	35 - 45	30 - 40
Rural residential, hospital, public garden	35 – 45	30 – 40	25 - 35
(1) 7 a.m. to 6 p.m. (2) 6 p.m. to 10 p.m.	⁽³⁾ 10 p.m. to 7 a.	m.	

2.4 World Bank Policies and Guidelines

2.4.1 <u>Safeguard Policies</u>

In addition to the Lebanese legislation, two World Bank safeguards policies apply to Lebanon Road and Employment Project (1) OP 4.01 Environmental Assessment and OP 4.12 and (2) Involuntary Resettlement.

OP 4.01 Environmental Assessment.

The ESMP for the selected roads in Zahle should comply with the safeguard policy of the World Bank, specifically, the OP/BP 4.01 regarding Environmental Assessment. The OP 4.01 is triggered as the project could have impacts on the environment due to the rehabilitation of roads infrastructures and associated civil works.

Road and Employment Project (REP)
Republic of Lebanon - Council for Development and
Reconstruction
Dar Al Handasah Nazih Taleb & Partners

Under the requirements of OP4.01, the proposed project is classified as Category B (impacts are localized, short-term, and reversible and have no severe effects on the environment). Simple and low/moderate cost mitigation measures will be sufficient to restore the potential damage or keep it to the lowest possible) since the environmental impacts are expected to be minimal, during the rehabilitation phase, and can be mitigated via an environmental management plan.

OP 4.12 Involuntary Resettlement

Despite that OP 4.12 was triggered by this project, in the case of Zahle and in accordance with site specific plans, no involuntary resettlement or land acquisition will take place. In other words, the project will be implemented primarily within the existing "right of way" there will be no displaced persons by the project activities (this includes local and Syrian refugees).

OP 4.11 Physical Cultrual Resources

OP 4.11 - Physical Cultural Resources policy addresses physical cultural resources, which are defined as movable or immovable objects, sites, structures, groups of structures, and natural features and landscapes that have archaeological, paleontological, historical, architectural, religious, aesthetic, or other cultural significance.

Despite that OP 4.11 was not triggered by this project, in the case of Zahle, Anjar Citadelle is located directly on the border of Zahle R3b section 2 between stations [0+000-1+600]. In this context, the Contractor must follow the indicated steps in the Archeological Chance Finds Procedures (particularly, whenever new archaeological remains or any other object of cultural or archaeological importance are encountered during rehabilitation). These procedures were developed in accordance with the Lebanese regulations and the World Bank Guidelines - OP 4.11.

2.4.2 Access to Information

This Policy governs the public accessibility of information in the Bank's possession. The World Bank allows access to any information in its possession that is not on a list of exceptions.

This Policy is based on five principles:

- Maximizing access to information;
- Setting out a clear list of exceptions;
- Safeguarding the deliberative process;
- Providing clear procedures for making information available; and
- Recognizing requesters' right to an appeals process.

2.4.3 Consultations and Disclosure Policy

Transparency is essential to building and maintaining communal dialogue, and increasing public awareness about the WBG's development role and mission. It is also critical for enhancing good governance, accountability, and development effectiveness.

Openness promotes engagement with stakeholders, which, in turn, improves the design and implementation of projects and policies, and strengthens development outcomes. In this context,

a formal consultation process with the public took place during the preparation of this ESMP for Zahle Caza. The public participation meeting was held at the Union of Municipalities of Middle Bekaa on Wednesday February 26, 2020.

This ESMP will be disclosed on CDR's and concerned municipalities' website.

2.4.4 <u>Useful Guidelines and Manuals</u>

This ESMP was based on Environment Health and Safety (EHS) Guidelines that are referred to in the WB's Environmental and Social Framework. The EHS Guidelines contain the performance levels and measures that are normally acceptable to the WB Group, and that are generally considered to be achievable.

The management plan must meet as well the International Finance Cooperation (IFC) Performance Standard 6 (PC6) in relation to Biodiversity Conservation and Sustainable Management of Living Natural Resources (IFC, 2012). Finally, guidelines from World Bank handbook on roads and environment were used for this ESMP.

2.5 Gap Analysis

The only national Decree 8633 in relation to social and environmental impact assessment does not impose any environmental study for road rehabilitation projects, however, WB guidelines impose conducting an ESMP for such projects.

Some of the WB's policies and emission limits are more stringent than those of the Lebanese Government. The Lebanese wastewater emission standards are less strict than World Bank standards (Table 2-10), but more strict for ambient air quality and similar for noise (Table 2-8and Table 2-9). In this context, the stricter limits will prevail.

Table 2-8 Comparison of ambient air quality standards between Lebanese and WB standards

	Lebanese Stan	ndards	WHO Standards		
Pollutants	Maximum Limit Exposure duration		Maximum Limit (μg/m³)	Exposure duration	
	350	1 hr	500	10 mins	
Sulfur dioxide (SO ₂)	120	24 hrs	20	24 hrs	
	80	1 yr	1 yr -		
Nitrogen dioxide (NO ₂)	200	1 hr	200	1 hr	
	150	24 hrs	-	-	
	100	1 yr	40	1 yr	
Ozone (O ₃)	150	1 hr	-	-	
	100	8 hrs	100	8 hrs	
Carbon monoxide	30,000	1 hr	30,000	1 hr	
(CO)	10,000	8 hrs	10,000	8 hrs	

Geoflint s.a.r.l, Lebanon - P-34 -

Total Suspended Particles	120	24 hrs	-	-
PM _{2.5}	-	1	25	24 hrs
	-	-	10	1 yr
PM ₁₀	80	24 hrs	50	24 hrs
Lead (Pb)	1	1 yr	0.5	1 yr
Benzene	5 ppb	1 yr	1.7	1 yr
Benzo[a]Pyrene (BaP)	-	-	0.00012	1 yr
Arsenic (As)	-	-	0.0066	1 yr
Cadmium (Cd)	-	-	0.005	1yr
Nickel (Ni)	-	-	0.025	1 yr

Table 2-9 Comparison of allowable noise level standards between Lebanese and WB standards

Table 2-9 Comparison of allowable noise level standards between Lebanese and WB standards						
limit for ambient noise levels dB(A)						
region type (receptor)	Day time (7 a.m 6 p.m.)		Evening time (6 p.m 10 p.m.)		Night time (10 p.m 7 a.m.)	
	Lebanese standards	WB standards	Lebanese standards	WB standards	Lebanese standards	WB standards
commercial and administrative area in town centers	55-65	70	50-60	70	45-55	70
residential areas with some construction sites or along a main road	50-60	55	45-55	55	40-50	45
urban residential areas	45-55	-	40-50	-	35-45	-
residential suburbs with slight traffic	40-50	55	35-45	55	30-40	45
industrial area	60-70	70	55-65	70	50-60	70
rural residential areas, public gardens and hospitals	35-45	-	30-40	-	25-35	-

 $Table\ 2\text{-}10\ Comparison\ of\ allowable\ was tewater\ discharge\ levels\ standards\ between\ Lebanese\ and\ WB\ standards$

Parameters/pollutant	Wastewater Effluent Pollutants Threshold		
	Lebanese requirements		

	Surface Water	Sewage Network	Sea Water	WB requirements
рН	6 – 9	6 – 9	6 – 9	6 – 9
BOD mg/l	25	125	25	30
COD mg/l	125	500	125	125
temperature Co	30	35	35	-
Total nitrogen mg/l	30	60	30	10
Total phosphorus mg/l	10	10	10	2
Oil and grease mg/l	30	50	30	10
Mercury mg/l	0.05	0.05	0.05	0.01
Total suspended solids mg/l	60	600	60	50
Total coliform bacteria (Most Probable Number/100 ml)	2,000	-	2,000	400

2.6 International treaties and conventions

The main international treaties and conventions in relation to REP are listed in this section.

Table 2-11 International Treaties and Conventions in relation to REP.

Date	Convention/Agreement	Status	Relevance to Project
1992	United Nations Framework Convention on Climate Change.	Covered by Law No. 359 dated 11th August 1994.	This project must control activities that release green-house gases such as emissions from machineries used (most of which rely on fuel) and excavation activities, among others. (Refer to section 5.3.1.3)
1992	Rio de Janeiro Convention on Biological Diversity.	Covered by Law No. 360 dated 11th August 1994.	This project should abide by this convention to avoid or control activities that may pose a threat on biodiversity at all levels, since improvement of roads sometimes leads, directly or indirectly, to the loss and degradation of natural habitats and biodiversity (refer to section 5.3.1.6).

Republic of Lebanon - Council for Development and Reconstruction

Dar Al Handasah Nazih Taleb & Partners

Table 2-12 Labors conventions

ILO Convention	Name	Entry into force	Ratification Date	Description	Relevance to Project
ILO no. 29	Convention Concerning Forced or Compulsory Labor	01/05/1932	25/06/1977	Its object and purpose are to suppress the use of forced labor in all its forms irrespective of the nature of the work or the sector of activity in which it may be performed. With some exceptions such as military service.	This project should abide by this convention to protect employees from being forced into any type of work activity that they do not want to engage in.
ILO no. 105	Abolition of Forced Labor Convention	17/01/1959	25/06/1977	Aims at the elimination of forced labor and cancels certain forms of forced labor still allowed under the Forced Labor Convention of 1930	This project should comply with the guidelines of this convention in order to protect employees from being forced into any type of work activity without their will.
ILO no. 111	Discrimination (Employment and Occupation) Convention	15/06/1960	25/06/1977	Enable legislation which prohibits all discrimination and exclusion on any basis including of race/color, sex, religion, political opinion, national or social origin in employment.	This project should abide by this convention to ensure a healthy environment between the employees and between the employer and employees in the work place by enforcing equality and respect between them.
ILO no. 122	Employment Policy Convention	09/07/1965	25/06/1977	Aim at ensuring that there is freedom of choice of employment and the fullest possible opportunity for each worker to qualify for, and to use his skills and endowments in, a job for which he is well suited, irrespective of race, color, sex, religion, political opinion, national extraction or social origin.	This project should comply with the guidelines of this convention to ensure that employees are given the right opportunities, based on their qualifications, irrespective of their origin, affiliations.
ILO no. 138	Minimum Age Convention for Admission to Employment and Work	19/06/1976	25/06/1977	It stipulates that States should progressively raise the minimum age to a level consistent with the fullest physical and mental development of young people. It establishes 15 as the minimum age for work in general and 18 as the minimum age for hazardous work.	This project should abide by this convention in order to abolish the employment of children below the specified minimum age.

Geoflint s.a.r.l, Lebanon - P-37 -

3. Description of the Proposed Project

The first element of the REP includes the rehabilitation and maintenance of primary, secondary, and tertiary roads, including road safety and spot improvements. As mentioned before, the subject of this report is the selected roads for rehabilitation in Zahle Caza.

Three roads with a total length of 26.05 km will be rehabilitated in Zahle caza (Table 3-1).

Table 3-1 Roads to be rehabilitated within Zahle Caza

Caza	_	oad ode	Cadastral Borders	Length (km)	Road Classification (refer to Figure 3-1)	
	3	a	Zebdol – Makse – Kab Elias	4.5	Primary	
	3b	1	Anjar	5.55	Secondary & Local	
	30	2	Anjar – Mejdel-Anjar	3.33	Secondary & Local	
Zahle		1	Talabaya – Chtaura			
	3c	2	Chtaura – Jditah – Makse	16.0	International & Local	
	30	3	Chouberkie Tabet – Jditah	10.0	international & Local	
		4	Talabaya			

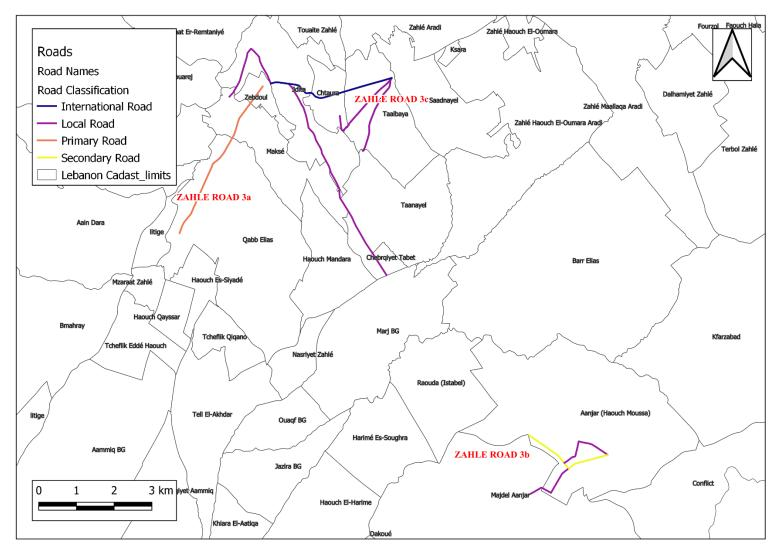
Road and Employment Project (REP)

Republic of Lebanon - Council for Development and Reconstruction

Dar Al Handasah Nazih Taleb & Partners

ESMP Report Zahle Caza

Figure 3-1 Classification of road segments among Zahle roads



Source: & Dar Al Handasah Nazih Taleb & Partners, processed by Geoflint, 2020

Geoflint s.a.r.l, Lebanon - P-39 -

3.1 Roads Location and Classification

3.1.1 Zahle R3a (Zebdol – Makse – Kab Elias)

Zahle R3a is located in Zahle Caza and consists of a single alignment that has a total length of 4.5 km. It starts at Zebdol at an elevation of 940 m, varies slightly to reach Makse at a maximum elevation of 944 m, then descends from there as it reaches Kab Elias, ending at its lowest point at an elevation of 883 m.

The road is classified as a primary road that passes through commercial areas, where primary roads have a roadway width varying between 8 m and 10 m, as shown in Table 3-2. Refer to Figure 3-1 for road classification and Figure 3-2 for the road alignment.

Table 3-2 American Association of State Highway and Transportation Officials (AASHTO) Road Classification

Classification	Width (m)
International Roads	10-14
Local Roads	4-6
Primary Roads	8-10
Primary Roads (highways)	10-14
Secondary Roads	5-8

Source: AASHTO, 2018

3.1.2 Zahle R3b (Anjar – Mejdel-Anjar)

Zahle R3b is located in Zahle Caza and consists of two sections, intersecting at Anjar, that have a combined length of 5.55 km.

- Section 1 is a short segment within Anjar. It starts at an elevation of 885 m and keeps ascending until it ends at an elevation of 915 m.
- Section 2 starts at Anjar (at 905 m), descends slightly to reach an elevation of 883 m, then re-ascends from there to reach a maximum elevation of 922 m and finally ends at Mejdel-Anjar (at 914 m).

The road is classified as a secondary road for approximately 2.5 km and as a local road for the remaining part (Figure 3-1). Refer to Figure 3-3 for the road alignment.

3.1.3 Zahle R3c (Talabaya – Chtaura – Jditah – Makse – Chouberkie Tabet)

Zahle R3c located in Zahle Caza and consists of four sections that have a combined length of 16.0 km.

- Section 1 starts at Talabaya (at 890 m), descends slightly to its minimum elevation of 886 m, ascends to reach its maximum of 909 m, then varies slightly until it ends at Chtaura (at 902 m).
- Section 2 starts at Chtaura (at 916 m), descends slightly to 907 m, then continues upward, passing through Jditah, and ends in Makse (at 1021 m)

- Section 3 starts at Chouberkie Tabet (at 866 m) and ascends until it ends in Jditah (at 929 m).
- Section 4 is located in Talabaya. It starts at an elevation of 908 m, ascends to an elevation of 919 m and then descends slightly to end at 916 m.

The road is classified as an international road for approximately 2 km and as a local road for the remaining part (Figure 3-1); it passes through urban and rural areas. Refer to Figure 3-2 for the road alignment.

3.2 Project Activities

3.2.1 Zahle R3a

The road cross sections and safety conditions assessment are provided in a separate technical report provided by the engineers (Dar Al Handasah Nazih Taleb).

In summary, the improvement of this section requires to transfer this road from single carriage way to dual carriage way by providing a median separation.

A lack of safety barriers is observed at some locations. The need to provide a median separation and to improve the intersections is urgent. The absence of signing and marking all over the road is well noticed. Lighting rehabilitation is also needed throughout the road's length.

As for pavement conditions, milling and overlay is required all throughout the road length.

For relevant data regarding this road, refer to Table 3-4 and Figure 3-2.

The legend for abbreviations used in Figures 3-2 and 3-3 is displayed in Table 3-3 below.

Table 3-3 Legend for work station activities

Abbreviation	Description
P.R.C.	Pavement Reconstruction
M&O	Milling & Overlay
О	Overlay
E.C.	Edge Curb Construction
S.B.	Safety Barrier Construction
e	Retaining Wall Construction
F.W.	Foot Wall Construction
C.C.C.	Covered Concrete Channel Installation
SR	Steel Guard Rail

ESMP Report Zahle Caza

Road and Employment Project (REP)
Republic of Lebanon - Council for Development and
Reconstruction
Dar Al Handasah Nazih Taleb & Partners

Table 3-4 Existing road condition survey – Zahle R3a

Beg	End	Cadaster Location	Road Classification	Urban / Rural	Existin g Road Width (m)	Single / Dual Carriageway	Traveled Way Width (m)	Cross- Sections Assessment	Pavement Assessment	Road Safety Assessment
0+000	0+900	Zebdol	Primary	Urban	≈ 12	Single	≈ 12	Median separation is	Milling & Overlay	Need safety barriers at some
								required	,	locations
0+900	1+600	Makse	Primary	Urban	≈ 12	Single	≈ 12	Median	Milling &	Need safety
								separation is	Overlay	barriers at some
								required		locations
1+600	3+400	Kab Elias	Primary	Urban	≈ 12	Single	≈ 12	Median	Milling &	Need safety
								separation is	Overlay	barriers at some
								required		locations
3+400	4+100	Kab Elias	Primary	Urban	≈ 14	Single	≈ 14	Median	Milling &	Need safety
			-					separation is	Overlay	barriers at some
								required		locations

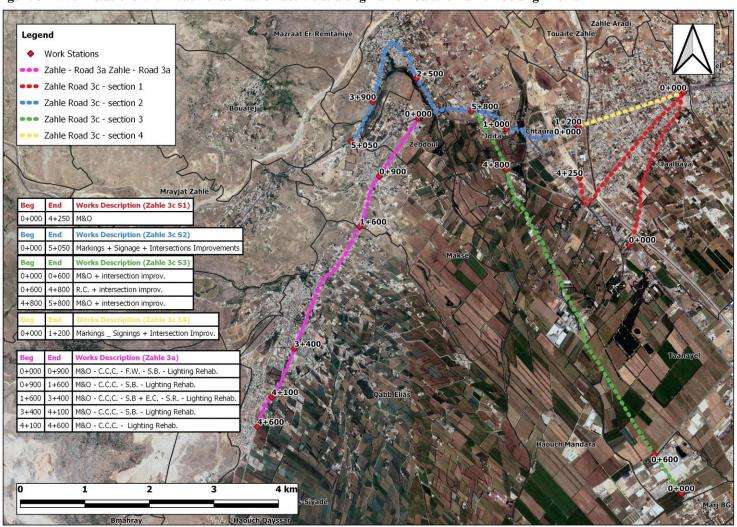
Source: Dar Al Handasah Nazih Taleb & Partners

Geoflint s.a.r.l, Lebanon - P-42 -

ESMP Report Zahle Caza

Road and Employment Project (REP)
Republic of Lebanon - Council for Development and
Reconstruction
Dar Al Handasah Nazih Taleb & Partners

Figure 3-2 Work stations with road rehabilitation activities along Zahle R3a and Zahle R3c alignments



Source: Geoflint s.a.r.l. & Dar Al Handasah Nazih Taleb & Partners, 2020

Geoflint s.a.r.l, Lebanon - P-43 -

Road and Employment Project (REP)
Republic of Lebanon - Council for Development and
Reconstruction
Dar Al Handasah Nazih Taleb & Partners

3.2.2 Zahle R3b

In summary, some parts of section 2 have a very narrow width (around 4m). The improvement of this section requires widening the existing road which necessitates new expropriation. However, the existing project is limited to road rehabilitation which excludes road widening activities.

The improvement of road safety condition consists of the improvement of all intersections and the construction of some safety barriers. Also, the absence of signing and marking all over the road is well noticed. The rehabilitation of drainage channels and lighting is required as well.

As for pavement conditions, section 1 requires milling & overlay throughout its length. Section 2 requires pavement reconstruction mostly at the section between 1+600 and 3+200, and requires milling & overlay for the remaining parts.

For relevant data regarding this road, refer to Table 3-5, Table 3-6, and Figure 3-3.

Road and Employment Project (REP)

Republic of Lebanon - Council for Development and Reconstruction

Dar Al Handasah Nazih Taleb & Partners

ESMP Report Zahle Caza

Table 3-5 Existing road condition survey – Zahle R3b section 1

Beg	End	Cadaster Location	Road Classification	Urban / Rural	Existin g Road Width (m)	Single / Dual Carriageway	Traveled Way Width (m)	Cross- Sections Assessment	Pavement Assessment	Road Safety Assessment
0+000	1+353	Anjar	Secondary	Urban	≈ 17	Dual	10	Sidewalk Rehabilitatio n	Milling & Overlay	Intersection improvement

Source: Dar Al Handasah Nazih Taleb & Partners

Table 3-6 Existing road condition survey – Zahle R3b section 2

Beg	End	Cadaster Location	Road Classification	Urban / Rural	Existin g Road Width (m)	Single / Dual Carriageway	Traveled Way Width (m)	Cross- Sections Assessment	Pavement Assessment	Road Safety Assessment
0+000	0+700	Anjar	Local	Urban	≈ 6	Single	≈ 6	-	Milling & Overlay	Intersections improvement
0+700	1+100	Anjar	Local	Urban	≈ 16	Single	≈ 16	-	Reconstructi on and M&O	Intersections improvement, footwall & safety barriers
1+100	1+600	Anjar	Local	Rural	3 – 5.5	Single	3.5	Critical Width	Reconstructi on	Intersections improvement & safety barriers
1+600	2+700	Anjar	Secondary	Rural	≈ 10	Single	≈ 10	-	Milling & Overlay	Intersections improvement & safety barriers
2+700	3+200	Anjar	Local	Rural	≈ 7	Single	≈ 7	-	Milling & Overlay	Intersections improvement & safety barriers
3+200	3+500	Anjar	Local	Rural	≈ 7	Single	≈ 7	-	Milling & Overlay	Intersections improvement
3+500	4+145	Anjar	Local	Rural	5 – 5.5	Single	5 – 5.5	Critical Width	Milling & Overlay	Intersections improvement & safety barriers

Source: Dar Al Handasah Nazih Taleb & Partners

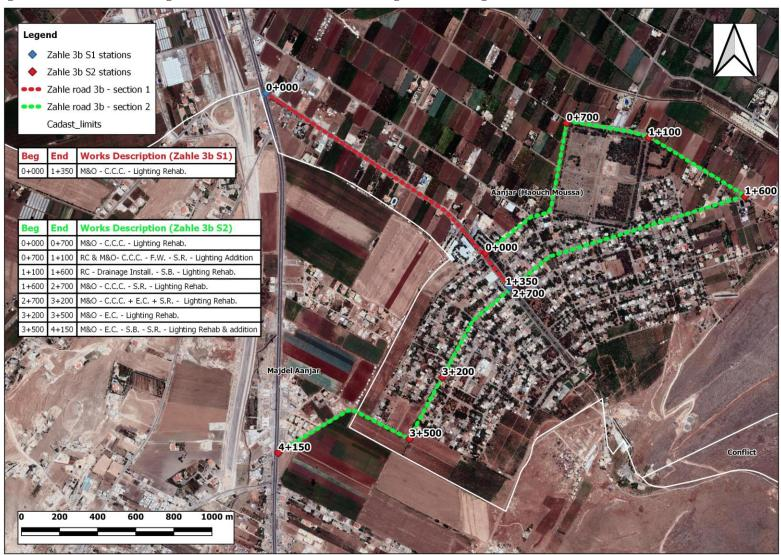
Geoflint s.a.r.l, Lebanon - P-45 -

Road and Employment Project (REP) ESMP Report Zahle Caza

Republic of Lebanon - Council for Development and Reconstruction

Dar Al Handasah Nazih Taleb & Partners

Figure 3-3 Work stations along with road rehabilitation activities along Zahle R3b alignments



Source: Geoflint s.a.r.l. & Dar Al Handasah Nazih Taleb & Partners, 2020

- P-46 -Geoflint s.a.r.l, Lebanon

3.2.3 Zahle R3c

In summary, a part of section 3 located between has a very narrow width (around 4.5m). The improvement of this section requires widening the existing road, which necessitates new expropriation. However the existing project is limited to road rehabilitation which excludes road widening activities. Most of the road's sections are classified as local except for section 4 and a part of section 2 which are considered as international roads. Sections 1, 2, and 4 are considered urban roads while section 3 is considered as rural. Also, most of the road has a single carriageway except for section 4 and a small part of section 2 (0+500 to 1+000) which have a dual carriageway.

Safety improvements mainly consists of markings, signage, and intersection improvements.

As for pavement conditions, milling and overlay are required only on sections 1 and 3.

For relevant data regarding this road, refer to Table 3-7, Table 3-8, Table 3-9, Table 3-10, and Figure 3-2.

ESMP Report Zahle Caza

Road and Employment Project (REP)
Republic of Lebanon - Council for Development and
Reconstruction
Dar Al Handasah Nazih Taleb & Partners

Table 3-7 Existing road condition survey – Zahle R3c Section 1

Beg	End	Cadaster Location	Road Classification	Urban / Rural	Existin g Road Width (m)	Single / Dual Carriageway	Traveled Way Width (m)	Cross- Sections Assessment	Pavement Assessment	Road Safety Assessment
0+000	2+025	Talabaya	Local	Urban	7	Single	7	-	Milling & Overlay	-
2+025	3+700	Talabaya	Local	Urban	7	Single	7	-	Milling & Overlay	-
3+700	4+252	Chtaura	Local	Urban	≈ 12	Single	6	-	Milling & Overlay	-

Source: Dar Al Handasah Nazih Taleb & Partners

Table 3-8 Existing road condition survey – Zahle R3c Section 2

Beg	End	Cadaster Location	Road Classification	Urban / Rural	Existin g Road Width (m)	Carriageway	Traveled Way Width (m)	Cross- Sections Assessment	Pavement Assessment	Road Safety Assessment
0+000	0+500	Chtaura	Local	Urban	≈ 11	Single	≈ 7	-	Good condition	Intersection improvements-
0+500	1+000	Chtaura	International	Urban	≈ 22	Dual	≈ 22	-Chtaura Intersection	Good condition	Need pedestrian barrier
1+000	1+350	Chtaura	International	Urban	≈ 20	Single	≈ 20	Critical Width (High traffic volume)	Good condition	Intersection improvements-
1+350	2+500	Jditah	International	Urban	≈ 15	Single	≈ 15	-	Good condition	Intersection improvements-
2+500	3+600	Jditah	Local	Urban	6.5 – 7	Single	6.5 – 7	-	Good condition	Intersection improvements-
3+600	5+000	Jditah	Local	Urban	7 – 8.5	Single	7 – 8.5	-	Good condition	Intersection improvements-

Source: Dar Al Handasah Nazih Taleb & Partners

Geoflint s.a.r.l, Lebanon - P-48 -

ESMP Report Zahle Caza

Road and Employment Project (REP)
Republic of Lebanon - Council for Development and
Reconstruction
Dar Al Handasah Nazih Taleb & Partners

Table 3-9 Existing road condition survey – Zahle R3c Section 3

Beg	End	Cadaster Location	Road Classification	Urban / Rural	Existin g Road Width (m)	Single / Dual Carriageway	Traveled Way Width (m)	Cross- Sections Assessment	Pavement Assessment	Road Safety Assessment
0+000	0+600	Chouberkie	Local	Rural	4 - 5	Single	4 - 5	Critical	Milling &	Intersection
		Tabet						Width	Overlay	improvements-
0+600	5+000	Chouberkie	Local	Rural	4 - 5	Single	4 - 5	Critical	Reconstructi	Intersection
		Tabet						Width	on	improvements-
5+000	5+800	Jditah	Local	Rural	8 - 10	Single	8 - 10	-	Milling &	Intersection
									Overlay	improvements-

Source: Dar Al Handasah Nazih Taleb & Partners

Table 3-10 Existing road condition survey – Zahle R3c Section 4

Beg	End	Cadaster Location	Road Classification	Urban / Rural	Existin g Road Width (m)	Single / Dual Carriageway	Traveled Way Width (m)	Cross- Sections Assessment	Pavement Assessment	Road Safety Assessment
0+000	1+190	Talabaya	Inernational	Urban	≈ 20	Dual	≈ 20	-	Good condition	Markings, Signing, and Intersection improvement

Source: Dar Al Handasah Nazih Taleb & Partners

Geoflint s.a.r.l, Lebanon - P-49 -

3.3 Contractor's Equipment and Materials

The contactor's equipment needed for the rehabilitation activities are presented in Table 3-11. The quantities of raw materials to be used during the rehabilitation phase are presented in Table 3-12).

Table 3-11 Contractor's Equipment to be used

Contractor's Equipment					
Description	No				
Excavator	3				
Shovel	3				
Bob cat	4				
Pick-up	4				
Truck	6				
Water tank	4				
Steel roller	3				
Conc. transit mixer	3				
Asphalt cutter	4				
4x4 Vehicles	4				
Vehicles	6				
Plate compactor	6				
Asphalt Paver	1				
Jack Hammer	3				

Table 3-12 Quantities of main materials to be used during the whole period of the rehabilitation works

Material	Unit	Quantity
Sub-base and base Course	m^3	14,310
Bituminous Material	m^3	25,280
Reinforced Concrete	m^3	5,830
Clearing and Grubbing	m^2	700
Lighting Columns	Number	54
Lighting Brackets	Number	95

3.4 Site Rehabilitation Staffing

It is estimated that rehabilitation works for Zahle roads will require a total of 18 months (with 12 months defects liability period subsequent to end of works). Moreover, around 159 workers will be involved in rehabilitation activities. These workers must be hired preferably from the surrounding local communities (including Syrian laborers that reside in the concerned project areas) (Table 3-13)

Table 3-13 Contractor's Personnel

Contractor's Personnel					
Project Manager	1				
Civil Engineer	4				
Surveyor	4				
Foreman	4				
Watchman	4				
Skilled labor	25				
Labor	70				

- P-50 -Geoflint s.a.r.l, Lebanon

Steel fixer	9
Carpenter	9
Operator	25
Office boy	4
Total	159

3.5 Site Facilities & Infrastructure

The Project site will not include any facilities on-site including site offices for Engineers and for the Contractor, laborers camps, lodging on site, containers, power generators and repair garages.

During the work implementation, the Contractor will have to rent a flat located in the Project area to serve as a Project Offices. These offices will be used by the Contractor Engineers, technical skilled workers and Supervising Consultants. The flat will be equipped with toilet, kitchen (including drinking water and appliances), lockers and other supplies needed for the daily administrative activities. It might also serve as a meeting point for all Project workers at the start and end of their shifts.

The work implementation will also require unskilled workers (laborers) needed to perform earthworks on-site. The Contractor will be encouraged to hire laborers from the local community living in the Project area. During working hours, laborers will be entitled with a one-hour break on-site. Usually, every laborer brings from home his own food and drinking water. The on-site rest point will be decided by the Contractor at the time of works.

The Contractor will have to service the on-site with portable cabin toilet. The porta cabin will be mobile and its placement depends on the length of the work zone. Accordingly, the Contractor will have to move it based on the progress of rehabilitation works. The Contractor should link the porta cabin toilet to the existing wastewater network. In case the network is not available within the work zone, the Contractor will need to link it to a polyethylene storage tank and the Supervising Consultant shall inspect it on a regular basis and ensure the application of proper mitigation measures.

For vehicles and equipment, the Contractor will have to rent a land within the Project area. This land should be fenced and used for parking purpose only. The Contractor shall not perform any repair on site and is obliged to execute vehicles and equipment maintenance in a repair shop preferably located within the Project area.

4. Description of the Environment and Social Context

The environmental and social baseline assessment is a key component in any ESMP study. This assessment will grant an initial assessment of all existing phenomena and conditions in the study area and within the area of influence before the implementation of the project. The aim is to identify key environmental and social issues/impacts that need to be mitigated and monitored during project implementation.

4.1 Physical Environment

4.1.1 Topography

Roads under consideration are Zahle R3a, R3b, and R3c located in Zahle caza. The variation in elevation of the vertical alignments are shown in Table 4-1 and the elevation contour lines are shown in Annex 1 in Figure A, Figure B, Figure C.

Zahle R3a&3c are separated from Zahle R3b by the Zahle valley or also known as the Bekka level valley which hosts the Litani river. Zahle R3a&Rc are overlooking Mount Lebanon west of the valley at an average elevation of 920 m and Zahle R3b overlooks Anti-Lebanon mountains located east of the valley at an average elevation of 893 m. The town separating the two roads is Bar Elias village at a level elevation of ~870 m.

Table 4-1 Mean sea elevations of Zahle Roads (R3a, R3b, and R3c)

Road Name	Altitude approximate range (m)	Average elevation (m)		
Zahle R3a	883 – 944	921		
Zahle R3b	885- 915	893		
Zahle R3c	886 – 1,021	923		

4.1.2 Geology

The geology of the studied roads was investigated for outcropping formations, subsurface stratigraphy, structure (faults, folds, seismic, etc.), hydrogeology (groundwater and sea water intrusions) and hydrology (surface water).

The outcropping lithological formations in and around the study area belong to the Quaternary, Cretaceous, and Jurassic geological time periods (Figure D, Figure E, and Figure F in Annex 1)

Zahle 3a

The road falls on Cretaceous and Quaternary formations shown in Table 4-2:

Table 4-2 Geological outcrops exposed along Zahle R3a

14020 (seorogrems outer ops	enposed arong name rea
Geology	Name	Description

C _{2a1}	Abey Formation, Lower Aptian	Clastic: mixture of clay, sand and calcareous material in varying proportions forming clay, sandy clay, marl, marly limestone etc. The calcareous material may be slightly to moderately indurated. Where marl prevails, its fresh color is bluish, weathering to creamish brown. This formation can reach 125 meter in thickness.
C _{2a2}	Mdeirej Limestone, Lower Aptian	Karstic, massive marine depositional environment Limestone forming a prominent cliff, which often used as a marker bed. Transition with the Abey Formation consists of three layers of green clay intercalating limestone. This formation is outcropping to the East of the site and it can reach 45 meter in thickness.
C _{2b}	Hammana Formation, Upper Aptian	Marl intercalated with marly Limestone with thick layers of Sand on top; layers of ferro-oolitic limestone sometimes overlie the sand. This formation can reach 20 meter in thickness
C ₃	Hammana Formation, Albian	Green Marl (containing glauconite) intercalated with thick layers of marly Limestone forming cliffs 3 - 4 m in height; may contain some thin sand layers in the lower part of the formation. This formation can reach 150 meter in thickness.
C4	Sannine Limestone, of Cenemonain age	(C ₄); this unit is divided into three subunits: C _{4a} : Dolomitic Limestone, within this formation, geodes of different sizes filled or voided can be recorded. Thickness of this unit is about 300 meters. C _{4b} : Bluish marl and shale containing crystals of quartz, chert nodules and bands form. Thickness of this unit is about 100 meters. C _{4c} : Limestone and dolomitic limestone white to brown in color. Limestone is highly karstified. Thickness of this unit is about 300 meters.
Q	Quaternary formation belonging to the Quaternary age	This formation can reach a thickness of 100 m and typically consists of sandy beaches, detrital LS, conglomerates, volcanic coastal or alluvial deposits

Source: Dubertret, (1945)

Zahle 3b

This road mostly falls on the quaternary formation (Q) explained in Table 4-2.

Zahle 3c

This road passes mostly through a quaternary formation (Q), and the remaining part alternates between the Sannine Limestone (C₄), Zahle Lacustrine Marl (mL), and eboulis deposits; which consist of quaternary and conglomerate materials.

4.1.3 <u>Hydrogeology</u>

Geological units can be defined as aquifer or aquiclude in terms of storing and transmitting water, and these types depend on the geological environment in which they occur.

Geoflint s.a.r.l, Lebanon - P-53 -

Road and Employment Project (REP)

Republic of Lebanon - Council for Development and Reconstruction

Dar Al Handasah Nazih Taleb & Partners

An aquifer can be subsurface rock or sediment unit that is porous and permeable high enough that it stores and transmits useful quantities of water. Aquifers are divided into the following categories:

- > Confined: overlain by an impermeable rock unit,
- ➤ Unconfined: that is not overlain by an -impermeable rock unit, where the water in this aquifer is under atmospheric pressure and is recharged by precipitation that falls on the land surface directly above the aquifer,
- riangleright or Semi-confined: partially confined, or overlain, by gravel, sand, silt or soil layers of low permeability through which recharge and discharge can still occur.

Aquiclude is a geological formation which, although porous and capable of absorbing water, does not permit its movement at rates sufficient to furnish an appreciable supply for a well or spring. Alternatively, it could be an impermeable body of rock or stratum of sediment that acts as a barrier to the flow of groundwater.

The study area is characterized by the presence of aquifer, aquiclude and open semi-aquifers within the various formations as shown in Figure G, Figure H, and Figure I.

- Aquifers in the area are Sannine Limestone (C₄) and Mdeirej Limestone, Lower Aptian (C_{2a2}). The limestone formation forms a main part to the study area and is the most important karstic system in the study area characterized by a significant amount of groundwater flowing in channels, faults and fractures. These fractures include solution joints, solution pits, lapiaz, grooves and sinkholes. Cavities in the rocks are often filled with calcite and cave deposits.
- Aquicludes formations along the area are the Hammana Formation, Albian (C₃) and the Quaternary and marly deposits. These deposits constitute an aquiclude due to the presence of marls and marlstones with low hydraulic conductivity. However, low to medium discharge springs are present in this formation.
- ➤ Semi-Aquifers in the area are the Chouf Sandstone (C₁), Abey Formation, Lower Aptian (C_{2a1}) and Hammana Formation, and Upper Aptian (C_{2b}), which is composed of sand, with very high permeability, and clay, with low permeability are present within these deposits. In relation to permeability and porosity, there are no important fractures or joints within these formation that is why they are classified as a semi-aquifer.

In the context of streams and richness of the subsurface, all of the roads are of major concerns. The area harboring the three roads is extensively rich in winter drainage channels that discharge into the downstream "Litani" river. Moreover, several springs such as Chtaura, Ain el Barake, and Anjar are in close proximity of the road alignments.

The roads fall mostly on an a low transmissivity subsurface (represented as 16 and 9) in the Figure G, Figure H, Figure I, (in Annex 1) and explained in Table 4-3, however, due the presence of a large number of winter channels and springs, the roads are considered sensitive and any spillages from the rehabilitation activities are highly likely to cause adverse impacts of the surface and subsurface water quality.

Road and Employment Project (REP)

Republic of Lebanon - Council for Development and Reconstruction

Dar Al Handasah Nazih Taleb & Partners

Table 4-3 Legend of the hydrogeology maps shown in Figure G, Figure H, Figure I in Annex 1

Geology Class	UNDERGROUND SHEETS OF WATER IN KARSTIC FORMATIONS		LITHOLOGIE FACIES	AGE	FLOWS OF the SOURCES I/sec.	PROBABLE INSTANTANEOUS FLOWS OF THE WORKS I/sec.	Transmissivity m²/sec
1			Massive limestones and dolomitic limestones with intercal. marls Thickness: >1000 m.	Jurassic Bathonien- Portlandien	<100 100-1000 >1000	>100	10 ⁻² ≤ T≤1 Generally high
2	Wide and rich watertable		Limestone regularly bedding Thickness: 800 à 1000 m.	Cretaceous Cénomanien- Turonien	<100 100-1000 >1000	>100	$10^{-2} \le T \le 1$ Generally high
6	Wide water table IN GROUP KARSTIC FORMATIONS		Limestone, marl Thickness: 100 to 300 m.	Nummulitique Eocene	<100	<50	$10^{-4} \le T \le 10^{-3}$ Poor
7	OUS IONS	Water Table	Coarse conglomerate torrential - marly conglomerates Thickness: 500 to 600 m.	NEOGENE Miocene & Pliocene (facies continental)	<100 or Discharges Diffuse Disperse	<30	<10 ⁻³ Poor or changin
9	IN POROUS FORMATIONS	extended	Silt and "terra rossa" Thickness: 600 m.	Quaternary	Diffuse Discharge	<10	Poor with weak very changing
10	I	Local or discontinuous water table	Sandstone Thickness : 150 à 250 m.	Cretaceous	<10	<10	$10^{-5} \le T \le 10^{-4}$ Poor with weak
16	WITHO	GENERALLY OUT WATER OR A VERY	Alternations of clay-sandy, limestone beds and marl Thickness: 300 to 400 m.	Cretaceous Aptien_Albien	<5 (Sources intermittent)	<5	Weak with very weak
17	LOCA	AL WATER TABLE	Marl and marl- limestone thickness: 100 to 200 m.	Cretaceous Cenomanian and Eocene base	-	Very weak	Very weak

Geoflint s.a.r.l, Lebanon - P-55 -

4.1.4 Climate and Meteorology

The climate and meteorological parameters play a vital role in transport and dispersion of pollutants in the atmosphere. Thus, the collection and analysis of meteorological information, including primarily precipitation, ambient temperature, wind direction and speed, are essential data for adequately assessing environmental impacts. The most significant meteorological parameters that influence the direct environmental impacts at the proposed project are: wind due to its ability to carry dust and odors to nearby communities; and precipitation due to its ability to enhance the infiltration of accidental spills and contaminated rehabilitation wastewater within the area depending on site operation procedures. Meteorological data are obtained either from the closest available stations and whenever not available satellite data are used and referenced in the text.

Zahle R3a&3b

Precipitation rates

Precipitation in the summer season between the month of June and September are negligible (~7.1 mm) along the road. The highest precipitation is recorded in January with an average value of 155 mm and the total annual precipitation is approximately 726 mm. Refer to Figure J in Annex 1.

Temperature (Land Surface)

The hottest month in the area is August (29.3 °C) and coldest month is January (3.6 °C). Fluctuations in the temperature values are shown in Figure K in Annex 1.

Zahle R3c

Precipitation rates

Precipitation in the summer season between the month of June and September are negligible (~4.8 mm). The highest precipitation is recorded in January with an average value of 122 mm and the total annual precipitation is 580 mm. Refer to Figure L in Annex 1.

Temperature (Land Surface)

The hottest month in the area is August (30.8 °C) and the coldest month is January (2.5 °C). Fluctuations in the temperature values are shown in Figure M in Annex 1.

Wind Records

Several weather monitoring stations are distributed all over Lebanon. However, many stations have malfunctioned over the years due to lack of maintenance. In addition, the data is not freely or easily available due to various logisctical reasons.

In the context of Zahle caza, the available data is monthly wind speed and direction taken from Zahle weather monitoring station between year 1971 and 2000 (refer to Figure N and Figure O).

During fall and winter seasons, the area is influenced by strong winds that can reach speeds as high as 31 m/s. Periods of calm wind usually occur during April till June with an average high speed of 8.6 m/s. The dominant wind direction blows from the south-west towards the North-East.

4.1.5 **Air quality and Noise**

Air Quality

Air quality is an essential component in assessing social wellbeing and health status of a community. Developing baseline information will help in comparing the impacts of the project relative to the existing conditions. Ambient air quality data was gathered from the UNDP project "Air quality assessment in an East Mediterranean country: the case of Lebanon" which is based at the Ministry of Environment. The UNDP/MoE monitors the criteria pollutants: Particulate Matter (PM), Ozone (O₃), Carbon monoxide (CO), Nitrogen dioxide (NO₂), Sulfur dioxide (SO₂) which are recognized by national and international organizations as good indicators of anthropogenic emissions.

Figure 4-1 Ambient Air quality cells for Zahle R3a and R3c (spatial resolution of 5 km) – values shown in Table 4-4



Source: MoE, 2020

Table 4-4 Ambient air quality in $\mu g/m^3$ for Zahle R3a and R3c (roads fall in cells 1, 2, 3, and 4) – refer to Figure 4-1

Cell ID	NO_2	O_3	PM_{10}	PM _{2.5}	SO_2	CO
1	23.268	73.842	18.430	16.288	12.938	452.357

2	43.305	55.852	21.374	19.222	19.689	930.581
3	42.241	57.167	22.490	20.202	21.271	746.403
4	49.486	51.182	24.795	22.450	25.116	945.190
Lebanese Ambient Air Quality standards, Decision 52/1	100	100	80	-	80	10,000
NAAQS, EPA	107.6	147.7	150	35	84.6	11,070
Exposure Duration	1 year	8 hours	24 hours	24 hours	1 year	8 hours

Source: MoE, 2019





Table 4-5 Ambient air quality in µg/m³ for Zahle R3b (road falls in cells 1 and 2) – refer to Figure 4-2

Cell ID	NO ₂	O ₃	PM ₁₀	PM _{2.5}	SO ₂	СО
1	20.102	75.077	17.288	15.252	10.378	404.524
2	13.618	82.089	16.473	14.423	8.719	307.149
Lebanese Ambient Air Quality standards, Decision 52/1	100	100	80	-	80	10,000
NAAQS, EPA	107.6	147.7	150	35	84.6	11,070
Exposure Duration	1 year	8 hours	24 hours	24 hours	1 year	8 hours

Source: MoE, 2019

Ambient air quality concentrations along all of the above Zahle roads comply or are within the national guidelines (Decision 52/1) and the international USEPA National Ambient Air Quality Standards (NAAQS) standards shown in last three rows of Table 4-5. Finally, from the values above, it could be said that the Zahle area hosts relatively clean air (having low concentration of criteria pollutants) when compared to other busy areas in Lebanon. In this context, harsher measures should be taken to control dispersion of fugitive dust during rehabilitation works.

Noise

Noise levels were measured at each of the road sections using a handheld decibel meter. The meter used is of type Nady DSM-1X Specs having an accuracy of ± 1.4 dB with a frequency range of 31.5 to 8,000 Hz.

Measurements were taken based on the working stations assigned by Dar Al Handasah Nazih Taleb. The schedule of the acoustic survey was planned based on availability of transportation, availability of the handheld decibel meter, availability of staff, and availability of time.

Zahle R3a

Results are reported in Table A (in Annex 1), showing minimum, equivalent continuous A-weighted sound level, maximum, allowable noise level according to Lebanese guidelines, and date and time of acquisition per road section. Measured sound exposure levels varied from as low as 45.7 decibels (dB) to as high as 84.9 (dB), where the equivalent continuous noise level (L_{eq}) varied between 60 (dB) and 69 (dB) along the whole road section. The road has an average L_{eq} of 65 (dB).

A study done in 2004 aimed at comparing magnitudes of different sound pressure values (dB) with the noise generated from an ordinary conversation (refer to Table D in Annex 1). In this context, on average, a person walking along this road will experience a sound magnitude of 65 (dB), which is approximately equivalent to the sound pressure generated by an ordinary conversation.

Zahle R3b

Similar to the above, measured sound exposure levels varied from as low as 41.4 decibels (dB) to as high as 84.6(dB), where the equivalent continuous noise level (L_{eq}) varied between 56.2 (dB) and 70.6 (dB) along the whole road section. The road has an average L_{eq} of 61 (dB). Refer to Table B (in Annex 1).

Similarly, with reference to Table D (in Annex 1), a person walking along this road will experience a sound magnitude of 61 (dB), which is equivalent to the sound pressure generated by an ordinary conversation.

Zahle R3c

Similar to the above, measured sound exposure levels varied from as low as 44.2 decibels (dB) to as high as 89.5(dB), where the equivalent continuous noise level (L_{eq}) varied between 60 (dB) and 72 (dB) along the whole road section. The road has an average L_{eq} of 66 (dB). Refer to Table C (in Annex 1).

On average, a person person walking along this road will experience a sound magnitude of 66 (dB), which is approximately twice as loud as an ordinary conversation (refer to Table D in Annex 1).

4.2 Biological Environment and Land use/Land Cover

In the context of this specific ESMP for road rehabilitation in Zahle Caza, the direct influence area concerns existing roads. Consequently, a rapid biological assessment has been carried out to draw the ecological profile of the adjacent areas to the concerned road, assess key habitats and flora diversity to identify those species endangered or IUCN-listed that are at added risk from the proposed project. This will serve the management plan and the mitigation measures that will be taken in order to reduce the project's potential impact on the local environment.

The assessment was based on field surveys and generated Land use/Land Cover (LULC) maps for each studied road (refer to Figure P, Figure Q, Figure R, Figure S, Figure T, Figure U and Figure V in Annex 1).

4.2.1 Field Survey

Dates, Methodology, and Limitations

Given the limited timeframe of this study, a single field visit was set for each road (not necessarily during the best period for field visits due to time limitations). The field investigation did not aim for an exhaustive inventory of the biodiversity of the project area but a general overview of present species (mainly flora) and habitats. This general approach allows the identification of the conservation status of the natural habitats.

Moreover, LULC maps were generated for each road and compiled with site visits observations with respect to adjacent key habitats to the concerned roads.

Walking transects were recognized to obtain an understanding of the vegetation communities in the area and record existing species. Knowing that a single visit is not enough, the study had to consider some species as potentially present. Moreover, it was difficult to perform a complete faunal survey. Thus, information on fauna does not only include the encountered species during the field visit, but also potential species were considered in this assessment (fauna listing was done only for roads that involve rich habitats). The potentiality of presence of a species was based on: (a) the occurrence of the species habitat; (b) observations of the species near the study area; (c) the fact that the study area is in the distribution range of the species; and (d) related scientific papers.

4.2.2 Evaluation Criteria

Various regulatory and scientific criteria allow organizing in a hierarchy the importance of habitats and species observed in a given area. These criteria include the endemism, rarity, the ecological importance (key species, specialized species, etc.); the biological status (migratory species, breeding species, etc.); and the biological susceptibility.

There is no list of protected species in Lebanon. The protected species are therefore considered based on international conventions for which Lebanon is part of and the IUCN Middle East red list.

In this assessment, the ecological value of species was based on their local ecological importance (distribution of species and degree of endemism (Tohmé and Tohmé, 2014) and IUCN classification).

4.2.3 Results

Zahle R3a (Zebdol – Makse – Kab Elias)

Project settlement

The studied Zahle R3a consists of one alignment that has a length of 4.5 km. It starts at Zebdol at an elevation of 940 m, varies slightly to reach Makse at a maximum elevation of 944 m, then descends from there as it reaches Kab Elias, ending at its lowest point at an elevation of 883 m. Hence, it covers a Middle Mediterranean zone (According to CORINE classification, this zone ranges from 500 to 1,000). The altitudinal range plays an important role in plant composition (Abi Saleh, 1996).

Natural Habitats, Flora, and Fauna

Key Habitats

The area surrounding the studied road does not involve any sensitive habitat or rich ecosystem. The road passes mainly by commerical and residential areas. In other words, the overall ecosystem is under clear anthropogenic influences (degraded due to human activities) and the vegetation cover on the roadsides is considerably low. Mostly vines border the studied road along with Pseudo Accacia and Cypress trees. In this context, the area does not provide an important habitat for a large variety of flora and fauna. Hence, no listing of flora and fauna is provided for this road. Expected dust exposure will mainly impact adjacent vines and crops.

More specifically, the main habitats that are concerned by the project fall into two types (agricultural and artificial areas) as per field visit and LULC map provided by the National Center for Scientific Research (2017).

Table 4-6 Key Habitats encountered along Zahle R3a. Refer to Figure P (in Annex 1).

Habitats types in LULC	Field visit observation
Map	
Agricultural Areas	Agriculture areasCultivated trees
Artificial areas	Rural settlementsUrban areas

Figure 4-3 Cultivated trees bordering Zahle 3a



Figure 4-4 Commercial and residential units adjacent to Zahle R3a



Zahle R3b (Anjar, Mejdel-Anjar)

Project settlement

Zahle R3b is located in Zahle Caza and consists of two sections, intersecting at Anjar that have a combined length of 5.55 km.

- Section 1 is a short segment within Anjar.
- Section 2 starts at Anjar and ends at Mejdel-Anjar.

The road is settled between 885 and 914 meters of altitude covering a typical Middle Mediterranean zone (zone ranges between 500 and 1,000), this zone is damaged by urban expansion.

Natural Habitats

The road passes through residential and commercial areas (artificial areas) as per field visit and the LULC map provided by the National Center for Scientific Research (Refer to Figure Q in Annex 1, 2017). In other words, the studied road involves a path that is already under anthropogenic influences. The road is mainly bordered by human settlements, industries, lines of cultivated trees, agricultural terraces or degraded ecosystems with low vegetation cover. In

this context, the area does not provide an important habitat for a large variety of fauna and flora. Hence, no listing of flora and fauna is provided for this road.

Figure 4-5 Residential units bordering Zahle R3b



Figure 4-6 Agricultural lands surrounding Zahle R3b



Zahle R3c (Talabaya - Chtaura - Jditah - Makse - Chouberkie Tabet)

Study Area

Project settlement

Zahle R3c located in Zahle Caza and consists of four sections that have a combined length of 16.0 km.

- Section 1 starts at Talabaya (at 890 m) and ends at Chtaura (at 902 m).
- Section 2 starts at Chtaura (at 916 m) and ends in Makse (at 1,021 m)
- Section 3 starts at Chouberkie Tabet (at 866 m) and ends in Jditah (at 929 m).
- Section 4 is located in Talabaya, starts at an elevation of 908 m and ends at 916 m.

According to CORINE classification, the studied area covers the Middle Mediterranean zone (zone ranges between 500 and 1,000).

Natural Habitats and Associated Flora

The main habitats encountered along Zahle R3c fall into three main types (agricultural areas, artificial areas, and wooded land (short segment) as per field visit (refer to Table 4-7) and LULC map provided by the National Center for Scientific Research (2017). Refer to Figure R and Figure S (in Annex 1).

Section 1: road from Taalbaya towards Chtaura comprises of residential areas, retail shops, community services (refer to Figure 4-7) and the last section of this segment is bordered by general bare lands.

Section 2: The road from Makse to Jdita is a local road bordered by residential areas at the start of Makse and wooded land (small segment of the road is bordered by cultivated pine trees) (Figure 4-8), few retail shops, community services and numerous residential areas. The studied road segment from, Jdita to Chtoura, is an international road that comprises of the Beirut-Damascus International road (Figure 4-9) followed by Chtoura-Zahle highway. This segment is dominantly bordered by retail shops and few residential areas.

Section 3: The segment of Zahle R3c staring at Jdita is surrounded by numerous agricultural sites (Figure 4-10), residential areas, industrial/business areas (Figure 4-11) and few commercial shops at the end of the road passing through Chouberkiye Tabet, which leads to Marj.

Section 4: Chtoura-Zahle highway (international road) which passes through Chtoura and Taalbaya. The road comprises of residential area, community services and small industrial/business areas (Figure 4-12).

Table 4-7 Key Habitats encountered along Zahle R3c (refer to Figure R and Figure S in Annex 1).

Habitats types in LULC Map	Field visit observations (
Wooded lands	 Open woodland with some scrubby vegetation Riparian thickets including next to springs.
Artificial areas	 Residential area (rural settlements, small retail shops, and cultivated trees including eucalyptus trees). Industrial areas

Figure 4-7 Community services and residential areas on Zahle R3c section 1



Figure 4-8 Small segment of a wooded land on Zahle R3c section 2



Figure 4-9 Beirut-Damascus International road Zahle R3c section 2



Figure 4-10 Agricultural lands on Zahle R3c section 3



Figure 4-11 Industrial area on Zahle R3c section 3



Figure 4-12 Residential areas and retail shops on Zahle R3c section 4



4.2.4 **Summary of Results**

The adjacent area to Zahle R3a does not involve any sensitive habitat or rich ecosystem. The road passes mainly by commerical and residential villages. In other words, the overall ecosystem is under clear anthropogenic influences (degraded due to human activties) and the vegetation cover on the roadsides is considerably low. Mostly vines border the studied road along with Pseudo Accacia and Cypress trees. Similarly, Zahle R3b and Zahle R3c pass through agricultural, residential and commercial areas and involves a path that is already under anthropogenic influences. The roads are mainly bordered by human settlements, industries, lines of cultivated trees, agricultural terraces or degraded ecosystems with low vegetation cover.

The criticality of Zahle R3a, R3b and R3c is linked to the presence of extensive winter drainage

channels that discharge into the downstream "Litani" river, and of surrounding springs that are in close proximity.

4.3 Socio-Economic Condition

This section describes the social and economic conditions of Zahle Caza where Zahle R3a, R3b, and R3c will be rehabilitated.

4.3.1 Relevant Caza Background

Demographic Profile

The surface area of Zahle district of Zahle is 425 km². According to the latest national report (MoPH, 2016), Zahle caza has a total population of 172,950 (excluding Syrians displaced), accounting for 4.03 % of the total national population. This district contains 509 places of worship, according to the International City/County Management Association (ICMA, 2011). Also, according to UNDP (2008), the overall headcount poverty within Zahle is 22%, compared to Lebanon's average of 27%. Moreover, according to IDAL (2019), the unemployment rate in the area is 6%.

Syrian Refugees

Approximately 189,831 Syrian refugees are registered in Zahle (UNHCR, 2017). Syrian refugees are generally spread out through different areas of the community. On the other hand, there are no Palestinian refugee camps in Zahle district.

Infrastructure

Due to the continuous increase in the overall population of El Zahle in the past few years and a decrease in the average precipitation levels over the past 30 years, the area continues to suffer from scarcity in water supply and inadequate water quality and sanitation services. The area, however, does have several wastewater treatment plants, namely in Ferzol, Zahle, Temnine Tahta, Ablah, and Anjar (FAO, 2016). Also, Joub Jennin Waste Water Treatment Plant is in close proximity to the project area.

Further, according to (MOE/UNDP/ECODIT, 2011), water network coverage is 88% while wastewater network coverage is 83%. As for solid waste management facilities, the only one in the area is Zahle landfill (EU/MoE/GFA, 2017). The district also includes 7 operational dumpsites controlled disposal sites with an approximate volume of 470,500 m³ and 2 non-operational dumpsites with an approximate volume of 10,000 m³ (MoE/UNDP, 2017).

The roads in Zahle are narrow, damaged and lack proper safety measures, hence increasing the risk of accidents (especially in Anjar village). Such deteriorating roads also hinder the easy access to the rural peripheries by limiting the mobility of the general population. Moreover, the absence of sufficient rainwater collection canals leads to often blocked roads during severe weather, mainly during the winter.

Healthcare Sector

Regarding health care facilities, Zahle caza consists of different facilities ranging from public and private hospitals, First Aid Stations (Lebanese Red Cross) and private clinics. The main healthcare centers in Zahle are: Khoury General Hospital, Tel Chiha Hospital, Hopital Libano Francais, Elias Hrawi Governmental Hospital, Tanayel General Hospital, Bekaa Hospital, Al Mayyas Hospital, Chtoura Hospital. There are, in total, 10 primary healthcare centers, 7 private hospitals, and 1 public hospital in Zahle district (MOPH, 2019).

None of the mentioned above centers are in close proximity to the roads under study, except for Mayyas and Bekaa hospitals, which are 38m and 134m away from Zahle 3c respectively.

Educational Sector

Several public and private schools are established in the project area. In fact, according to CRDP (2016), there are 53 public schools and 83 private schools in the district of Zahle. It is important to note some of the schools are in close proximity to the concerned roads, such as Kab Elias Official School (5 m away from Zahle R3a), Armenian Evangelical School (8 m away from Zahle R2b section 2), Eglise Notre Dame de L'annonciationare (7 m away from Zahle R3c section 2).

Economic Background

Zahle caza enjoys a strategic location in Lebanon's most renowned fertile lands. The agricultural activities present a strong income to the region. Grapes are the major product, with vineyards forming a prominent feature of the surrounding landscape. Moreover, the tourism industry is a major drive for the economic growth of Zahle due to its food heritage culture and beautiful scenery.

4.3.2 Road Sensitive Receptors

Sensitive receptors were collected during the field visits and previous surveys for similar projects. The data was analyzed using ArcGIS. Categories considered as sensitive receptors during road rehabilitation are schools, churches, hospitals, mosques, closest residential buildings, agricultural lands, and other archeological features (refer to Figure W, Figure X, Figure Y, Figure Z, Figure AA, and Figure BB and Figure CC in Annex 1).

The main sensitive receptors encountered along Zahle roads are presented as follows:

Zahle 3a

- Agricultural areas, bare surfaces in addition to dispersed residential units and retail shops from station 0+000 to station 1+600
- Residential agglomerations and retail shops and several sensitive receptors, for instance, Kab Elias Official School (5 m away) and a Mosque in Kab Elias (9 m) from station 1+600 to station 3+400.

- The last segment of the road, form station 3+400 to station 4+615 is bordered by residential units, agricultural lands and few sensitive receptors such as Al Farouq Grand Mosque (9 m away) and Municipality of Kab elias (15 m)
- Archeological site, Temple of Sun (375 m)

Zahle 3b

Zahle 3b section 1

- The road is mainly surrounded by agricultural lands in addition to dispersed residential units.
- The end segment of the road around station 1+353 is densely surrounded by residential and commercial areas,
- The road is not surrounded by other sensitive receptors such as schools and places of worship

Zahle 3b section 2

- ✓ Archeological site, "Anjar Citadelle" (refer to Figure 4-13), agricultural lands and few residential units between stations [0+000 1+600]
- ✓ Residential areas in addition to nearby sensitive receptors such as Armenian Evangelical School (8 m) from station 1+600 to station 4+145

Zahle 3c

Zahle 3c section 1

- The road segment starting form station 0+000 leading towards taalbeya is bordered by agricultural lands followed by residential areas. Bequa hospital is located in the surrounding area, however, it is 134 m away from the road.
- The highly affected sensitive receptor is Omar Bin Al Khattab Mosque (9 m) located in close proximity to station 2+050
- The road segment between stations [2+050 3+898] is surrounded by residential areas and retail shops. In addition, schools are located in the surrounding communities of the road and not directly along the borders of the road. The nearest sensitive receptor is Abou Bakr Al Seddiq Mosque, Taalbaya which is 25 m away from the road.

Zahle 3c section 2

- The road segment from station 0+500 to 2+500 is an international road, including Chtaura Zahle highway followed by Beirut-Damascus International road, dominantly bordered by retail shops and few residential areas.
- The highly affected sensitive receptors along the road are Eglise Notre Dame de L'annonciationare (7 m) and Al Mais hospital (38 m)

• The road segment from station 2+500 to station 6+000 is mainly surrounded by residential areas, and retail shops followed by a wooded land, almost at the end section of the road. Mar Gerges Church (10 m) is in close proximity to the road.

Zahle 3c section 3

Zahle R3c section is a rural area mainly bordered by agricultural lands, few dispersed residential units in addition to an industrial area at the middle of the road. Further, the road is not surrounded by other sensitive receptors such as schools, hospitals and places of worship.

Zahle 3c section 4

Zahle R3c section 4 is an international road, Zahle-Chtaura highway bordered by several retail shops and residential areas.

Further, the following tables summarize the nearby schools and places of worship surrounding the studied roads along with their respective distances.

Table 4-8 Relevant sensitive receptors encountered along and near Zahle Road 3a alignment

Name	Nearest Distance to Zahle road 3a (m)
Kab Elias Official School	5
Mosque in Kab Elias	9
Al Farouq Grand Mosque	9
School	10
Municipality of Kab Elias	15
Red Cross Kab Elias	20
Al Saydeh Orthodox Church (Our Lady Orthodox Church)	36
Al Khoutba Al Islamiyeh Mosque	55
Kab Elias Public School	67
Al Imam Abu Hanifeh Mosque	89
Kab Elias Mixed Public School	121
Kob Elias Old Mosque	143
Makse Village Old Mosque	153
Sayidat Al Rusl Sisters	208

Source: Geoflint s.a.r.l. survey results, 2019

Table 4-9 Relevant sensitive receptors encountered along and near Zahle Road 3b alignment

Name	Nearest Distance to Zahle road 3b (m)
Anjar Archaeological Site	6
Armenian Evangelical School	8
Evangelical Armenian Secondary School	30
Al Saydeh Church (Our Lady Church)	83
Anjar (Haouch Moussa) Evangelical Church	107
Armenian Evangelical Church	172

Source: Geoflint s.a.r.l. survey results, 2019

Table 4-10 Relevant sensitive receptors encountered along and near Zahle Road 3c alignment

Name	Nearest Distance to Zahle road 3c (m)			
Zahle 3c section 1				
Omar Bin Al Khattab Mosque	9			

Abou Bakr Al Seddiq Mosque, Taalbaya	25			
Averroes College Taalabaya	35			
Taalbaya Village Old Mosque	38			
Taalbaya Mixed Public Middle School	60			
Al Bekaa Hospital	134			
Taalbaya Public Secondary School	113			
Taalbaya Free School	139			
Saadnayel Mixed Public Middle School	195			
Zahle 3c section 2				
Eglise Notre Dame de L'annonciation	7			
Mar Gerges Church (St George Church)	10			
Jdita Village Mosque	15			
Al Mais Hospital	38			
Mar Mikhael Church (St Michael Church)	50			

Source: Geoflint s.a.r.l. survey results, 2019





4.3.3 Traffic Survey

For the purpose of road rehabilitation; which requires pavement analysis and design, a traffic survey was conducted by Dar Al Handasah Nazih Taleb & Partners. The survey focused on the gathering of baseline data for the existing road conditions, and the Average Daily Traffic (ADT) was the main parameter collected. In addition, the types of vehicles maneuvering the three roads were also examined.

The data collection program consists of automatic classified counts with wide range of traffic count conditions and road characteristics. All long road segments (more than 10 km) required more than one count station one at the beginning and at the end as well an intermediate location where this road link intersect with a higher rank road (example: Secondary intersecting with Primary) while for short road segments one classified count is carried out at the middle of the road link, which is defined as follow:

- For Primary roads, a link is defined as the road section between two consecutive intersections with primary or secondary roads.
- For secondary roads, a link is defined as the road section between two consecutive intersections with primary, secondary or tertiary roads.

The distribution of the Automatic Traffic Counts (ATC) Stations throughout Zahle caza is shown in Figure DD (in Annex 1).

Zahle R3a

One ATC station was installed along Zahle R3a in order to determine level of traffic. The ADT counts showed a minimum of 7,473, a maximum of 7,733, and an average of 7,603 vehicles per day (refer to Table E in Annex 1). Moreover, the type and classification of vehicles were determined, where it was revealed that a passenger car was the main vehicle type (82.1 %) maneuvering the road, followed by a four-tire truck (6 %) (refer to Table F in Annex 1).

Zahle R3b

Two ATC stations were installed along Zahle R3b in order to determine level of traffic. The ADT counts showed a minimum of 1,551, a maximum of 3,905, and an average of 2,884 vehicles per day (refer to Table E in Annex 1). Moreover, the type and classification of vehicles were determined, where it was revealed that a passenger car was the main vehicle type (88.1 %) maneuvering the road, followed by a four-tire truck (5.6 %) (refer to Table F in Annex 1).

Zahle R3c

Five ATC stations were installed along Zahle R3c in order to determine level of traffic. The ADT counts showed a minimum of 1,148, a maximum of 20,502, and an average of 9,382 vehicles per day (refer to Table E in Annex 1). Moreover, the type and classification of vehicles were determined, where it was revealed that a passenger car was the main vehicle type (86.8 %) maneuvering the road, followed by a motorcycle (7.1 %) (refer to Table F in Annex 1).

Road and Employment Project (REP)
Republic of Lebanon - Council for Development and
Reconstruction
Dar Al Handasah Nazih Taleb & Partners

Summary of Results:

The ADT values were determined in order obtain an idea about the level of traffic in each of the three Zahle roads. Clearly, given that a part of Zahle R3c is an international road passing through urban areas, it witnessed the highest traffic volume (maximum of 20,502 vehicles per day). On the other hand, the local sections of Zahle R3b and Zahle R3c witnessed the least traffic volume (minimum of 1148 vehicles per day). The remaining road, Zahle R3a, witnessed intermediate traffic counts relative to the former two roads, with an average of 7,603 vehicles per day.

Finally, it was shown that passenger cars were the main mode of transportation used, followed by motorcycles and four-tire trucks.

5. Potential Environmental and Social Impacts

The expected social and environmental impacts were assessed during both the rehabilitation and operation phases of the project (see more details about impacts assessment methodology in Annex 2). Regarding the operation phase, this assessment entails the "**Defects Liability Period**' during which the Contractor is responsible for maintenance activities.

Regarding the social assessment, potential beneficiaries of the project and the adversely affected groups, including Lebanese and Syrians involved in the project and/or living in the surrounding communities of Zahle R3a, R3b and R3c were considered in this assessment. Moreover, concerning refugee camps, during the site visits to Zahle R3a, R3b and R3c, refugee camps of vulnerable groups such as Syrians were not observed in close proximity to the project area (despite that informal tented settelments were reported in the area). As such, vulnerable groups are not expected to be negatifyely directly affected. Moreover, it is important to mention that rehabilitation and maintenance works in Zahle R3a, R3b and R3c will not require land acquisition, therefore, vulnerable groups along the roads to be rehabilitated in Zahle Caza will not be relocated.

5.1 Positive Impacts during Rehabilitation

5.1.1 Positive Social Impacts

Positive socio-economic impacts, during rehabilitation, is creating direct and indirect short-term jobs for Lebanese and Syrians living in the community around the selected roads. In turn, local economic development and livelihood opportunities will be enhanced. Direct job opportunities at the selected road rehabilitation sites will be offered to poor communities and vulnerable groups (low skilled Lebanese and Syrians) in order to enhance their socio-economic conditions. The roads rehabilitation project will also create indirect jobs for low skilled Lebanese and Syrians in supporting industries and services (such as production of construction materials at local shops and factories, transportation of materials, maintenance of equipment).

Moreover, the road rehabilitation project will also enhance the local economic development of the surrounding community in the following three cases:

- Knowing that the Contractor will not perform vehicle and equipment repair onsite, preferably maintenance activities will be done in repair shops surrounding the Zahle R3a, R3b and R3c.
- The Contractor will rent a fenced land in the surrounding area of Zahle R3a, R3b and R3c to be used for parking purposes.
- The Contractor might rent an apartment for the low skilled workers (in case hiring of low skilled workers from the surrounding community is not possible) form the nearby community and an office if needed. These entities must be monitored.

Further, Lebanese and Syrian workers' skills and experience in road rehabilitation and maintenance will be strengthened, as a result of the learning and training programs of the job onsite.

5.2 Potential Negative Impacts during Rehabilitation

5.2.1 Potential Negative Environmental Impacts

Negative impacts that may derive from the project rehabilitation phase are namely adverse impacts on the local environment. This section elaborates the potential impacts on each environmental component.

5.3.1.1.Impacts on Water Quality

The roads in Zahle Caza mostly fall on Quaternary, Cretaceous, and Jurassic geological time periods. Zahle 3a from station 3+400 to station 4+615 and two sections of Zahle R3c section 2 fall on karstic formation with high transmissivity and high permeability. Therefore, accidental discharge of wastewater (from the portacabin toilet or chemical substances) or solid waste can easily infiltrate the subsurface and spread.

Zahle R3b, R3c sections 1, 3 and 4, and the road segment from station 0+000 to station 5+800 of Zahle R3c section 2 fall on quaternary semi aquiferous formation with very weak transmissivity, high porosity and the possibility to have percolation of any accidental spillages. This means that any source of contamination (from the portacabin toilet or chemical substances) might infiltrate into the subsurface, but unlikely to spread.

Additionally, Zahle R3a, R3b and R3c are considered to be highly sensitive due to the surrounding extensive winter drainage channels that discharge into the downstream "Litani" river, and the surrounding springs such as Chtaura, Ain el Barake, and Anjar that are in close proximity of the road alignments.

Therefore, any accidental spillage of wastewater (from the portacabin toilet or chemical substances) onto open ground or mismanagement of solid waste can highly pollute surface and subsurface water quality. In specific, direct pollution of the surrounding streams and winter channels will lead to adverse impacts to the downstream "Litani" river.

The major impacts on groundwater and surface water during the rehabilitation works can be associated with the following activities:

- During installation of concrete barriers, on-site concrete pouring may leach and get deposited in nearby streams.
- During paving of road, any accidental deposition of toxic asphalt substances into nearby streams can cause pollution of surface water and underground aquifers since most of the road alignments either fall on karst formations that are highly permeable and transmissive or fall on semi aquiferous formations that might be permeable (refer to Figure G, Figure H, Figure I in Annex 1).
- During installation of road markings, spillage of chemical paint substances can also pollute open channel watercourses.
- Excavations, drilling, and milling produce substantial amounts of dust and scattered
 pavement materials. Dust can enter water courses when it is mixed and directed by rain
 or it can be deposited naturally. This can cause cloudiness and increased water turbidity.

Geoflint s.a.r.l, Lebanon - P-75 -

- The portacabin toilet is a source of wastewater generation. Improper management of the generated waste will pollute nearby streams discharging in the Litani River and underground aquifers since most of the road alignments either fall on karst formations that are highly permeable and transmissive or fall on semi aquiferous formations that might be permeable.
- Contaminated stormwater runoff along with sediment transport from the rehabilitation site into the surrounding streams is possible. Storm water runoff or a direct point source discharge can transport pollutants, deposits and residues as well as eroded materials from the site into the receiving environment. Storm water may carry with it the following:
- Spilled fuels
- Slurry from pavement milling, drillings, and excavations for drainage ditches
- Suspended particles, such as sand, slits, bentonite, cements
- Solid waste, such as plastic, paper, bottles, wood

All of the aforementioned discharges can significantly impact water quality in the area. Proper management modalities would be crucial in order to reduce and prevent contamination of water resources surrounding the roads to be rehabilitated in Zahle Caza.

Accordingly, the impacts on water quality are assessed as: direct, moderate, local, short-term, irreversible, of high likelihood of occurrence and of medium significance.

5.3.1.2.Impacts on Soil Quality

Excavation

Excavation of soil to install new drainage ditches will result in disturbance of soil structure and thus may cause an increase in soil erosion and release of sediments. This will permanently change the structure of the soil and surface geology.

Mismanagement of Solid Waste and Wastewater

Rehabilitation activities, specifically pavement reconstruction will result in the generation of solid and hazardous wastes; mainly rehabilitation waste such as old asphalt layers, crushed sub base aggregates, etc....Improper management of the waste generated from the rehabilitation works, direct disposal of the domestic-like solid waste (mainly plastic, paper, bottles...), and the direct discharge of domestic-like wastewater (from the portable toilet) generated by the engineers and workers onsite will significantly impact soil quality.

Accidental Leakages

Accidental spills of bituminous materials with construction runoff and storm water might result in soil quality deterioration.

Accordingly, the impacts on soil quality are assessed as: direct, moderate, local, short-term, irreversible, of high likelihood of occurrence and of medium significance.

5.3.1.3.Impacts on Air Quality

Exhaust emissions

Impacts on air quality during the rehabilitation works include exhaust emissions of CO, CO₂, NOx, and SO₂ due to increased traffic flow, combustion of diesel for the movement of vehicles/machinery. Constructions vehicles involved in pavement works include but are not limited to:

- Excavators (emission factors presented in Table 5-1)
- Vehicles transporting workers to/from site (i.e. buses, mini-vans, cars).
- Delivery vehicles (i.e. aggregate delivery trucks, and light delivery vehicles)

Combustion and vehicle exhaust gases constitute a complex mixture of organic and inorganic substances such as: PM10, NO₂, SO₂ Toluene, Xylenes, and Ozone. These combustion sources are likely to be extremely difficult to quantify due to the unpredicted operational needs throughout the rehabilitation process.

Table 5-1 Emission factors for construction equipment (Ahn, Pan, et.al, 2010)

Equipment	HC (g/hr)	CO (g/hr)	NO _x (g/hr)	PM (g/hr)	CO ₂ (g/hr)
Bulldozer	130.09	270.01	806.53	5.56	55.13
Dumper	100.53	272.45	962.29	8.78	83.44
Excavator	56.78	128.26	385.64	2.94	28.84
Grader	75.52	200.45	655.43	5.86	56.48
All equipment	18.34	63.00	105.96	0.367	6.72

Dust emissions

Dust is an almost inevitable consequence of roadwork. Gravel and crushed gravel and hard rock aggregates always contain a proportion of fines, and if the material is dry, a fairly heavy dust cloud can be raised when it is mobilized.

The following activities associated with the rehabilitation phase are anticipated to lead to the generation of dust:

- Excavation and leveling works
- Movement of raw materials transporting vehicles on unpaved surfaces
- Unloading of raw materials
- Open storage of raw materials
- Disturbances to material stockpiles by local winds and material handling, which is of great significance depending on the road location.
- Wind blow during transportation of materials by vehicles and specifically when transporting on unpaved roads.

Dust emissions from each of the sources described above will be largely dictated by the wind conditions in the area. Emission of large quantities of fugitive dust may adversely impact air quality, construction workers and surrounding communities.

Nearby receptors such as churches, schools and residential buildings (shown in Figure W, Figure X, Figure Y, Figure Z, Figure AA, Figure BB and Figure CC in Annex 1) to be disturbed by the generated fugitive emissions are presented in section 4.3.2. The assessment showed that several roads in Zahle Caza are bordered by agricultural areas that might be negatively impacted due to the rehabilitation works. For instance, Zahle R3b section 1, R3c section 3, and the road segments between stations [0+000 – 1+600] of Zahle 3b section 2 and between stations [0+000 - 1+600] and [3+400 - +4+615] of Zahle R3a are surrounded by agricultural lands. In addition, the road segment starting form station 0+000 leading towards taalbeya, Zahle R3c section 1, is bordered by agricultural lands followed by residential areas. Therefore, fugitive dust emissions might highly impact these nearby agricultural sites.

Further, the urbanized roads bordered by residential agglomeration and retail shops to be affected by the rehabilitations works include segments between stations [1+600 - 3+400] of Zahle R3a, [2+050 - 3+898] of Zahle R3c section 1, [0+500 - 2+500] (Chtaura - Zahle highway followed by Beirut-Damascus International road) and [2+500 - 6+000] of Zahle R3c section 2 and Zahle R3c section 4 (Zahle - Chtaura highway).

In this context, these roads are surrounded by numerous sensitive receptors located at a distance of less than 10 m from the roads (refer to Table 4-8, Table 4-9 and Table 4-10) and will be adversely impacted by the generated air emissions. For instance, Kab Elias Official School (5 m away), Mosque in Kab Elias (9 m away) and Al Farouq Grand Mosque (9 m away) along Zahle R3a, Armenian Evangelical School (8 m) along Zahle R2b section 2, Omar Bin Al Khattab Mosque (9 m away) along Zahle R3c section 1, Eglise Notre Dame de L'annonciationare (7 m away) and Mar Gerges Church (10 m away) along Zahle R3c section 2.

As for the archeological sites, the Temple of Sun in Kab Elias which is located in the surrounding area of Zahle R3a will not be impacted by the emitted fugitive emissions, knowing that the Temple of sun is 375 m away from Zahle R3a. However, the archeological site, Anjar Citadelle, is located directly on the border of Zahle R3b section 2 between stations [0+000-1+600]. The location of Anjar Citadelle is very critical and excessive dust emissions will impact the archeological site.

Odor emission

Odors from asphalt fumes can cause unpleasant smells to the surrounding. Sensitive receptors such as churches and schools near the roads at a distance of less than 10 m (refer to Table 4-8, Table 4-9 and Table 4-10) can be highly affected.

Accordingly, the impacts on air quality can be assessed as: direct, high, local, medium-term, irreversible, of high likelihood of occurrence and of high significance.

5.3.1.4.Impacts on Acoustic Environment

A significant increase in noise is expected during pavement reconstruction along the road sections. Rehabilitation activities may create a problem of noise and vibration generated by construction equipment, truck traffic, and other similar sources. Noise will be mainly generated

while mobilizing equipment for the transportation, excavation of land, and raw material transportation.

The road rehabilitation noise and vibration levels highly depend on the type of the equipment/heavy machinery, magnitude and duration of the rehabilitation activities. The main sources of noise are heavy machinery such as, excavators, bob cat, steel roller, pick- up, dump trucks, etc.... Noise generating activities, such as pavement milling and drilling, can cause unpleasant noise levels and disrupt teaching activities at nearby schools. The potential impact depends on the magnitude, duration and period of rehabilitation-related activities. Works such as road markings, signing, etc, do not generate high noise levels and do not disturb the surrounding environment.

Nearby receptors such as churches, schools and residential buildings (shown in Figure W, Figure X, Figure Y, Figure Z, Figure AA, Figure BB and Figure CC in Annex 1) to be disturbed by the generated noise are presented in section 4.3.2. The assessment showed that the urbanized roads bordered by residential agglomeration, retail shops and other sensitive receptors namely, segments between stations [1+600 - 3+400] of Zahle R3a, [2+050 - 3+898] of Zahle R3c section 1, [0+500 - 2+500] (Chtaura - Zahle highway followed by Beirut-Damascus International road) and [2+500 - 6+000] of Zahle R3c section 2 and Zahle R3c section 4 (Zahle - Chtaura highway) will be adversely impacted by the noise emissions of the rehabilitation works.

In specific, the sensitive receptors that are at a distance of less than 10 m (refer to Table 4-8, Table 4-9 and Table 4-10) including Kab Elias Official School (5 m away), Mosque in Kab Elias (9 m away) and Al Farouq Grand Mosque (9 m away) along Zahle R3a, Armenian Evangelical School (8 m away) along Zahle R2b section 2, Omar Bin Al Khattab Mosque (9 m away) along Zahle R3c section 1, Eglise Notre Dame de L'annonciationare (7 m away) and Mar Gerges Church (10 m away) along Zahle R3c section 2 will be highly impacted by the generated noise emissions.

Therefore, high noise levels should be minimized and scheduled to avoid nuisance of the surrounding residents and minimize the health effects of vibration and high noise levels on the construction workers.

Accordingly, the impacts on the acoustic environment are assessed as: direct, moderate, local, short-term, reversible, of high likelihood of occurrence and of moderate significance.

5.3.1.5.Impacts on Visual Intrusion

Visual impacts relate to changes in available views of the landscape, and the effect of those changes on the surrounding environment. Visual intrusion during road rehabilitation works is unlikely to be significant. The road already exists and no major excavation works will be taking place to block a natural scenery view. Impacts on visual intrusion are of very low significance.

Accordingly, the impacts on visual intrusion are assessed as: direct, low, local, short-term, reversible, of low likelihood of occurrence and of negligible significance

5.3.1.6.Impacts on Biodiversity

Given that the project aims to upgrade existing roads by improving drainage, slopes, embankments, traffic signs, shoulders, and other structures; strengthening pavements; and completing resurfacing (i.e. no widening of roads will take place), expected impacts on natural habitats are potential spillages of wastes, dust raised, and increase in noise, light, and traffic movement during rehabilitation work.

In particular, direct effects on wildlife include the generation of emissions and disturbances such as noise, dust, and pollutants in the soil and vegetation (Rajvanshi *et al.* 2001). In fact, it was shown that dust particles reduce the pigmentation in plant leaves (affect photosynthesis and growth rate of plants) and dust fall on open lands reduces their fertility (Supe et al, 2013). Dust particles can reduce the fertility of the land which ultimately results in the declining ratio of the cultivable land (Greening, 2011). A study conducted in New Zealand by McCrae (1984), though fairly dated, provides an insight into the effect of dust on agriculture. The study showed that trees in orchards adjacent to construction work became smaller and less productive (dust was coating trees in the first three rows from the road – at a distance between 25 m and 250 m from the road). Dust suppression could lessen this impact.

Similarly, noise from construction equipment influences animal behavior, altering activity patterns, and causing stress, loss of reproductive success, and physiological disturbance. Normally, some animals may vacate the area, while, others may get used to the noise (responses may vary among species). Further, wastewater discharge and illegal dumping of solid waste into the roadside shrublands and riparian habitats can severely affect the local fauna and flora and eventually lead to population destruction. In addition, given that lighting poles will be rehabilitated when needed, additional lighting might affect local fauna in sensitive habitats.

Finally, during rehabilitation, there is an increase in traffic movement; this can induce increased roadkill (i.e. mortality due to vehicular collisions). Animals that are attracted to roads or that need to cross them are more vulnerable.

However, given that the concerned roads generally involve paths that are already under anthropogenic influences, the potential impacts of the project on the local biodiversity are expected to be limited possible illegal dumping and discharge of wastes into water channels and streams (if the contractor did not follow the provided waste management plan) and dust accumulation on nearby vegetation and agricultural lands (mainly along Zahle R3b section 1, R3c section 3, the road segments between stations [0+000-1+600] of Zahle 3b section 2 and [0+000-1+600] and [3+400-4+615] of Zahle R3a and the first segment of Zahle R3c section). Though, it is important to mention that rehabilitation works will be temporary and once the road is sealed and rehabilitated as needed, the impacts of vehicle-generated dust from unpaved roads will be reduced.

Accordingly, the impacts on biodiversity are assessed as: direct, moderate, local, short-term, irreversible, of medium likelihood of occurrence and of medium significance

5.3.1.7.Impacts on Existing Infrastructure

The road rehabilitation works might have adverse impacts on the existing infrastructure including underground cables, sewage network, and water network existing under the road

pavement. Random digging and milling of deteriorated road pavement, without previous investigation of possible existence of underground appliances, may interfere with any existing infrastructure; that is possibly serving nearby surrounding residential and agricultural areas. Damage of existing infrastructure, for instance wastewater infrastructure or water networks, can cause several undesirable impacts such as cutting off water supply for irrigation, generation of bad smells, and attraction of water borne diseases and vectors due contaminated water accumulation.

Accordingly, impacts on existing infrastructure are assessed as direct, moderate, local, short-term, reversible, of medium likelihood of occurrence, and of low significance

5.3.1.8.Impacts on Resources Consumption

Freshwater Demand

During the rehabilitation phase, freshwater will be mainly used for dust suppression of the temporary stockpiles onsite.

Worker camps will not be installed since the Contractor will employ low skilled Syrians and Lebanese from the surrounding communities of Zahle R3a, R3b and R3c. As a result, the unskilled workers will get their food and water supply from their homes. In addition, the nearby office will provide water for the Contractor's engineers, technical/skilled labor, and the supervising consultants. Consequently, water resources will not be required for domestic purposes.

Water consumption varies and it cannot be estimated as it highly depends on the rehabilitation activities, working days per year and other factors. Rehabilitation activities will consume moderate to high volumes of water, it will only be for a relatively short finite period.

Energy Demand

During the rehabilitation phase, required works will require the use of several heavy equipment/machinery that highly consume energy in the form of fossil fuel, leading to the depletion of fossil fuel resources. However, the rehabilitation phase will be of short-term.

Raw Materials Demand

During the rehabilitation phase, required works will necessitate the use of raw materials (refer to Table 3-12), leading to depletion of natural resources. Limiting this impact depends on the source of material used and the efficiency of use during works. The Consultant at this stage of the Project cannot identify the source.

Accordingly, the impacts on resource consumption are assessed as: direct, moderate, local, short-term, irreversible, of high likelihood of occurrence and of medium significance.

5.3.1.9.Impacts on Public and Workers Health and Safety

5.2.1.1.1 Occupational Health and Safety

Occupational hazards during the rehabilitation works are associated with working in all weather conditions, handling heavy machinery and other sophisticated rehabilitation equipment and long hours of work. In addition, continuous exposure to environmental emissions resulting from the rehabilitation activities can induce health problems. Moreover, a badly planned site can increase the risk of accidents and injuries from falls of materials and collisions between workers and machinery or equipment. Finally, prevention and protective measures should be introduced according to priorities. The potential types of occupational hazards that might occur during the rehabilitation works of the roads include the following:

Physical hazards

Physical hazards are potential accidents or injuries or illnesses that occur due to repetitive exposure to mechanical action or work activity (WBG, 2007). Forms of physical hazards are but not limited to the following:

<u>Slips, Trips and Falls:</u> Slips, trips and falls have been identified as being the most hazardous feature of survey sites. Occasionally, as a survey progresses, increasing numbers of people crossing these areas results in gradually worsening conditions.

<u>Unplanned Trenching</u>: Vibration may be caused from heavy equipment or from street traffic. Moving heavy equipment may include bulldozers, backhoes, loaders, and/or dump trucks. Equipment and materials may collapse trench walls if operated or stored too close to the trench edge. Water and temperature changes can pose a serious threat to excavations and trenches. Sources of water on job sites include surface water, the level of the water table, moisture content, rain, and cities with existing utilities in the right-of-way.

<u>Environment Hazard:</u> those types of hazards are due to environmental factors like the weather, sun and similar factors and they may lead to the following:

- Hypothermia and Hyperthermia due to sun exposure or sudden temperature change
- Hypotension and Hypertension due to lack of nutrients and medical history
- Dehydration lost due to lack of fluids and excess loss of body water through urine, tears, stool and sweat. An individual can sweat an average of 1.1 liters / hour when exposed to sun
- Fire caused by accident or ignited by outsiders that will lead to external and internal burns.
- Bites and stings from the wilderness and most common are bees and snakes.

<u>Noise:</u> Extended exposure to excessive noise levels can cause noise-induced hearing loss specifically noise levels above 85 (dB) can cause hearing loss.

<u>Vibrations</u>: Earthwork activities and material loading / unloading activities generate levels of vibrations. Exposure to high level of vibrations for a significant duration will affect workers' health such as carpal tunnel syndrome and permanent damage to the nerves. Whole-body vibration can occur from operating large mobile equipment such as drillers, air hammers, pile drivers, tractors, graders, excavators and many more. Hand-arm vibration can result from using hand-held equipment such as drills, hammers and disc grinders. Hand-arm vibration may cause carpal tunnel syndrome, a disease that affects the fingers and hands.

Vehicle Hazards

Vehicles transporting personnel and equipment to the study area are subject to vehicle hazards (transport impacts, road accidents, vehicle crashes). Vehicle crashes can be divided into the following types:

- Frontal and rear impact
- Rotational impact
- Rollover

Chemical Hazards

Chemical hazards occur due to exposure to toxic, corrosive, sensitizing or oxidative substances. During rehabilitation activities, employees are mainly at risk of being exposed to asphalt fumes from pavement works among other solvents. Exposure to asphalt fumes is linked to acute effects such as headache, fatigue, reduced appetite, breathing problems, and skin irritation (Norseth et al, 1991).

Ergonomic Hazard

Ergonomic factors, such as repetitive motion, overexertion, and manual handling lead to occupational injuries such as strains, low back pain, fatigue and others. According to Sang et al (2007), there has been, for years, an increase in rates of work-related musculoskeletal disorders in highway construction specifically and the construction industry in general. Common causes are manual material handling and awkward postures, especially when lifting.

5.2.1.1.2 Public Health and Safety

Most of the potential impacts on public health and safety comprise of those described in the previous sections. For instance, the impacts on water quality and availability, air quality soil quality, etc... all have consequences on human health. Nonetheless, some potential impacts, which were not yet discussed, are addressed in this section. First, during the rehabilitation activities, risk of road traffic accidents might increase in between vehicles, pedestrians and vehicles, specifically in highly populated areas surrounded by residential buildings and schools. Second, the proximity of the roads to communities and the open access to rehabilitation sites consist of a potential risk to the public, namely the risk of injuries as a consequence of falls or contact with heavy equipment. This might occur in case of unauthorized or accidental entry of residents into areas where the rehabilitation activities are taking place. This risk, however, is commonly encountered in cases of road rehabilitation projects and will be addressed through a standard set of best practices. This includes the usage of proper signage and barriers, in addition to flagmen and temporary traffic signs when necessary (refer to section 6.1.8).

Accordingly, impacts on health and safety are assessed as: negative, moderate, local, short-term, irreversible, of high likelihood of occurrence and of medium significance

5.2.2 Potential Negative Social and Cultural Impacts during Rehabilitation

Generally, during the rehabilitation and maintenance activities, adverse impacts on socio-economic conditions are associated with nuisance, traffic disturbance, potential labor influx potential social tensions (as a result of perception that foreign workers being offered a major proportion of the jobs created by the project) and increase in GBV risks associated with SEA and SH, inappropriate labor conditions and obstruction of temporary access routes to sensitive receptors and others. Therefore, the potential impacts on socio-economic conditions of laborers onsite and the residents of the surrounding communities of Zahle R3a, R3b and R3c are presented below. The adverse impacts of the project on socio-economic conditions will be temporary in nature, however, implementing appropriate measures to mitigate these impacts is the core responsibility of the Contractor.

Further excavation, movement, or disturbance of soils during the rehabilitation works have the potential to impact archaeological materials, if present. In this context, a chance-find procedure was developed to address the possibility of archaeological deposits becoming exposed during ground altering activities within the project area and to provide protocols to follow in the case of a chance archaeological find (see Annex 7).

5.3.2.1. Impacts on Socio-Economic Conditions of Surrounding Communities

(1) Traffic Disturbance and Nuisance

During the rehabilitation works of the Zahle R3a, R3b and R3c, potential socioeconomic impacts include, nuisance and traffic disturbance from the rehabilitation activities onsite. The most significant sources of noise and traffic are heavy machinery and the movement of transport vehicles into and from the rehabilitation site, leading to increase in commuting time and inconvenience to roads users.

(2) Labor Influx and Labor Induced SEA

Potential labor influx will increase the risk of labor induced SEA towards women in the surrounding communities. SEA is defined as "any actual or attempted abuse of a position of vulnerability, differential power, or trust, for sexual purposes, including, but not limited to, profiting monetarily, socially or politically from the sexual exploitation of another". Sexual abuse is further defined as "the actual or threatened physical intrusion of a sexual nature, whether by force or under unequal or coercive conditions" (World Bank, 2018). In this context, project beneficiaries or members of project-affected communities may experience SEA (World Bank, 2018).

Knowing that the project is expected to employ low skilled Syrians and Lebanese already living in the community around the selected roads for rehabilitation, large labor influx of outsiders into the communities might not occur. Therefore, SEA risks towards women in the surrounding community is anticipated to be low.

(3) Obstruction of Access Routes to Sensitive Receptors

Impacts on sensitive receptors include, temporary obstruction of access routes to residential units, schools, places of worship and hospitals (refer to Figure W, Figure X, Figure Y, Figure Z, Figure AA, Figure BB and Figure CC in Annex 1), as presented in section 4.3.2. In specific

the assessment showed that , the most urbanized roads to be affected by the temporary obstruction of sensitive receptors include the road segments between stations [1+600 - 3+400] of Zahle R3a, [2+050 - 3+898] of Zahle R3c section 1, [0+500 - 2+500] (Chtaura - Zahle highway followed by Beirut-Damascus International road) and [2+500 - 6+000] of Zahle R3c section 2 and Zahle R3c section 4 (Zahle - Chtaura highway).

Sepcifically, the sensitive receptors that are at a distance of less than 10 m (refer to Table 4-8, Table 4-9 and Table 4-10) including Kab Elias Official School (5 m away), Mosque in Kab Elias (9 m away) and Al Farouq Grand Mosque (9 m away) along Zahle R3a, Armenian Evangelical School (8 m away) along Zahle R2b section 2, Omar Bin Al Khattab Mosque (9 m away) along Zahle R3c section 1, Eglise Notre Dame de L'annonciationare (7 m away) along and Mar Gerges Church (10 m away) along Zahle R3c section 2 will be highly impacted by the temporary obstruction of routes.

Further, it is mportant to note that access to the archeological site, Anjar Citadelle, along Zahle 3b section 2 will be affected as well, due to the rehabilitation works.

5.3.2.2. Impacts on Socio-Economic Conditions of Labor

(1) Labor Induced SH

The employment of both men and women in REP project might increase the risk of SH towards female employees at the workplace. SH is defined as "Unwelcome sexual advances, requests for sexual favors, and other unwanted verbal or physical conduct of a sexual nature occurring between personnel/staff working on the project" (World Bank, 2018).

(2) Child Labor

The immense needs of vulnerable communities may result in underage workers making themselves available for work. This could result in the employment of child laborers. Employment of underage labors is a violation of the Lebanese Labor Law dated 1946. Given the type of planned rehabilitation works, children can get injured in the workplace. In this context, employers are subject to the youth employment provisions under the Lebanese Labor Law.

(3) Inadequate Labor Conditions

The project can result in poor labor conditions in the case of the violation of labor law. The project beneficiaries, Lebanese and Syrian communities, might not have work permissions or contractual protections with contractors and their wages are to be set by the market. While Contractors should follow local labor laws, in Lebanon, monitoring of whether local labor laws are followed is not always performed. Therefore, large and vulnerable population of beneficiaries may be at risk of working for wages that are less than those recognized by the law and may be forced into accords that are not consistent with the law (e.g. work schedules or rest periods).

(4) Social tensions and conflict over job-sharing and dissatisfaction with allocation of project-generated jobs.

The project is expected provide job opportunities for both Syrians and Lebanese in host communities. Syrians already tend to work in construction activities potential perceptions that project employment ratios favor Syrian communities might further worsen the social tensions between the two groups.

(5) Risk of under-participation or underemployment or discrimination of women

The risk of under-participation or underemployment or discrimination of women in the context of REP project will be high, if the Contractor doesn't set specific percentage of women employment to benefit from the project. Moreover, women's engagement in construction works is not common and also not encouraged, according to Lebanon's social and cultural norms.

5.3.2.3.Potential Impacts on Physical Cultural Resources

In the context of the project, excavation, movement, or disturbance of soils during the rehabilitation of Zahle R3b section 2 have the potential to impact archaeological materials, if present. In this context, a chance-find procedure was developed to address the possibility of archaeological deposits becoming exposed during ground altering activities within the project area and to provide protocols to follow in the case of a chance archaeological find to ensure that discoveries are documented and protected as required (see Annex 7).

5.3 Potential Positive Impacts during Operation

5.3.1 Potential Positive Environmental Impacts

The potential positive environmental impacts of the project are associated with enhanced road conditions.

First, improved drainage helps in decreasing contaminated storm water run-off and consequently helps limit the impact on the streams surrounding Zahle R3a, R3b and R3c. Further, slope stabilization activities will result in a positive impact as it decreases the chances of soil erosion. Improved drainage decreases likelihood of run-off water to reach and contaminate nearby soil. As a result, the project is expected to have a positive impact on soil quality during operation. Finally, the proposed rehabilitation works will result in less congestion and delays. Moreover, it is predicted that the project will increase the average speed per vehicle and reduce travel time which would typically improve the overall air quality through potential reduction in CO₂ emissions.

5.3.2 Potential Positive Social Impacts

The social benefits of the rehabilitation work, during operation, include transport connectivity and easier access to rural, peri-urban and urban areas. Additionally, the rehabilitated roads will result in potential reduction in traffic congestion, reduced travel time and transport cost. The improvement in the safety conditions of the roads (due to improved drainage and lighting, additional safety barriers, and slope protection measures) will lead to potential reduction in road accidents, during the operation of the Zahle R3a, R3b and R3c. In turn, this will result in economic savings from the reduced cost of road crash injuries and fatalities. Moreover,

Geoflint s.a.r.l, Lebanon - P-86 -

employment opportunities will be offered for a short period of time, knowing that the Contractor will be responsible for the routine maintenance of the roads, during the one year of Defects Liability Period (post rehabilitation phase).

5.4 Potential Negative Impacts during Operation

The negative impacts assessment, during the operation phase, mainly focuses on the maintenance activities that might be required during the Defects Liability Period (one-year period). However, it is important to mention that the Contractor might not perform any maintenance activities, if not necessary.

5.4.1 Potential Negative Environmental Impacts

5.5.1.1.Impacts on Water and Soil Quality

Potential impacts on water quality should be considered due to the particularity of the project area, knowing that Zahle R3a, R3b and R3c are highly surrounded by streams that discharge in the Litani River and most of the roads fall either fall on karst formations that are highly permeable and transmissive or fall on semi aquiferous formations that might be permeable. Spills of chemicals and pollutants during maintenance activities can affect soil and water quality, if such activities are not managed properly.

Accordingly, impacts on water and soil quality are assessed as: direct, moderate, long-term, local, and irreversible, of medium likelihood of occurrence and of medium significance

5.5.1.2.Impacts on Air Quality and Odor Emission

During the operation phase of the project, impacts on air quality are associated with maintenance activities and movement of vehicles. This includes dust and exhaust emissions. The extent of the impact will depend on type and duration of required maintenance activities.

Moreover, the main expected vehicle emissions are (World Bank, 1997):

- Nitrogen oxides (NOx) which is a by-product of fuel combustion in combustion chambers, under conditions of extreme heat and pressure,
- Hydrocarbons (HC) which are produced due to the incomplete combustion of fuel and its evaporation. The emissions of hydrocarbons are strongly correlated with the type of fuel used. The most notorious HC produced are benzene and ethylene.
- Carbon monoxide (CO) which is the result of incomplete combustion in engines
- Sulfur dioxides (SOx) emissions which are directly linked to the sulfur content of the fuel.

Accordingly, impacts on air quality are assessed as: direct, moderate, short-term, local, and irreversible, of medium likelihood of occurrence and of medium significance

5.5.1.3.Impacts on Acoustic Environment

The operational phase is expected to be associated with increased noise levels during maintenance activities. Noise is mainly associated with four main sources: a) vehicles noise, b) friction between vehicles and the road surface, c) driver behavior, and d) maintenance activities (Table 5-2) (World Bank, 1997).

Table 5-2 Sources of acoustic pollution during road operation

	1 8 1
Noise Source	Impacts
Valiata maior	Transportation vehicles generally produce noise from the engine, transmission, suspension, braking, and stop-and go traffic conditions.
Vehicle noise	The noise levels are expected to increase with the poor maintenance of vehicles accessing the road.
Road noise	Contact between tires and pavement significantly contributes to overall traffic noise. The level depends on the type and condition of tires and pavement. The frictional noise increases with higher speed and during sudden braking.
Driver behavior	Vehicles' horns, loud music, shouting, sudden braking or accelerating contributes to traffic noise.
Road maintenance	Periodically, road maintenance is generally required. Such activities will utilize heavy machinery which will contribute to noise pollution.

The exposure to increased noise levels can affect the wellbeing of local residents, both physiologically and psychologically. Noise exposure is considered a source of annoyance which might result in increased stress levels and health impacts. It can cause auditory fatigue, temporary and permanent lessening of hearing ability and sleep disorders (World Bank, 1997).

Accordingly, impacts on acoustic environment are assessed as: direct, moderate, short-term, local, and reversible, of high likelihood of occurrence and of medium significance

5.5.1.4.Impacts on Biodiversity

During the operation phase of the project, in general, the impacts on biodiversity are expected to be very limited as no additional roads will be built. On the contrary, rehabilitation of existing roads will probably improve the conditions of adjacent lands and plant communities (the impacts of vehicle-generated dust from unpaved roads will be reduced).

The main expected impacts during operation on the local ecosystem include (1) the potential sedimentation of heavy metals due to surface runoff (Batool et al, 2012) if drainage systems were not fixed; and (2) the potential spills during maintenance activities.

However, given that the concerned roads generally involve paths that are already under anthropogenic influences, potential impacts are expected to be of low significance. Only limited segments of ecological significance can witness further disturbance from the project. These segments are surrounded by wooded lands (short segments along Zahle Zahle R3c (section 2 Chtaura– Makse) and sensitive locations near water channels and springs.

Accordingly, impacts on biodiversity are assessed as: direct, moderate, local, long-term, irreversible, of high likelihood of occurrence, and of medium significance

5.5.1.5.Impacts on Energy Consumption

Road and Employment Project (REP)
Republic of Lebanon - Council for Development and
Reconstruction
Dar Al Handasah Nazih Taleb & Partners

Energy consumption is expected to be high during the operation phase of the project due to additional lightings. Moreover, maintenance works will require the use of several heavy equipment/machinery that highly consume energy in the form of fossil fuel, leading to the depletion of fossil fuel resources.

Accordingly, impacts on energy consumption were assessed as: direct, low, short-term, local, and reversible, of moderate likelihood of occurrence and of medium significance.

5.5.1.6.Impacts on Public and Workers Health and Safety

During the operation phase of the project, occupational health hazards can be attributed to maintenance-related accidents. Proper supervision and the implementation of adequate safety measures will limit the occurrence of accidents from maintenance activities. Any maintenance works and their potential impacts are expected to be similar in nature to those of this project's rehabilitation phase (disturbance of traffic and road accidents).

Accordingly, impacts on health and safety are assessed as: direct, moderate, local, short-term, reversible, of medium likelihood of occurrence and of medium significance

5.5 Summary of Potential Environmental Impacts

Rehabilitation phase

During the rehabilitation phase of the project, the impact on water and air quality is expected to be of medium and of high significance respectively.

Table 5-3 Summary of potential negative environmental impacts during rehabilitation

Table 5-3 Su	mmary o	f pote	ential	negat	tive ei	iviroi	ımen	tal im	pacts	duri	ng re	habili	itatio	n		
Environmenta 1 Receptor	Impact															Significance
Sources	Accidental leakages of concrete pouring, toxic asphalt substances, chemical paints	Excavations, milling and drillings	Contaminated storm water runoff	Domestic-like solid waste (plastic, paper, bottles and others)	Waste such as old asphalt layers, crushed sub base aggregates	Vehicles transporting workers	Delivery vehicles	Unloading and open storage of raw materials	Odors from asphalt fumes	Mobilization and use of are heavy machinery	Changes in available views of the landscape	Exposure to environmental emissions	Road traffic accidents	Handling heavy machinery	Physical, chemical, biological and ergonomic hazards	
Water Quality	X	X	X	X												
Soil Quality Air Quality	X	X	X	X	X	X	X	X	X							
Acoustic		Λ				Α	Λ	Λ	Λ							
Environment		X				X	X			X						
Biodiversity	X	X	X	X	X						X					
Visual Amenity											x					
Existing Infrastructure		X														
Resources										X						
Consumption																
Health and Safety												X	X	X	X	

Operation phase

Summary of negative environmental impacts during the operation phase are presented in Table 5-4.

Table 5-4 Summary of potential negative environmental impacts during operation

Environmental Receptor	Impac	et					Significance
	Accidental spills of chemicals and pollutants	Dust and exhaust emissions	Use of vehicles heavy equipment and machinery	Accidents from Handling of heavy machinery	Disturbance of traffic and road accidents	Light and noise pollution	
Water and Soil Quality	X						
Air Quality		X	X				
Acoustic Environment			X				
Biodiversity	X	X				X	
Resources Consumption			X				
Health and Safety				X	X		

Significance					
High					
Medium					
Low					
Negligible					

During the operation phase of the project, the main environmental positive impacts are presented in Table 5-5.

Table 5-5 Summary of positive environmental impacts during operation

Environmental Component	Positive Impacts				
Water quality	Decreased contaminated stormwater runoff due to the improved drainage				
Soil quality	Decreased chances of soil erosion due to slope stabilization				
Air quality	Improvement in the overall air quality through potential reduction in CO ₂ emissions, as a result of increased the average speed per vehicle and reduced travel time				

5.6 Summary of Potential Social Impacts

Rehabilitation Phase

Summary of expected positive and negative social impacts of the project during its rehabilitation are presented in Table 5-6

Table 5-6 Summary of potential positive and negative social impacts during rehabilitation

Potential Positive Social Impacts

- Creating direct and indirect short-term jobs for Lebanese and Syrians living in the surrounding community
- Enhancing economic development and livelihood opportunities
- Strengthening Lebanese and Syrian workers' skills and experience in road rehabilitation and maintenance

Potential Negative Social Impacts

- Labor influx (in case the contractor doesn't recruit labor from the surrounding community) and potential risk of labor induced SH towards female workers and SEA towards women in the surrounding community (due to the close proximity of residents and schools to the roads to be rehabilitated).
- Potential risk of child labor
- Social tensions
- Poor labor conditions
- Dissatisfaction with job allocation
- Risk of under-participation or underemployment of women
- Nuisance and traffic disturbance
- Temporary obstruction of access routes to sensitive receptors

Operation Phase

Summary of expected positive social impacts of the project during its operation are presented in and Table 5-7.

Table 5-7 Summary of potential positive social impacts during operation

Potential Positive Social Impacts

- Enhanced transport connectivity
- Potential reduction in traffic congestion, reduced travel time and transport cost
- Potential reduction in road accidents
- Economic savings from the reduced cost of road crash injuries and fatalities
- Short-term employment opportunities for routine maintenance (during the first year of operation)

6. Mitigation of Environmental and Social Impacts

6.1 Mitigation Measures during Rehabilitation

As part of the ESMP, mitigation refers to the set of measures taken to eliminate, reduce, or remedy potential undesirable effects resulting from the rehabilitation of the proposed project.

Generally, mitigation measures are to be considered in all the developmental stages of the project. Mitigation is a description of the measures visualized in order to avoid, reduce and where practicable remedy significant adverse impacts. Moreover, it includes decisions about the modification of proposed development avoid, reduce or remedy the adverse environmental impacts that are identified.

6.1.1 Water and Soil Quality

Impacts on water and soil quality were assessed as: direct, high, local, short-term, irreversible, of high likelihood of occurrence and of medium significance. Thus, the proposed mitigation measures include:

Control of Soil Manipulation Activities

- Installation of retaining walls before starting with drainage ditch excavations to block soil erosion
- Excavations for drainage channls should be carried out in complete precision
- Placement of geotextile silt traps as appropriate, especially in areas close to water bodies (when Zahle R3a, R3b and R3c are in close proximity to nearby streams). These silt traps must be monitored for clogging.

Control of Accidental Spills

- All refueling and maintenance operations shall take place off-site, vehicles should be fueled up before arriving to the road section
- A spill response plan shall be in place and all workers should be trained on its implementation.

Management of Solid Waste and Wastewater

- Good site practices including the effective disposal of all wastes generated on-site should be adopted.
- The generated waste onsite should be properly segregated at source into recyclables and organic waste in appropriately labelled waste bins. Sorting at source of domestic and general waste should be implemented.
- Sufficient waste disposal points must be provided and regular collection for disposal must take place near the road.
- Adequate bins for collection and storage of waste materials should be provided.
- Prevent the overfilling of the waste containers.

- Wastewater shall not be discharged onto the open ground or into any water body. In case the portacabin toilet is not close enough to the existing network to be linked directly to it, the portacabin toilet will be linked to a polyethylene storage tank. If so, the following should be done:
 - A specialized contractor will be selected to periodically collect (pump out) the wastewater from the polyethylene tank.
 - The supervising consultant should inspect it regularly to check for any leakages and to ensure that the generated wastewater is properly collected before it's full.
- Domestic-like waste shall be removed daily from the site.
- Excavated soil should be stored and transported offsite to a nearest licensed disposal site due to possible heavy metal contamination.
- Any excavated unsuitable material should be removed from site within 24 hours. Reuse of contaminated soil material is prohibited and random disposal of this material in open abandoned areas is never allowed.

Control of Stormwater Runoff

In case of temporary storage of excavated materials, accidental contamination or spills of the removed soil should be avoided to limit contamination of storm water runoff and in turn the surrounding streams.

Any stockpiled construction material should be covered with an impermeable layer to avoid contamination of stormwater runoff.

6.1.2 Air Quality

Impacts on air quality were assessed as: direct, high, local, medium-term, irreversible, of high likelihood of occurrence and of high significance. Thus, the proposed mitigation measures include:

Control of Exhaust Emissions

- Ensuring maintenance of all rehabilitation equipment regularly, at least once a month.
- Machinery and equipment should be equipped with air pollution control equipment that should be monitored regularly to ensure its effective operation.
- Avoiding idling time of machinery.
- Ensuring regular maintenance of vehicles.

Control of Dust Emissions

- Using dust-suppression methods to reduce emission of particulate matter into the surroundings.
- Prohibit dust-generating activities during excessively windy periods.
- Prohibit burning of generated waste material.

- Covering raw materials stockpiles with plastic impermeable layers, when raw materials are not in use.
- Avoid excessive vehicular movement on unpaved roads.
- Vehicle maximum speed limit in work zones should be decreased to 25 km/hr.
- Trucks hauling raw materials into the rehabilitation site should be covered properly with tarpaulins.
- All trucks and vehicles exiting the rehabilitation site should be dust-free.
- Stockpiles of fine material such as topsoil material, aggregates etc. shall be protected from wind.
- In case of asphalt milling, spray water on exposed surfaces during dry periods especially near schools, hospitals, rural communities, agricultural areas, etc....
- Maintaining stockpiles at minimum heights
- Contractors shall regularly inspect stockpiles, exposed work areas and rehabilitation work practices.
- Spills or leakages are effectively recorded and reported to the adequate management entity, along with immediate clean-up.
- Daily cleaning of streets and pathways in vicinity of rehabilitation site that are affected by soil and dust

Control of Odor Emissions

• Transport trucks, specifically trucks transporting asphalt, are to be tightly covered at all hauling times to reduce as much as possible release of unpleasant odors.

6.1.3 Acoustic Environment

Impacts on acoustic environment were assessed as: direct, moderate, local, short-term, reversible, of high likelihood of occurrence and of medium significance. Thus, the proposed mitigation measures include:

During the road bypass rehabilitation works, excessive noise emissions can be reduced by adopting the following measures:

- Applying an appropriate schedule such as from 8 am to 4 pm to avoid any works that may cause noise and vibration during nighttime. Additionally, nighttime activities should be done using noise reducing means or low-noise technologies.
- Using vehicles and equipment that meet national standards for noise and vibration.
- Regular maintenance of the machinery, equipment and vehicle should be carried out to prevent excessive noise.
- Publishing and registering allowed working time of rehabilitation machines with local authorities and ensuring strict compliance with set times.
- Restricting the use of noisy machines and/or adopting noise-reducing means (silencers) for rehabilitation machines, especially near sensitive areas.

6.1.4 **Biodiversity**

Impacts on biodiversity were assessed as: direct, moderate, local, medium-term, irreversible, of medium likelihood of occurrence and of medium significance. Thus, the proposed mitigation measures are:

Induced negative impacts of road projects on biodiversity can be minimized by taking special care when passing through rich or critical natural ecosystems (wooded lands, riparian habitats...etc.).

- A waste management plan must be adopted to avoid contaminating the soil and water and hence affecting the local biota;
- Workers should be instructed to protect flora and fauna when feasible as well as their habitats:
- Washing of vehicles and machinery should be done offsite and away from particular biotopes (riparian ecosystems);
- Solid waste, rehabilitation debris should not be dumped into the natural habitat;
- Restricting the use of noisy machines and/or adopting noise-reducing means (silencers) for rehabilitation machines, especially near sensitive areas (wooded lands);
- Water spraying must be done frequently in order to avoid dust accumulation on adjacent vegetation (Zahle roads involves numerous agricultural lands: Zahle R3b section 1, R3c section 3, the road segments between stations [0+000 1+600] of Zahle 3b section 2 and [0+000 1+600] and [3+400 +4+615] of Zahle R3a and the first segment of Zahle R3c section).
- Prohibit dust-generating activities during excessively windy periods.
- Road cross-section must be fixed during the rehabilitation phase to reduce the impact
 on biodiversity, for example, by flattening side slopes. This makes crossing easier for
 animals that find roads a physical barrier (WB). Also, providing longer sight lines for
 drivers is recommended as it can reduce collisions with animals by allowing more
 reaction time.

6.1.5 Existing Infrastructure

The impacts on the existing infrastructure were assessed as direct, moderate, local, short-term, reversible, of medium likelihood of occurrence, and of low significance. Following are the mitigation measures:

- Prepare procedures for rapid notification to the concerned Municipality or public entity and assistance with re-instatement, in the event of any disruption of public utilities.
- Splitting works into the road segments will be done to ensure quick progression through roads while causing minimal disruption to traffic.
- Ensure that rehabilitation works are carried out in periods with the least traffic activity, such as during the summer (when schools are closed), while avoiding daily peak-traffic hours.

6.1.6 Visual Amenity

The impacts on visual intrusion were assessed as of negligible significance. Thus, the proposed mitigation measures are:

- Covering of temporary stockpiled excavations on the side of the road
- Ensuring that the light source is the minimum intensity for the required purpose;
- Ensuring that lights are turned off by timer or manually when they are not needed;
- Ensuring that fittings are chosen that direct light accurately to where it is needed;
- Ensuring that the type of light chosen is the least likely to cause light pollution;

6.1.7 Resource Consumption

Impacts on resource consumption were assessed as: direct, high, moderate, short-term, irreversible, of high likelihood of occurrence and of medium significance. Thus, the proposed mitigation measures include:

Energy Demand Control

- Ensuring that equipment that are not in use are turned off.
- Conducting regular maintenance and efficient operation of machinery.
- Vehicles should not be allowed to remain idle for long periods.
- Recording monthly fuel consumption.

Raw Material Demand Control

In the context of the project, the Contractor must acquire the required raw materials from a licensed quarry.

6.1.8 Health and Safety

6.1.8.1.Occupational Health and Safety (OHS)

Impacts on health and safety were assessed as: negative, moderate, local, short-term, irreversible, of high likelihood of occurrence and of medium significance.

According to WBG (2007), preventive and protective measures should be introduced according to the following order of priority:

- Elimination through eradicating the activity or source of risk from the work process, such as by substituting a hazardous chemical by a safer chemical.
- Control through adopting engineering controls at the source of impact, such as by acoustic insulation.
- Minimization through designing safe work systems and administrative or institutional control measures, such as by job rotation or training safe work procedures.
- Limitation through providing, using, and maintaining appropriate PPE in conjunction with training, such as by using masks and gloves.

Specific measures according to WBG (2007) to limit impacts due to the open nature of rehabilitation sites and their proximity to the community include:

• Measures to prevent unauthorized access to dangerous areas should be in place

- Openings should be sealed by gates or removable chains
- Fall prevention and protection measures should be implemented, such as the installation of guardrails with mid-rails and toe boards at the edge of any fall hazard area
- Signage should be in accordance with international standards and be well known to, and easily understood by workers, visitors and the general public as appropriate
- Marking all energized electrical devices and lines with warning signs
- Establishing rights-of-way, site speed limits, vehicle inspection requirements, operating rules and procedures, and control of traffic patterns or direction

Training of Personnel

Training is an essential component of safety and health management since workers who perform tasks without adequate training can cause themselves or others serious injuries or even death. Therefore, the following trainings should be implemented (Muiruri & Mulinge, 2014):

- Ensure that all workers are given proper site-specific instructions on occupational health and safety prior to commencing work.
- The Occupational Health and Safety training should consist of hazard awareness and control measures.
- The training should ensure proper usage of personal protective equipment (PPE).
- The trainees should acquire knowledge of emergency procedures and preventive actions.
- There should also be job-specific health and safety training.
- Additional training should be provided if risks change.
- Refresher training should be provided periodically, if skills are not frequently used.

Noise Emissions

According to WBG (2007), the following should be implemented:

- Employees should not be exposed to a noise level greater than 85 dB (A) for a duration of more than 8 hours per day without hearing protection.
- Another way of protection can be achieved through limiting the duration of noise exposure. For instance, for every 3 dB (A) increase in sound levels, the allowed exposure period should be reduced by 50 percent.
- Periodic medical hearing checks should be performed on employees who are exposed to high noise levels.

Health and Safety Signs

Examples of signs that must be present at the rehabilitation site include but are not limited to the following (DOLIDAR, 2017):

- Wear safety helmets and reflective jackets
- Permit to work areas
- Falling Hazard, Use safety belt

- Watch for moving equipment
- Wear safety footwear
- Wear hearing protection
- Wear eye protection
- First aid
- Danger of electricity
- No smoking
- Work in progress
- Stop and go

First Aid and Injuries

The availability of first aid kits and the adoption of the following recommendations is essential in order to respond quickly and efficiently to any accident or injury:

- At least one laborer per each group of workers onsite should be appointed to respond to emergency cases, on condition that adequate first aid training is provided.
- One employee for every 25 employees on site should be trained in first aid. The assigned personnel should be provided with appropriate identification, including a red hard hat with a white "red cross" symbol and an identification badge (CDR, 2007).
- All workers onsite should know where the first aid facilities are located and how to adequately use first aid kits.
- A full list of nearby hospitals, medical centers and emergency contact numbers should be provided to workers onsite.
- All injuries or accidents at the rehabilitation site should be reported immediately and the contractor should maintain and keep a record of accidents or illnesses.
- Designing machines to eliminate trap hazards and ensuring that extremities are kept out of harm's way under normal operating conditions.
- Turning off or disconnecting machinery with exposed moving parts.
- Marking all energized electrical devices and lines with warning signs.
- Checking all electrical cords, cables and hand power tools for frayed and exposed cords and following manufacture recommendations for maximum permitted operational voltage.
- Protecting power cords and extensions from physical damages like traffic and environmental factors like getting wet from rain.
- Use mechanical assists to eliminate or reduce exertions required to lift heavy material, hold tools and work objects.

Personal Protective Equipment (PPE)

Proper use of PPEs is essential to limit the occurrence of occupational hazards. Accordingly, the following should be implemented (DOLIDAR, 2017):

• An adequate supply of suitable personnel protective equipment (PPE) such as hard hats, safety boots, reflective jackets, and others should be maintained.

- The PPEs (specifically hard hat and reflective jacket) provided to managers and safety officers should have a different color than the PPEs of the rehabilitation workers onsite.
- Ensure that workers wear PPEs all the time during working hours.
- Workers must be trained on the proper and effective use of personal protective equipment.
- Workers should be aware of the potential risks that they might encounter, in case of not wearing their PPEs.
- Where there is a risk of injury from falling objects, safety helmets must be provided, and worn by the workers.
- Adequate eye protection should be provided and worn whenever there is a possibility of eye injuries.
- When working in an area or with machines that have high noise levels, hearing protection must be worn.
- Gloves must be provided to the workers and the type of the gloves must be appropriate to the type of work being executed.
- Respiratory protection appropriate to a given working activity should be provided to the workers who are exposed to respiratory hazards.

The following PPE should be used when handling and working with asphalt (NIOSH, 2003):

- Wearing thermally insulated gloves to keep asphalt from burning or irritating the skin.
- Wearing long-sleeve shirts and long pants without cuffs and keeping the sleeves rolled down and close to the collar.
- Wearing Steel-toed safety shoes.
- Wearing a face shield, not just safety glasses.

The following mitigation measures should be adopted by labor when handling and working with asphalt (NIOSH, 2003):

- Never stick your head in an asphalt tank or mixing container.
- Never lean over a kettle. Stay upwind from asphalt if possible.
- Enclosing mixing and stirring operations.
- Stop what you're doing if you notice symptoms. Ask your foreman for advice.
- Keep asphalt off your skin and out of your eyes.
- If you do get asphalt in your eyes, flush with water for 15 minutes.
- Eating, drinking and smoking are prohibited during any asphalt activity.

6.1.8.2.Public Health and Safety (PHS)

Site Layout and Planning

- Designing carefully the rehabilitation site in order to avoid or reduce accidents due to trips, slips, and collisions (General layouts are set in Annex 3).
- Providing roads within the zones being rehabilitated with speed limits signs of 25 km/hr to decrease risks of collisions and accidents.

- Restricting access to the zones of unfinished works and providing guards to control entrances and exits.
- No work activities are to be conducted without the presence of barriers, temporary traffic lights, and flagmen if necessary, which are required to warn the public of the existing rehabilitation site and its activities.

Traffic Diversion

Exact locations and distances of detours are to be set by the site engineer. These points are set according to work progress, location and traffic. Moreover, illustrated detour signage should be displayed around the site as necessary. In addition, the approximate location of signs is shown on the drawings (Annex 3). Exact locations are to be determined on site upon engineer's approval.

- The contractor has to ensure access diversions for traffic at each stage of work and to provide all necessary requirements to facilitate the continuity of traffic circulation.
- Prior to any works, the contractor shall submit to the engineer a detailed method statement showing and describing the following:
 - The division of the works into phases and sections
 - The various traffic diversions related to each phase of the works.
 - The temporary diversion of the different services and utilities (avoid continuous disturbance).
- Adequate warning signs and security of the site, namely through barriers, should be provided during non-working hours.
- Where the pavement crosses service entrances (houses or shops) which are higher or lower than the pavement edge level, the contractor has to construct concrete steps as directed by the engineer on site. Steps are constructed wherever the difference in elevation between the entrance and pavement levels are more than 250 mm.
- In case where the pavement edge limit crosses a parking or a pedestrian footpath, a depressed sidewalk curb shall be applied as shown on drawings (Annex 3) and directed by the engineer.

Noise Emissions

- Noise levels should be maintained within the national permissible limits (presented in Table 2-4) and limited to working hours as allowed by obtained permits.
- Transportation of construction material during regular working hours should be minimized, when possible.

6.2 Mitigation Measures during Operation

6.2.1 Water and Soil Quality

The impacts of the project on water and soil quality were assessed as: direct, moderate, long-term, local, and irreversible, of medium likelihood of occurrence and of moderate significance. Therefore, the proposed mitigation measures include the following:

- All refueling and maintenance operations shall take place off-site, vehicles should be fueled up before arriving to the road section
- A spill response plan shall be in place and all workers should be trained on its implementation.
- Provision of adequate bins for collection and storage of waste material including litterbins and waste skips
- Preventing the overfilling of the waste containers placed on the road

6.2.2 **Air Quality**

The impacts on the air quality were assessed as: direct, moderate, short-term, local, and irreversible, of medium likelihood of occurrence and of medium significance. Therefore, the proposed mitigation measures include the following:

- Ensuring maintenance of all construction equipment regularly, at least once a month.
- Machinery and equipment should be equipped with air pollution control equipment that should be monitored regularly to ensure its effective operation.
- Avoiding idling time of machinery.
- Using dust-suppression methods to reduce emission of particulate matter into the surroundings.
- Prohibit dust-generating activities during excessively windy periods.
- Vehicle maximum speed limit in work zones should be decreased to 25 km/hr.

6.2.3 Acoustic Environment

The impacts on the acoustic environment were assessed as: direct, moderate, short-term, local, and reversible, of high likelihood of occurrence and of medium significance. Therefore, the main proposed mitigation measure includes applying an appropriate schedule for maintenance activities, for instance, from 8 am to 4 pm in order to avoid any works that may cause noise and vibration during nighttime. In addition, nighttime activities should be done using noise reducing means or low-noise technologies.

6.2.4 Biodiversity

Impacts were assessed as direct, moderate, local, long-term, irreversible, of high likelihood of occurrence, and of medium significance.

During the operation of the project, maintenance activities must be conducted properly in order to avoid spillages and natural habitats contamination. Further, road cross-section must be fixed during the rehabilitation phase to reduce the impact on biodiversity when roads are operational, for example, by flattening side slopes. This makes crossing easier for animals that find roads a physical barrier (WB). Also, providing longer sight lines for drivers is recommended as it can reduce collisions with animals by allowing more reaction time.

6.2.5 Energy Consumption

The impacts on energy consumption were assessed as: direct, low, short-term, local, and reversible, of moderate likelihood of occurrence and of medium significance. Therefore, in order to reduce energy consumption, the following should be applied:

- Equipment should be turned off when not in use.
- Vehicles should not be allowed to remain idle for long periods.
- Recording monthly fuel consumption.

6.2.6 Public and Workers Health and Safety

The impacts on health and safety are assessed as: direct, low, local, short-term, reversible, of medium likelihood of occurrence and of medium significance. Thus, in order to reduce the impacts on health and safety, the following mitigation measures should be applied:

- Ensure that during maintenance all employees utilize appropriate personal protective equipment (e.g. hard hats, steel toe boots, respirators) and are well trained on occupational health and safety.
- Ensure public safety by informing local citizens of the maintenance activities to be performed through the use of media, public announcements, and signage.

6.3 Social Mitigation Measures during Rehabilitation

6.3.1.1.Mitigation Measures on Socio-Economic Conditions of Surrounding Communities

(1) Traffic Disturbance and Nuisance

In order to reduce the impact of traffic disturbance and nuisance on the surrounding communities, the following measures should be implemented:

- Adequate warning, signing, delineation and channeling at least 500 m down and upgradient from the rehabilitation site must be provided by the project proponents.
- Movement of delivery vehicles outside the site should be restricted to off-peak traffic hours.
 - Speed limitation signs should be installed at the access points.
 - Full road closures won't be done as all closures will be of partial nature; detours will comprise of merely temporary diversions. In this context, the contractor has to prepare rehabilitation methods and program of work taking into consideration safety and non-stop traffic along the road (refer to Annex 3)
 - Commencement of works should not be allowed prior to placing all the required temporary signs, traffic lights, flagmen, etc... wherever and whenever required. Typical signs used are those that indicate the presence of a diversion ahead, the end of diversion, in addition to signs indicating there are works ahead, among others.
 - The contractor has to ensure access diversions for traffic at each stage of work and to provide all necessary requirements to facilitate the continuity of traffic circulation.

(2) Labor Influx and Labor Induced SEA

Although SEA risks towards women in the surrounding community is anticipated to be low, implementing measure to avoid the risk of SEA is essential.

Avoiding the risk of SEA will ensure that labor uphold acceptable behavioral manners when interacting with local communities. Therefore, in order to avoid the risk of SEA incidents towards female inhabitants of the surrounding communities, the following measures are highly recommended:

- Providing workers with the necessary training and awareness raising session on issues regarding SEA, prior to signing the CoC (refer Annex 4).
- Obliging employees to attend an induction training course prior to commencing work on site to ensure they are familiar with the company's commitments to address GBV, in specific, SEA and the project's CoC.
- Repeating training and awareness raising on a regular basis as new staff commence work on the project.
- Informing laborers regarding national laws that prosecute perpetrators of SEA
- Providing CoC in a language understood by the workers who will sign the CoC.
- Ensuring requirements in CoCs are clearly understood by those signing it.
- Ensuring that the sanctions embodied in the CoC are be clearly explained.
- Ensuring that workers at the rehabilitation site sign the Code of Conduct (CoC) (refer to Annex 4) that targets GBV risks, specifically SEA induced by labor influx, and penalizes the perpetrators of SEA.
- Verifying that GRM (refer to 8.2.1) is adequately implemented to record complaints from the surrounding communities, to find adequate resolutions and implement corrective actions.

(3) Obstruction of Access Routes to Sensitive Receptors

In order to minimize the temporary obstruction of access routes to residential units, schools, places of worship and hospitals, the contractor should ensure adequate and timely communication with the concerned municipalities and dissemination of project-related work schedule with the surrounding community. In other words, the nearby communities will be informed of the exact timing of activities prior to the commencement of works. Additionally, GRM should be clearly communicated and adequately disseminated.

Further the rehabilitation works should not be performed during peak traffic hours (e.g. works can take place when students are already at school). It is preferable to perform some of the works that are not noisy at night to ensure that access to surrounding schools and residential areas is not hindered. Also, during rehabilitation of long roads, the contractor should work on one small segment at a time, to avoid disturbance of the surrounding sensitive receptors for a long period of time.

6.3.1.2. Mitigation Measures on Socio-Economic Conditions of Labor

(1) Labor Induced SH

Although women participation in rehabilitation works is expected to be low, adequate measures should be addressed to avoid the risk for labor induced SH.

Therefore, laborers should be provided with training sessions and awareness campaigns on SH to ensure that they are aware of issues related to women, social norms and the importance of maintaining and respecting gender equality.

The CoC should be enforced to project laborers (in a language understood by all workers). Additionally, the Contractor should ensure that CoC requirements and sanctions to be applied, if breached, are well understood by signatories, prior to signing the CoC. Further, it is important to ensure that a proper GRM is established to address any kind of violations to the signed CoC.

(2) Child labor

The project should closely monitor the risk of child labor and should have measures in contracts to ensure that those below the working age are not hired and ensure that labor law of Lebanon is followed. In this context, a labor registry and age verification must be maintained during the whole rehabilitation phase. Also, penalty provisions should be available for hiring child labor.

Additionally, during the employment procedure, the contractor or subcontractor should abide by the Lebanese Labor Law dated 1946.

(3) Inadequate Labor Conditions

Safety and protection of workers should be ensured within the contracts provided by the contractor and continuous monitoring is required to maintain adequate labor and contractual conditions. Further, in order to counter inadequate working circumstances that would make both Syrian and low-skilled Lebanese worker at higher risk of exploitation, appropriate rules and regulations should be implemented in order to ensure the protection of laborers.

Contractors should be forced to abide by the specified Lebanese law determining the minimum wage and minimum working age for children, as per the law, and to comply with, working conditions and hours (as specified in the legal section).

(4) Social tensions and conflict over job-sharing and dissatisfaction with allocation of project-generated jobs.

Clear criteria for job selection and allocation should be adopted accounting for the ratio of Syrian and Lebanese community workers in Zahle Caza and types of positions available. Moreover, it is important to avoid competition between Syrian workforce willing to accept lower wages and skilled Lebanese labor. Hence, the Contractor should ensure a fair allocation of job opportunities, and most importantly non-discrimination and fair treatment (such as equal wages/benefits and working conditions) should be ensured among workers. In this context, clear communication with all affected workers and a robust GRM are essential to mitigate the potential risk of social tensions or dissatisfaction among Syrian and Lebanese workers.

(5) Under-participation or underemployment or discrimination of women

The following measures should be adopted to ensure women employment by the Contractor:

- Setting minimum percentage of women at the employment phase.
- The project should ensure that gender equality is attained when it comes to recruitment, salary levels and others
- Promoting the employment of females in appropriate jobs such as managerial or administrative positions and giving the opportunity to women to decide the suitable operations that they can perform
- Encouraging women through awareness campaigns on the importance of employment in such project in order to enhance their livelihoods.

6.3.1.3. Mitigation Measures on Cultural Resources

A chance-find procedure was developed to address the possibility of archaeological deposits becoming exposed during ground altering activities within the project area and to provide protocols to follow in the case of a chance archaeological find to ensure that archaeological sites are documented and protected as required (refer to Annex 7).

It is recommended that due to the moderate to high archaeological potential of the area (near Anjar citadel), all on site personnel and contractors be informed of the Archaeological Chance Find Procedure and have access to a copy while on site. Further, the ESMP requests close coordination between the Contractor and the Directorate General of Antiquities if needed for Zahle R3b.

6.4 Social Mitigation Measures during Operation

Rehabilitation works under RAP will lead to positive social impacts due to improvement in road conditions such as lighting. This will increase visibility which will contribute to safer environment for women and reduce the probability of SEA. However, some measures are necessary to ensure that positive impacts are maximized. These measures include the following:

- Ensure that workers during the maintenance phase are trained and well understood prior to signing the CoC that targets GBV risks (mainly SEA and SH) and penalizes the perpetrators of GBV.
- Ensure that GRM mechanism is functional to receive any public concerns throughout this phase and to address the received complaints within the set timeframes (specified in section 8.2).

7. Environmental and Social Management and Monitoring Plan

Environmental and social management and monitoring are essential to ensure that the identified impacts are maintained within the allowable levels, unanticipated impacts are mitigated at an early stage, and the expected project benefits are realized. Thus, the main aim is to assist in the systematic and prompt recognition of problems, encouraging effective preventive and mitigation measures and ultimately achieving the goal of good environmental and social performance. A sound understanding of environmental priorities and policies, properly managing the project, acknowledging the regulatory requirements and keeping updated operational information are fundamental to ensure the effective and satisfactory environmental performance.

7.1 Institutional Setup and Capacity Building

The project works will be executed on the main road network which is under the jurisdiction of the MoPWT. In Lebanon, donor-funded road works projects are implemented by CDR upon the request of the Council of Ministers (CoM). Therefore, in the context of REP project, CDR (Road and Transport Department) will execute the project on behalf of the Government/MoPWT.

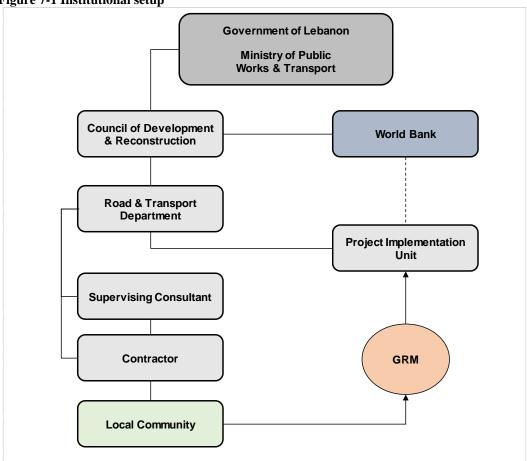
In order to achieve proper environmental management and monitoring, a clear, functional institutional structure was defined (refer to Figure 7-1). During the rehabilitation phase, the contractor would be the primary actor; ensuring compliance of works with the different items specified in the environmental and social management plan. Accordingly, the contractor will be supervised by several entities appointed by CDR. CDR will be responsible for constant monitoring of the rehabilitation works through weekly reports (sent by the contractor) and site visits, ensuring and enforcing mitigation measures.

More specifically, the CDR will develop a Project Implementation Unit (PIU) dedicated to the project, which includes social and environmental specialists to monitor and evaluate the project. Moreover, it will engage a supervising consultant to directly monitor the contractor. In this context, planning, implementation and supervision of environmental safeguards will thus take place at different stages (a) PIU, (b) Supervising Consultant, and (c) Contractor.

PIU will be responsible for providing the overall plan direction, technical support, appraisal and validation of environmental and social management plans, and monitoring of environmental compliance and progress reporting to the World Bank. The responsibility of implementation and management of environmental/social safeguards by the PIU will be coupled with the assignment of supervising consultant (focal point(s) for environmental and social safeguards) who will be in charge of ensuring sound application of the ESMP. Finally, implementation of the ESMPs will mainly be the contractors' duty and consequently the contractor will have to appoint qualified environmental, health and safety consultant and a social development consultant in order to ensure compliance with the ESMPs during the rehabilitation phase of the project.

The main concerned municipalities will be involved in managing and communicating citizens' potential complaints to the CDR (PIU).

Figure 7-1 Institutional setup



7.1.1 Training

Despite the institutions' previous experiences in implementing similar projects, institutional capacity development would be beneficial to ensure proper implementation and supervision of the suggested mitigation measures and monitoring program. For instance, human resources can be improved through training and regular follow-up.

In order to ensure safeguard procedure, instruments and monitoring needs of the REP are well understood by the contractor staff, CDR (i.e. the supervising consultant) will provide trainings. Trainings will aim to familiarize the contractor's staff on the following guidelines and instruments:

World Bank's safeguard policies;

National environmental regulations (the main social and environmental legal texts listed in the legal section of this ESMP);

Safeguards planning, management and monitoring requirements of the REP as specified in the ESMP;

GRM

7.2 Mitigation Plans

7.2.1 Environmental and Social Mitigation Plans

Source of Impact	Project Activities	Proposed Mitigation Measures	Responsibility	Cost Estimation (USD)
Emission				
Air Emissions/Odors	Generation of dusts, exhaust gases, and odors from pavement reconstruction and others activities	 Ensuring maintenance of all construction equipment regularly, at least once a month. Machinery and equipment should be equipped with air pollution control equipment that should be monitored regularly to ensure its effective operation. Using dust-suppression methods to reduce emission of particulate matter into the surroundings. Prohibit dust-generating activities during excessively windy periods. Vehicle maximum speed limit in work zones should be decreased to 25 km/hr. Give a special attention to the agricultural lands, the residential areas and the Citadel Avoiding idling time of machinery. Ensuring regular maintenance of vehicles. 	Project contractors / consultant	Included in the rehabilitation Cost
Acoustic Environment	Construction equipment noise and vibrations, earth manipulating activities from pavement milling and drainage excavations	 Applying an appropriate schedule for maintenance activities, for instance, from 8 am to 4 pm in order to avoid any works that may cause noise and vibration during nighttime (with coordination with relevant municipalities and main stakeholders) Nighttime activities should be done using noise reducing means or low-noise technologies. Using vehicles and equipment that meet national standards for noise and vibration. Regular maintenance of the machinery, equipment and vehicle should be carried out to prevent excessive noise. Publishing and registering allowed working time of construction machines with local authorities and ensuring strict compliance with set times. Restricting the use of noisy machines and/or adopting noise- 	Project contractors / consultant	Included in the rehabilitation Cost

- P-109 -Geoflint s.a.r.l, Lebanon

Solid Waste and Wastewater Generation	Generation of rehabilitation wastes and domestic-like wastes and wastewater	reducing means (silencers) for construction machines, especially near sensitive areas. Good site practices including the effective disposal of all wastes generated on-site should be adopted. The generated waste onsite should be properly segregated at source into recyclables and organic waste in appropriately labelled waste bins. Sorting at source of domestic and general waste should be implemented. Sufficient waste disposal points must be provided and regular collection for disposal must take place near the road. Adequate bins for collection and storage of waste materials should be provided. Prevent the overfilling of the waste containers. Domestic-like waste shall be removed daily from the site and should be collected by either the concerned municipality or the waste collection company. Excavated soil should be stored and transported offsite to a nearest licensed dumpsite due to possible heavy metal contamination. Any excavated unsuitable material should be removed from site within 24 hours. Reuse of contaminated soil material is prohibited and random disposal of this material in open abandoned areas is never allowed. In case of linking the portacabin toilet to a polyethylene storage tank, the following should be done: A specialized contractor should be selected to periodically collect the wastewater from the polyethylene tank. The supervising consultant should inspect it regularly to check for any leakages and to ensure that the generated wastewater is properly collected before it's full.	Project contractors / consultant	Included in the rehabilitation Cost
Accidental Releases	Accidental spills of construction material, and storm water runoff	 All refueling and maintenance operations shall take place offsite, vehicles should be fueled up before arriving to the road section A spill response plan shall be in place and all workers should be trained on its implementation. 	Project contractors / consultant	Included in the rehabilitation Cost

Geoflint s.a.r.l, Lebanon - P-110 -

		 Control of Stormwater Runoff In case of temporary storage of excavated materials, accidental contamination or spills of the removed soil should be avoided to limit contamination of storm water runoff and in turn the surrounding streams. Any stockpiled construction material should be covered with an impermeable layer to avoid contamination of stormwater runoff. 		
Soil Manipulation	Soil erosion and sedimentation from drainage or sidewalks excavations	 Installation of retaining walls before starting with drainage ditch excavations to block soil erosion Excavations for drainage channels should be carried out in complete precision Placement of geotextile silt traps as appropriate, especially in areas close to water bodies (i.e. Zahle R3a, R3b and R3c). 	Project contractors / consultant	Included in the rehabilitation Cost
Existing Infrastructure	Interference of pavement drilling and milling with infrastructure	 Prepare procedures for rapid notification to the concerned Municipality or public entity and assistance with reinstatement, in the event of any disruption of public utilities. Splitting works into the road segments will be done to ensure quick progression through road while causing minimal disruption to traffic. 	Project contractors / consultant	Included in the rehabilitation Cost
Resources Consumption	Increase energy demand	 Ensuring that equipment that are not in use are turned off. Conducting regular maintenance and efficient operation of machinery. Vehicles should not be allowed to remain idle for long periods. Recording monthly fuel consumption. 	Project contractors / consultant	Included in the rehabilitation Cost
Biological Resources	Changes in natural habitat and biodiversity	 A waste management plan must be adopted to avoid contaminating the soil and water and hence affecting the local biota; Workers should be instructed to protect flora and fauna when feasible as well as their habitats; Washing of vehicles and machinery should be done offsite and away from particular biotopes (wooded lands and riparian ecosystems); 	Project contractors / consultant	Included in the rehabilitation Cost

Geoflint s.a.r.l, Lebanon - P-111 -

		 Solid waste, rehabilitation debris should not be dumped into the natural habitat; Restricting the use of noisy machines and/or adopting noise-reducing means (silencers) for construction machines, especially near sensitive areas (wooded lands); Water spraying must be done frequently in order to avoid dust accumulation on adjacent vegetation (Zahle roads involves numerous agricultural lands: Zahle R3b section 1, R3c section 3, the road segments between stations [0+000 – 1+600] of Zahle 3b section 2 and [0+000 - 1+600] and [3+400 - +4+615] of Zahle R3a and the first segment of Zahle R3c section). Road cross-section must be fixed during the rehabilitation phase to reduce the impact on biodiversity, for example, by flattening side slopes. This makes crossing easier for animals that find roads a physical barrier (WB). Also, providing longer sight lines for drivers is recommended as it can reduce collisions with animals by allowing more reaction time. Where historical remains, antiquity, or any other object of 		
Physical Cultural Resources	Excavation, movement, or disturbance of soils during the rehabilitation works have the potential to impact archaeological materials, if present.	 cultural or archaeological importance are unexpectedly discovered during rehabilitation works in an area that is previously known for its archaeological interest (area near Zahle R3b section 2, Anjar), the procedures indicated in the Archeological chance Find procedure (Annex 7) should be applied. Stop rehabilitation activities and notify the responsible authorities, the General Directorate of Antiquities and local authorities (within less than 24 hours). 	Project Contractors/Consultant	Not included in the rehabilitation Cost
Visual intrusion	Day time and night time rehabilitation works	 Covering of temporary stockpiled excavations on the side of the road Ensuring that the light source is the minimum intensity for the required purpose; Ensuring that lights are turned off by timer or manually when they are not needed; Ensuring that fittings are chosen that direct light accurately to where it is needed; 	Project contractors / consultant	Included in the rehabilitation Cost

Geoflint s.a.r.l, Lebanon - P-112 -

	 Labor influx and Labor-induced SH and SEA Workers tension (Syrian/Lebanese ratio) Child labor Inadequate labor conditions Traffic disturbance Obstruction of Access Routes to Sensitive Receptors 	 Ensuring that the type of light chosen is the least likely to cause light pollution; Socio-Economic Conditions of Surrounding Communities Traffic Disturbance and Nuisance Adequate warning, signing, delineation and channeling at least 500 m down and up-gradient from the rehabilitation site must be provided by the project proponents. Movement of delivery vehicles outside the site should be restricted to off-peak traffic hours. Speed limitation signs should be installed at the access points. Contractor should ensure adequate and timely communication with the concerned municipalities and dissemination of project-related work schedule with the surrounding community and dessimination of project GRM (i.e. before commencement of work). Full road closures won't be done as all closures will be of partial nature; detours will comprise of merely temporary diversions. In this context, the contractor has to prepare rehabilitation methods and program of work taking into consideration safety and non-stop traffic along the road (refer to Annex 3) The coordination with the relevant municipalities to inform residents and potential affected people about the rehabilitation program and to disseminate the project GRM must take place before commencement of work. Commencement of works should not be allowed prior to placing all the required temporary signs, traffic lights, flagmen, etc wherever and whenever required. Typical signs used are those that indicate the presence of a diversion ahead, the end of diversion, in addition to signs indicating there are works ahead, among others. The contractor has to ensure access diversions for traffic at each stage of work and to provide all necessary requirements to facilitate the continuity of traffic circulation. 	Project contractors / consultant	Included in the rehabilitation Cost
--	--	---	----------------------------------	-------------------------------------

Geoflint s.a.r.l, Lebanon - P-113 -

Labor Influx and Labor Induced SEA
• Providing workers with the necessary training and awareness raising session on issues regarding SEA, prior to signing the CoC (refer to Annex 4).
Obliging employees to attend an induction training course prior to commencing work on site to ensure they are familiar with the company's commitments to address GBV, in specific, ORD 1.11
 SEA and the project's CoC. Repeating training and awareness raising on a regular basis as new staff commence work on the project.
Informing laborers regarding national laws that prosecute perpetrators of SEA
Providing CoC in a language understood by the workers who will sign the CoC.
Ensuring requirements in CoCs are clearly understood by those signing it. The state of
 Ensuring that sanctions embodied in the CoC are be clearly explained. Ensuring that workers at the rehabilitation site sign the Code
of Conduct (CoC) (refer to Annex 4) that targets GBV risks, specifically SEA induced by labor influx, and penalizes the perpetrators of SEA.
Verifying that GRM is adequately implemented to record complaints from the surrounding communities, to find adequate resolutions and implement corrective actions.
Obstruction of Access Routes to Sensitive Receptors
• In order to minimize the temporary obstruction of access routes to residential units, schools, places of worship and hospitals, the contractor should ensure adequate and timely communication with the concerned municipalities and dissemination of project-related work schedule with the surrounding community and the dissemination of external GRM.

Geoflint s.a.r.l, Lebanon - P-114 -

- Nearby communities should be informed of the exact timing of activities prior to the commencement of works.
- The rehabilitation works should not be performed during peak traffic hours (e.g. works can take place when students are already at school).
- It is preferable to perform some of the works that are not noisy at night to ensure that access to surrounding schools and residential areas is not hindered.
- During rehabilitation of long roads, the contractor should work on one small segment at a time, to avoid disturbance of the surrounding sensitive receptors for a long period of time.

Socio-Economic Conditions of Labor

Labor Induced SH

- Laborers should be provided with training sessions and awareness campaigns on SH
- CoC should be enforced to project laborers (in a language understood by all workers).
- The Contractor should ensure that CoC requirements and sanctions to be applied, if breached, are well understood by signatories, prior to signing the CoC.
- The Contractor should ensure that a proper GRM is established to address any kind of violations to the signed CoC.

Child Labor

- The project should closely monitor the risk of child labor and should have measures in contracts to ensure that those below the working age are not hired and ensure that labor law of Lebanon is followed.
- Labor registry and age verification must be maintained during the whole rehabilitation phase.
- Penalty provisions should be available for hiring child labor.

Geoflint s.a.r.l, Lebanon - P-115 -

Dar Al Handasan Nazin Taleb & Partners		
	During the employment procedure, the contractor or subcontractor should abide by the Lebanese Labor Law dated 1946.	
	Inadequate Labor Conditions	
	• Safety and protection of workers should be ensured within the contracts provided by the contractor	
	Continuous monitoring is required to maintain adequate labor conditions.	
	 Appropriate rules and regulations should be implemented in order to ensure the protection of laborers. 	
	Contractors should be forced to abide by the specified Lebanese law determining the minimum wage and minimum working age for children.	
	• Contractor must comply with Decision 29/1 dated 2018 which restricts significant number of jobs to Lebanese only and allows Syrians to occupy jobs that are not restricted to Lebanese.	
	Social tensions and conflict over job-sharing and dissatisfaction with allocation of project-generated jobs.	
	Clear criteria for job selection and allocation should be adopted accounting for the ratio of Syrian and Lebanese community workers in Zahle Caza and types of positions available.	
	• It is important to avoid competition between Syrian workforce willing to accept lower wages and skilled Lebanese labor.	
	The Contractor should ensure a fair allocation of job opportunities, and most importantly non-discrimination and fair treatment should be ensured among workers. (such as equal contractual wages/benefits and working conditions)	
	should be also ensured among workers. • Clear communication with all affected workers and a robust	
	GRM are essential to mitigate the potential risk of social	

Geoflint s.a.r.l, Lebanon - P-116 -

		tensions or dissatisfaction among Syrian and Lebanese workers. Under-participation or underemployment or discrimination of women Setting minimum percentage of women at the employment phase. The project should ensure that gender equality is attained when it comes to recruitment, salary levels and others Promoting the employment of females in appropriate jobs such as managerial or administrative positions and giving the opportunity to women to decide the suitable operations that they can perform Encouraging women through awareness campaigns on the importance of employment in such project in order to enhance their livelihoods.		
Occupational Health and Safety Hazards	Rehabilitation activities	 Specific measures according to WBG (2007) to limit impacts due to the open nature of rehabilitation sites and their proximity to the community include: Measures to prevent unauthorized access to dangerous areas should be in place Openings should be sealed by gates or removable chains Fall prevention and protection measures should be implemented, such as the installation of guardrails with midrails and toe boards at the edge of any fall hazard area Signage should be in accordance with international standards and be well known to, and easily understood by workers, visitors and the general public as appropriate Marking all energized electrical devices and lines with warning signs Establishing rights-of-way, site speed limits, vehicle inspection requirements, operating rules and procedures, and control of traffic patterns or direction Training of Personnel 	Project contractors / consultant	Included in the rehabilitation Cost

Geoflint s.a.r.l, Lebanon - P-117 -

	The following trainings should be implemented (Muiruri & Mulinge, 2014):	
	 Ensure that all workers are given proper site-specific instructions on occupational health and safety prior to commencing work. The Occupational Health and Safety training should consist of hazard awareness and control measures. The training should ensure proper usage of personal protective equipment (PPE). The trainees should acquire knowledge of emergency 	
	procedures and preventive actions.	
	 Refresher training should be provided periodically, if skills are not frequently used. 	
	Noise Emissions	
	According to WBG (2007), the following should be implemented:	
	• Employees should not be exposed to a noise level greater than 85 dB (A) for a duration of more than 8 hours per day without hearing protection.	
	 Another way of protection can be achieved through limiting the duration of noise exposure. For instance, for every 3 dB (A) increase in sound levels, the allowed exposure period should be reduced by 50 percent. 	
	Periodic medical hearing checks should be performed on	

employees who are exposed to high noise levels.

• Wear safety helmets and reflective jackets

Examples of signs that must be present at the rehabilitation site include but are not limited to the following (DOLIDAR, 2017):

Health and Safety Signs

Geoflint s.a.r.l, Lebanon - P-118 -

Dar Al Handasah Nazih Taleb & Partners		
	Permit to work areas	
	• Falling Hazard, Use safety belt	
	Watch for moving equipment	
	Wear safety footwear	
	Wear hearing protection	
	Wear eye protection	
	• First aid	
	Danger of electricity	
	No smoking	
	Work in progress	
	• Stop and go	
	First Aid and Injuries	
	The availability of first aid kits and the adoption of the following	
	recommendations is essential in order to respond quickly and	
	efficiently to any accident or injury:	
	. At least one lebourges and some of suppliers and to should	
	• At least one laborer per each group of workers onsite should	
	be appointed to respond to emergency cases, on condition that adequate first aid training is provided.	
	One employee for every 25 employees on site should be	
	trained in first aid. The assigned personnel should be provided	
	with appropriate identification, including a red hard hat with a	
	white "red cross" symbol and an identification badge (CDR,	
	2007).	
	All workers onsite should know where the first aid facilities	
	are located and how to adequately use first aid kits.	
	A full list of nearby hospitals, medical centers and emergency	
	contact numbers should be provided to workers onsite.	
	• All injuries or accidents at the rehabilitation site should be	
	reported immediately and the contractor should maintain and	
	keep a record of accidents or illnesses.	
	• Turning off or disconnecting machinery with exposed moving	
	parts.	
	Marking all energized electrical devices and lines with	

Geoflint s.a.r.l, Lebanon - P-119 -

warning signs.

- Checking all electrical cords, cables and hand power tools for frayed and exposed cords and following manufacture recommendations for maximum permitted operational voltage.
- Use mechanical assists to eliminate or reduce exertions required to lift heavy material, hold tools and work objects.

Personal Protective Equipment (PPE)

Proper use of PPEs is essential to limit the occurrence of occupational hazards. Accordingly, the following should be implemented (DOLIDAR, 2017):

- An adequate supply of suitable personnel protective equipment (PPE) such as hard hats, safety boots, reflective jackets, and others should be maintained.
- The PPEs (specifically hard hat and reflective jacket) provided to managers and safety officers should have a different color than the PPEs of the rehabilitation workers onsite.
- Ensure that workers wear PPEs all the time during working hours.

The following PPE should be used when handling and working with asphalt (NIOSH, 2003):

- Wearing thermally-insulated gloves to keep asphalt from burning or irritating the skin.
- Wearing long-sleeve shirts and long pants without cuffs and keeping the sleeves rolled down and close to the collar.
- Wearing Steel-toed safety shoes.
- Wearing a face shield, not just safety glasses.

The following mitigation measures should be adopted by labor when handling and working with asphalt (NIOSH, 2003):

- Never stick your head in an asphalt tank or mixing container.
- Never lean over a kettle. Stay upwind from asphalt if possible.
- Enclosing mixing and stirring operations.

Geoflint s.a.r.l, Lebanon - P-120 -

		 Stop what you're doing if you notice symptoms. Ask your foreman for advice. Keep asphalt off your skin and out of your eyes. If you do get asphalt in your eyes, flush with water for 15 minutes. Eating, drinking and smoking are prohibited during any asphalt activity. Site Layout and Planning 		
Public Health and Safety	Rehabilitation activities	 Designing carefully the rehabilitation site in order to avoid or reduce accidents due to trips, slips, and collisions Providing roads within the zones being rehabilitated with speed limits signs of 25 km/hr to decrease risks of collisions and accidents. Restricting access to the zones of unfinished works and providing guards to control entrances and exits. No work activities are to be conducted without the presence of barriers, temporary traffic lights, and flagmen if necessary, which are required to warn the public of the existing rehabilitation site and its activities Traffic Diversion Exact locations and distances of detours are to be set by the site engineer. These points are set according to work progress, location and traffic. Moreover, illustrated detour signage should be displayed around the site as necessary. In addition, the approximate location of signs is shown on the drawings (Annex 3). Exact locations are to be determined on site upon engineer's approval. The contractor has to ensure access diversions for traffic at each stage of work and to provide all necessary requirements to facilitate the continuity of traffic circulation. Prior to any works, the contractor shall submit to the engineer a detailed method statement showing and describing the following: 	Project contractors / consultant	Included in the rehabilitation Cost

Geoflint s.a.r.l, Lebanon - P-121 -

The division of the works into phases and sections	
• The various traffic diversions related to each phase of	
the works.	
The temporary diversion of the different services and utilities (avoid continuous disturbance).	
Adequate warning signs and security of the site, namely	
through barriers, should be provided during non-working	
hours.	
Where the pavement crosses service entrance (houses or	
shops) which are higher or lower than the pavement edge	
level, the contractor has to construct concrete steps as directed	
by the engineer on site. Steps are constructed wherever the	
difference in elevation between the entrance and pavement	
levels are more than 250 mm.	
• In case where the pavement edge limit crosses a parking or a	
pedestrian footpath, depressed sidewalk curb shall be applied	
as shown on drawings (Annex 3) and directed by the engineer.	
as shown on drawings (rimen s) and directed by the engineer.	
Noise Emissions	
Noise levels should be maintained within the national	
permissible limits (presented in Table 2-4) and limited to	
working hours as allowed by obtained permits.	
Transportation of construction material during regular	
working hours should be minimized, when possible.	
working nours should be infilliffized, when possible.	

Table 7-2 Environmental Management Plan in Operation Phase

Sou	rce of Impact	Project Activities	Mitigation Measures	Responsibility	Cost Estimation (USD)	
Emi	Emission					

Geoflint s.a.r.l, Lebanon - P-122 -

Air Emissions	Dust and exhaust emissions	 Ensuring maintenance of equipment used in road maintenance activities (e.g. shovel, steel roller, excavator) regularly, at least once a month. Machinery and equipment should be equipped with air pollution control equipment that should be monitored regularly to ensure its effective operation. Avoiding idling time of machinery. Using dust-suppression methods to reduce emission of particulate matter into the surroundings. Prohibit dust-generating activities during excessively windy periods. Vehicle maximum speed limit in work zones should be decreased to 25 km/hr. 	Project contractors / consultant	Included in the rehabilitation Cost
Acoustic pollution	Vehicle and equipment noise from maintenance activity	 Applying an appropriate schedule for maintenance activities, for instance, from 8 am to 4 pm in order to avoid any works that may cause noise and vibration during nighttime. Nighttime activities should be done using noise reducing means or low-noise technologies. 	 Contractor during the first year Municipalities and MoPWT after the one-year period 	Secured by responsible party
Solid waste and Wastewater Generation	Accidental spills and Generated domestic solid waste and wastewater during maintenance	 All refueling and maintenance operations shall take place off-site, vehicles should be fueled up before arriving to the road section A spill response plan shall be in place and all workers should be trained on its implementation. Provision of adequate bins for collection and storage of waste material including litterbins and waste skips Preventing the overfilling of the waste containers placed on the road Proper disposal of any generated wastewater during maintenance activities 	 Contractor during the first year Municipalities and MoPWT after the one-year period 	Secured by responsible party
Depletion of Resources				
Biological Resources	Light and noise pollution – negative effect on	• When conducting maintenance activities, a waste management plan must be set to avoid contaminating the nearby streams and affecting	Contractor during the first year	Secured by responsible party

Geoflint s.a.r.l, Lebanon - P-123 -

	biodiversity (fauna and flora)	the local biodiversity. Moreover, restricting the use of noisy machines, especially near sensitive areas (maquis ecosystems). • Install silencers to the maintenance machines • Road cross-section must be fixed during the rehabilitation phase to reduce the impact on biodiversity when roads are operational, for example, by flattening side slopes. This makes crossing easier for animals that find roads a physical barrier (WB). Also, providing longer sight lines for drivers is recommended as it can reduce collisions with animals by allowing more reaction time.	Municipalities and MoPWT after the one-year period	
Resources Consumption	Energy Consumption	 Equipment should be turned off when not in use. Vehicles should not be allowed to remain idle for long periods. Recording monthly fuel consumption. 	 Contractor during the first year Municipalities and MoPWT after the one-year period 	Included in the Construction Cost
Other Impacts			_	
Health and Safety Hazards	Maintenance related accidents	 Ensure that during maintenance all employees utilize appropriate personal protective equipment (e.g. hard hats, steel toe boots, respirators) and are well trained on occupational health and safety. Ensure public safety by informing local citizens of the maintenance activities to be performed provided through the use of media, public announcements, and signage Signage should be in accordance with international standards and be well known to, and easily understood by workers, visitors and the general public as appropriate Marking all energized electrical devices and lines with warning signs Establishing rights-of-way, site speed limits, vehicle inspection requirements, operating rules and procedures, and control of traffic patterns or direction Ensure that all workers are given proper site-specific instructions on occupational health and safety prior to commencing work. The Occupational Health and Safety training should consist of hazard awareness and control measures. The training should ensure proper usage of personal protective equipment (PPE). 	 Contractor during the first year Municipalities and MoPWT after the one-year period 	Secured by responsible party

Geoflint s.a.r.l, Lebanon - P-124 -

ESMP Report
Zahle Caza

G · · ·	GBV risks and	• Ensure that workers during the maintenance phase sign the CoC that targets GBV risks and penalizes the perpetrators of GBV.	the first year	Secured by
Social	public complaints	• Ensure that GRM mechanism is functional to receive any public	 Municipalities and 	responsible
		concerns throughout this phase and to address the received	MoPWT after the	party
		complaints within the set timeframe (specified in section 8.2)	one-year period	

Geoflint s.a.r.l, Lebanon - P-125 -

7.3 Monitoring Plan

Environmental and social monitoring is one of the most important parts of an efficient and coherent operation of a project. All environmental and social requirements and restrictions from authorities, project owners and local communities are interlinked and form the primary reference for monitoring and evaluation. In other words, monitoring aims to ensure that all project activities undertaken are environmentally and socially sound, while considering the mitigation measures discussed in the previous section.

It does so by defining a clear set of measurable indicators in an attempt to properly evaluate the project's performance from both an environmental and a social aspect. These indicators, also known as Key Performance Indicators (KPIs), can then be used to assess the project's implementation in a timely manner. Consequently, they assist in the early detection of any deviations from the project's goals. It is important to note that the assessment of all proposed measures is vital to ensure their proper implementation and the optimal operation of the project.

This allows the involved parties to take any corrective measures and limit any unsatisfactory performance if such a case arises. It also allows them to accurately communicate the performance of the project with regulators, the public, or other stakeholders.

Monitoring involves the observation, review, and assessment of onsite activities (including parameters) to ensure adherence to regulatory standards and the suggestions made to lessen negative impacts.

7.3.1 <u>Monitoring Plan Implementation</u>

Contractors shall employ qualified environmental and health officers/inspectors responsible for monitoring project activities. Their aim is to ensure that the proposed activities, including the suggested mitigation measures, are properly implemented during the rehabilitation phase. The relevant ministries would also be expected to follow up, if deemed necessary, on the proper implementation and abidance by the relevant laws and regulations.

Monitoring during the operational phase is mainly the responsibility of CDR and any concerned local authorities, namely the relevant municipalities. The KPIs for this project are listed in Table 7-3.

Table 7-3 Key performance indicators for the monitoring plan

Parameter	Standard/Indicator	Phase
	Lebanese Stack Emission Standards	
Air quality	Lebanese Exhaust Emissions Standards for	
	Vehicles	D-1-1-1114-41-11-11-1
Occupational	Number of accidents and working days lost	Rehabilitation and
health and	Health and Safety Guidelines	post
safety	Compliance with Lebanese Labor Law	rehabilitation
Public safety	Number of accidents involving public safety	phase
Noise levels	Lebanese Noise Emission Limits for Outdoor	
INDISC IEVEIS	Areas	

- P-126 -

Soil and water quality	Compliance with Lebanese Standards for the Discharge of wastewater to sewage network/ surface water		
Cultural Resources	If present, compliance with OP4.11 and Lebanese regulations (steps indicated in Archeological Chance Procedure)		
Others	Labor age, labor wage, percentage of women in labor, work injuries, code of conduct trainings, number of grievances (internal and/or external)		

The monitoring requirements associated with the management strategies which should be implemented during rehabilitation and operation are outlined in Table 7-4 and Table 7-5.

Table 7-4 Environmental Monitoring Plan in Rehabilitation Phase

Impact	Parameters to Monitor	Frequency	Monitoring Location	Monitoring Method	Standard/Guidelines National/International	Monitoring Responsibility	Institution al Follow- up	Approximate Cost (USD/year)
Emissions								
Air Emissions/G HG/Dust	PM2.5-10, SO _x , NOx, O ₃ , CO, Total Suspended Particles (TSP)	Testing once during the project life and weekly inspection	Construction vehicles exhaust Around rehabilitation site for dust	Single point sampling (at one quarter the diameter across the stack/source) Visual opacity measurement (smoke inspection)	Particulate Matter (PM _{<10}) 80 μg/m ³ Sulfur dioxide (SO ₂) 120 μg/m ³ Nitrogen dioxide (NO ₂) 150 μg/m ³	Supervising Consultant	CDR (PIU)	(400 per test)
Noise	Noise Levels (Lmin, Lmax, and Leq)	Monthly during noisy operation	Around the rehabilitation site, especially near loud machinery and major rehabilitation activities	One sample per location (near sensitive receptors)	Refer to Table 2-7	Supervising Consultant	CDR (PIU)	Included in rehabilitation Cost
WW Generation	pH, Temperature: max, BOD, COD, Sulfate, Fecal Coliform, Total Coliform, Suspended solids, Oil and grease	Before commence ment of work and bi-annually	Sediment trap at downstream assigned for contaminated stormwater runoff	Two samples at effluent of chosen sediment trap	pH: 6-9 Temperature: max 30 °C BOD: 25 mg/L COD: 125 mg/L Sulfate: 1 mg/L Fecal Coliform: 0 CFU/100ml Total Coliform: 0CFU/100ml at 37°C Suspended solids: 60 mg/L Oil and grease: 50 mg/L	Supervising Consultant	CDR (PIU)	600
	Domestic-like wastewater	Daily	Polyethylene storage tank (in case portacabin toilet is not linked to WW network)	Visual inspection	Prohibit leaks from tank Prohibit overfilling of tank	Supervising Consultant	CDR (PIU)	Included in rehabilitation Cost

Geoflint s.a.r.l, Lebanon - P-128 -

Impact	Parameters to Monitor	Frequency	Monitoring Location	Monitoring Method	Standard/Guidelines National/International	Monitoring Responsibility	Institution al Follow- up	Approximate Cost (USD/year)
Accidental Releases	Number of spills/leaks (of lubricants, oil, fuel, or other chemicals)	Weekly	Around the rehabilitation site, especially near equipment, material, and storage tanks	Visual inspection	N.A.	Supervising Consultant	CDR (PIU)	Included in rehabilitation Cost
Depletion of Re	esources							
Energy Resources	Fuel consumption rates	Monthly	At fuel storage tanks area	Respective to fuel consumed	N.A	Supervising Consultant	CDR (PIU)	Included in rehabilitation Cost
Biological Resources	Ecological audit for particular biotopes	Weekly	Riparian habitats near water channels and streams	Samples and photos per location and GPS point	N.A	Supervising Consultant	CDR (PIU)	Included in rehabilitation Cost
Socio-Economi	С							
GBV	Code of conduct trainings Signed forms Dates of training	Bi-annually	At training locations	Respective to the amounts of trainings conducted	N.A.	Supervising Consultant	CDR (PIU)	Included in rehabilitation Cost
	GBV-related internal grievances	Monthly	At each rehabilitation zone	Received complaints and GRM records	N.A.	Supervising Consultant	CDR (PIU)	Included in rehabilitation Cost
OHS	Total number of work injuries OHS-related internal grievances OHS-related trainings	Continuous ly	At each rehabilitation zone	Visual inspection Employee records	N.A.	Supervising Consultant	CDR (PIU)	Included in rehabilitation Cost
	Visual field inspections Verbal complaints by workers Ensure use of PPE	Continuous ly	Around rehabilitation site and used roads	Continuous visual inspection	N.A	Supervising Consultant	CDR (PIU)	Included in rehabilitation Cost
Social Tensions and	Number of related grievances	Monthly	Around the rehabilitation sites Employee records	Received complaints and records	N.A.	Supervising Consultant	CDR (PIU)	-

Geoflint s.a.r.l, Lebanon - P-129 -

Impact	Parameters to Monitor	Frequency	Monitoring Location	Monitoring Method	Standard/Guidelines National/International	Monitoring Responsibility	Institution al Follow- up	Approximate Cost (USD/year)
Conflicts over Job-Sharing	Percentage of workers (based on gender, nationality)							
Obstructing Access to Amenities	Type, location, and duration of amenity to which access was obstructed	Daily	At rehabilitation sites	Visual inspection	N.A.	Supervising Consultant	CDR (PIU)	Included in rehabilitation Cost
Working conditions	Labor's wages	Monthly	Laborers' contracts	Workers complaints records Labor law verification	N.A.	Supervising Consultant	CDR (PIU)	-
Child labor	Labor's age	Monthly	Laborers' records/ files	Labor registry and age verification Labor law verification	N.A.	Supervising Consultant	CDR (PIU)	-
Underemploy ment of Women	Percentage of female employees in workforce	Bi-annually	Laborers' records/ files	Labor registry	N.A.	Supervising Consultant	CDR (PIU	-
Other Grievances	Internal and external grievance reports	Weekly or upon grievance occurrence	At each rehabilitation zone	Complaints records	N.A.	Supervising Consultant	CDR (PIU	Included in rehabilitation Cost
Other Impacts								
Visual intrusion	Dust pollution (opacity)	Daily	At dust generating activities	Several photographs per location + opacity measurement	N.A	Supervising Consultant	CDR (PIU)	Included in rehabilitation Cost
Damage to existing infrastructure	Type, size, and number of damaged infrastructure entities	Daily	Around the rehabilitation site.	Visual inspection	N.A.	Supervising Consultant	CDR (PIU)	

Geoflint s.a.r.l, Lebanon - P-130 -

Table 7-5 Environmental Monitoring Plan in Operation Phase

Impacts	Parameters to Monitor	Frequency	Monitoring Location	Monitoring Method	Standard/Guidelines National/International	Monitoring Responsibility	Approximate Cost (USD/year)
Emissions							
Noise	Noise Levels (Lmin, Lmax, and Leq)	Bi-annually or upon complaints	Along the two concerned roads near sensitive receptors and complainers	One sample per location	Refer to Table 2-7	Supervising Consultant	Included in rehabilitation Cost
WW Generation	VW Generation Leakages, spillages, improper discharges, etc.		Upon maintenance routine, at wastewater piping system	Visual Inspection	N.A.	Supervising Consultant	Included in rehabilitation Cost
Other Impacts							
Social External complaints or grievances		Bi-annually or upon complaints	Along the two concerned roads	Received complaints and records	N.A.	Supervising Consultant	Included in rehabilitation Cost
Road Safety Road Safety		Annually	Along the two concerned roads	Visual inspection (of accident logs containing the mentioned data)	N.A.	Supervising Consultant	Included in rehabilitation Cost

Geoflint s.a.r.l, Lebanon - P-131 -

7.3.2 <u>Documentation and Reporting</u>

Monitoring yields lots of data regarding project performance. As a result, proper documentation is necessary for two reasons: first to prepare and send performance reports to the concerned parties and second to analyze the acquired data and implement changes when necessary. In this context, monitoring reports will take place as described below.

Contractor's Health and Safety officers submit compliance reports to the Environmental Supervision Consultants on a monthly basis.

The Environmental Supervision Consultants review and approve contractor reports and submit them to PIU on a monthly basis.

PIU submits environmental/social progress as part of their quarterly project progress reports to the WB on a quarterly basis.

In case of severe incidents (e.g. fatality on site) immediate reporting within 24 hours to CDR and within 48 hours to the WB must be done.

In case of unexpected discovery of historical remains, antiquity, or any other object of cultural or archaeological importance, rehabilitation activities must stop and the responsible authorities, the General Directorate of Antiquities and local authorities must be notified (within less than 24 hours). This process must be documented.

7.3.3 Guidelines for Health and Safety Plan during Rehabilitation

An effective Occupational Health and Safety Plan, in line with World Bank guidelines, for rehabilitation be submitted by the Contractor and approved by the appointed supervising Consultant prior commencement of works. The plan should should include at least the following components:

- Proper signage in and around the sites (local language to be understood by all);
- Fire response and spill response measures;
- Proper storage and signage of materials including Material Safety Data Sheets;
- Safety measures according to type of equipment;
- Train workers on lifting and material handling techniques;
- Plan work site layout to reduce the need for manual transfer of heavy objects,
- Personal safety equipment;
- Medical services which includes first aid kits;
- Mobile sanitary facilities;
- Safe drinking water in accordance with regulations.

In addition, the plan should also incorporate all of the previously mentioned measures stated in section 6.1.8 which address in great detail OHS and PHS measures. All rehabilitation staff should be trained on the Health & Safety Plan and the specific safety measures related to their own activities.

8. Consultation, Disclosure and GRM

8.1 Public Consultation

Project-affected groups, mainly municipalities and local NGOs were consulted on the project's environmental and social aspects.

One public meeting was arranged for Zahle Caza and was held at the Union of Municipalities of Middle Bekaa on Wednesday February 26, 2020. The number of attendees was 19, five of which were women.

Invitations were sent by the consultant on behalf of CDR to concerned municipalities and NGOs through official letters, emails and direct phone calls. The invitation letter is attached in Annex 5. Invitations were sent to the concerned parties at least one week before the meeting date.

During the public participation, project details and design, impacts and mitigation measures were presented in a 35-minute presentation (see more details in Annex 5), which has followed by an open discussion with the attendees. In particular, the consultant informed the attendees about the project objectives, the identified natural, economic, and social resources of importance in the area, the project's possible environmental and social risks, the project GRM mechanism (potential complaints from work activities can be sent to CDR in the context of the project GRM mechanism) and the planned mitigation measures.

The main attendees of the meeting were namely the heads of concerned municipalities, women, citizens and relevant local and international NGOs including Himay and ANERA (refer to the lists of attendees in Annex 5). The number of attendees reaches 19, five of which were women.

Stakeholers concerns are attached in Annex 5. In summary, attendees were first worried about the monitoring process of rehabilitation works. In this context, the consultant and CDR representative explained the monitoring process for this project and highlighted the role of municipalities and local communities in monitoring the process of work during rehabilitation. Further, the CDR explained that this ESMP includes a GRM to ensure the management of any project-related complaints. This GRM was communicated to the attendees.

The second main concern was the coordination with relevant authorities, especially with respect to public works (i.e. wastewater and water infrastructure, etc.). The head of municipalities were worried whether there would be coordination among ministries and infrastructural institutions before the project implementation to avoid re-excavations of roads and further disturbances and pressures. In this context, the public was informed that CDR will ensure that a full coordination among municipalities and authorities prior to project execution.

A side meeting with the female attendees was held to further understand their concerns. Women were mainly worried about the employment issue. According to them, workers must be hired from the surrounding local communities with a preference for Lebanese workers. In this context, the consultant explained that the ESMP will recommend the contractor to conduct to hire local labors with a fair allocation between Lebanese and Syrians, during the rehabilitation

phase. Further, they were worried about the type of activities and obstruction of roads (namely when roads are close to schools). It was thus explained that the Contractor will communicate with the concerned municipalities and disseminate the project work schedule prior to the commencement of works. Further, the rehabilitation works should not be performed during peak traffic hours. It is also suggested to perform works at night when feasible to ensure that access to surrounding shops, residential entities and schools is not hindered. Finally, potential complaints from work activities can be sent to CDR in the context of the project GRM mechanism

Furthermore, the GRM was communicated to all attendees. Potential complaints from work activities can be sent to CDR in the context of the project GRM mechanism.

As for NGOs Consultation, this ESMP has targeted them according to their position in Lebanon. They consist of two levels as follows:

Local NGOs: they are specific to each Caza. Their mission is to address different concerns and issues among the local society including social, economic, gender equality, environment, poverty, women empowerment, etc.

Local NGOs were invited to the public hearings. Table 8 1 represents the names of the invited NGOs and their field of activity. Those local NGOs may play a role of advocates to reduce projects' social and environmental risks.

Table 8-1 List of Contacted Local NGOs

Organization	Contacts	Activities
Kafa	Maya Haddad	KAFA (enough) Violence & Exploitation is a feminist,
	maya.haddad@kafa.org.lb	secular, Lebanese, non-profit, non-governmental civil society
	kafa@kafa.org.lb	organization seeking to create a society that is free of social,
		economic and legal patriarchal structures that discriminate
		against women.
		KAFA has been aiming to eliminate all forms of gender-based
		violence and exploitation since its establishment in 2005.
Himaya	Lama Yazbek	Himaya was founded in 2008 with the notification number
	himaya@himaya.org	748/2009. The organization has continued to grow,
	01 395 315	responding to child protection needs on a national level. The
		dedicated & multidisciplinary team of professionals covers
		all Lebanese territory with offices in Mount Lebanon, South
		Lebanon, North Lebanon and the Bekaa; ensuring accessible
		services to children across Lebanon. In order to achieve its
		mission, himaya works with children as well as their families
		and environment as a whole. himaya strives for a radical
		change on a national level in order to improve the lives of
		children in Lebanon.
Lost	Rabih Allam	Lebanese NGO that works with people, particularly women
	rallam@lostlb.org	and youth to create a more developed and equitable society
		through reducing poverty, eliminating exclusion, and
		fostering a culture of peace.

a) International NGOs: they are covering the whole country and their consultation will be applied to all the ESMPs of the REP. They provide relief and developmental aid to many developing countries. They support the society in responding to crises and helps people whose lives and livelihoods are shattered by conflict and disaster to survive,

recover and gain control of their future. When the crisis in Syria erupted in early 2011, numerous International NGOs responded to the humanitarian crisis and worked directly with the Syrian in Lebanon by providing aid and responding to their critical situation.

This ESMP consulted International NGOs (see Table 8-2) to inform them about the Project, disseminate it, ask them to circulate its impacts and activities among Syrian and tell them that they can inquire about additional information and/or submit a complaint (if any) by contacting the Grievance Redress Mechanism (GRM) Unit on 01980096 ext:317 or send an Email to rstephan@cdr.gov.lb or register by hand an official letter at the CDR .

In Zahle Caza, the total number of registered Syrian is 155,260 individuals (UNHCR, 2019). They were contacted through the International NGOs to seek their feedback about the Project. Accordingly, this ESMP did not receive any concern about the Project. Himaya and ANERA NGOs suggested to offer guidelines and training for workers once the implementation of the project started.

Table 8-2: Consulted International NGOs and their Activities

NGO Name	Contacts	Intervention Sector(s)	Comments
ANERA Lebanon	Mrs. Dima Zayat Deputy Country Director T: 01382590 (ext: 105) M: 70051813 E: dzayat@aneralebanon.org	 Children & Youth Development Education Relief Services Water sanitation and hygiene 	Mrs. Zayat received the Project information sheet and explained that recently Anera operations in Lebanon have grown substantially to cope with the Syrian crisis. they have six offices throughout Lebanon. She welcomed the idea of the Project and will disseminate it across her organization.
ACTED	Mr. Jack French Deputy Country Director T: 01324331 M: 79160375 E: jack.french@acted.org	 Development Infrastructure & Services Rehabilitation Labor & Livelihoods Shelter Water sanitation and hygiene 	Mr. French received the Project information sheet and explained that ACTED is working with Syrian in Beirut and northern districts of Mount Lebanon (Baabda, Metn, Keserwane and Jbeil), as well as in Akkar District. He welcomed the idea of the Project and will disseminate it across his organization.
Danish Refugee Council (DRC)	Mr. Rickard Hartmann Country Director T: 01339052 (ext: 201) E: rickard.hartmann@drc.ngo	 Direct Assistance Protection Shelter Community Empowerment and Livelihoods 	Mr. Hartmann received the Project information sheet and explained that DRC is working with Syrian on many sectors in different locations across Lebanon including

Geoflint s.a.r.l, Lebanon - P-135 -

	Beirut, Tripoli, Kobayat
	and Zahle. He welcomed
	the idea of the Project
	and will disseminate it
	across his organization.

8.2. Grievance Redress Mechanism (GRM)

The project will include a project-wide GRM that will register and address grievances and complaints from individuals and households who are affected by the project. Anonymous grievances will be addressed in both GRMs for communities and workers. The maximum anticipated time needed to close a GRM case is 45 days.

8.2.1 GRM for Surrounding Communities

The primary purpose of the GRM will be to provide clear and accountable means for project beneficiaries and affected persons to raise concerns of possible tensions and feelings of exclusion and complaints and seek solutions when they believe they have been harmed by the project. As such, the GRM will allow citizens to directly voice concerns or grievances to the implementing agency and ensure that these concerns are responded to and addressed in a timely manner.

The key objectives of the GRM are:

- Record, categorize and prioritize the grievances;
- Resolve the grievances via consultation with all stakeholders (and notify those stakeholders of the resolutions)
- Relay any unresolved cases to the relevant authority.

The GRM will be accessible to all relevant stakeholders who can use this mechanism to send their suggestions, concerns and complaints related to the project. The complaints, suggestions and concerns can be sent by email, mail, phone (through a hotline), in person and other means such as a grievance compliant logging sheet where grievances are registered in writing and maintained as a database. The phone number, e-mail address, and address for receiving complaints will be disclosed among the population and will be posted at the rehabilitation sites in Zahle Caza, before commencement of project implementation. Moreover, the information on how to access the GRM should be available through billboards, CDR website, etc.

The GRM levels of the project are the following (see Figure 8-1):

• Level 1: If any person has any complaint, concern or suggestion regarding the project implementation, he or she can lodge an oral or written grievance through e-mail (GRM.REP@cdr.gov.lb), phone call or text message (01980096 ext:317), or website link (http://www.cdr.gov.lb/study/RoadsEmp/RoadsEmp.htm) to the site engineer or manager of the roads to be rehabilitated in Zahle Caza. In case an oral complaint is made, it should be written on paper by the receiving unit. The above issue will be resolved within a maximum duration of one week.

- Level 2: If the person is not satisfied with the action of the site manager's Office, he or she can bring the complaint to the attention of the Environmental and Social Specialist of the PIU for the project through e-mail (rstephan@cdr.gov.lb), phone call or text message (01980096 ext:317), or website link (http://www.cdr.gov.lb/study/RoadsEmp/RoadsEmp.htm). The issue shall be resolved within a maximum of two weeks.
- Level 3: If the person is not satisfied with the decision of the Environmental and Social Specialist of PMU, he or she can bring the complaint to the attention of the PMU Director's Office through e-mail (elieh@cdr.gov.lb), phone call or text message (01980096 ext:159), or website link (http://www.cdr.gov.lb/study/RoadsEmp/RoadsEmp.htm). Once the PIU Director receives the complaint, it needs to be resolved within a maximum of two weeks.

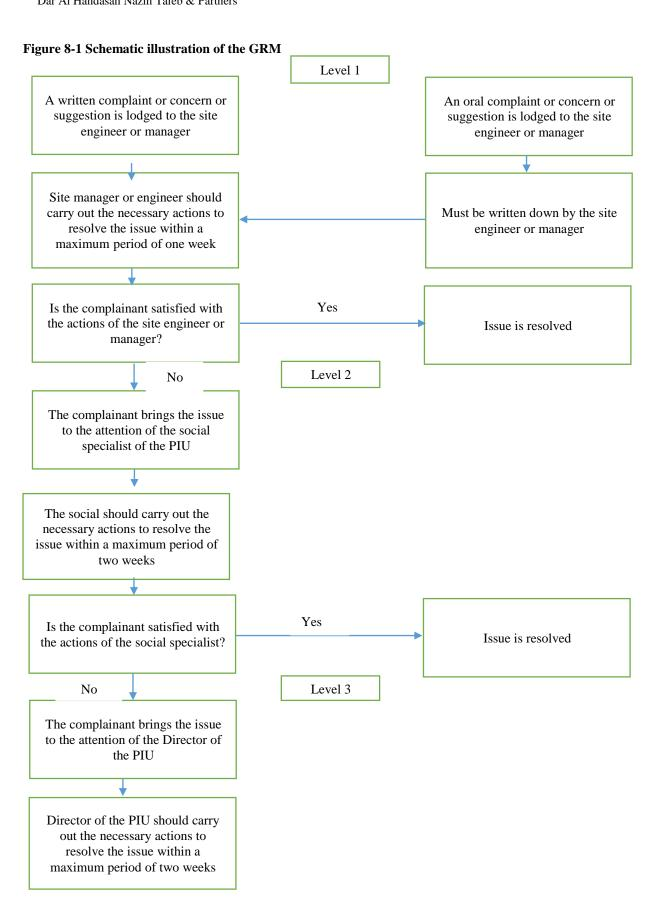
Meanwhile, it is recommended that the aggrieved party is consulted and be informed of the course of act ion being taken, and when a result may be expected.

Moreover, reporting of the complaints to the PIU should be done regularly. The designated person at each level should report to the PIU on the number and subject of new complaints received, and the status of the already existing complaints, if any. The report should also inform the PIU of complaints that could not be resolved at the lower levels and are being elevated to the PIU Director's attention. The PIU aggregates information received into a status report each quarter, indicating the number and subject of complaints. The quarterly status report also provides up-to-date information on the number and subject of complaints that have been resolved, and the manner in which they have been resolved. This information will be shared with the Bank.

The Complaints Register form (refer to Annex 6) includes the following:

- i. details and nature of the complaint
- ii. the complainant name and their contact details
- iii. date
- iv. Corrective actions taken in response to the complaint.

The GRM does not exclude the formal legal process of the national law. If a grievance remains unresolved following application of the project GRM process, the affected person can initiate legal proceedings in accordance with national law and may have recourse to the Appeals Court as warranted.



8.2.2 **GRM for Workers**

Similar to the GRM for surrounding communities, a GRM for internal employees is necessary, namely the labors onsite. It aims to allow labors to report any wrongdoings in their favor or important concerns they might have. This internal GRM is similar in nature to the one previously discussed (in terms of accessibility, reporting means, etc...). The only main difference is the contact people for each level. In this context, the first level involves reporting to the health and safety officer and has a duration of one week. The second level involves reporting to the PIU Director and should be resolved within one week. It also follows the Complaints Register form (refer to Annex 6).

9. Conclusion

The ESMP identified and assessed the potential environmental and social impacts of REP and consulted relevant stakeholders when preparing the management plan.

In specific, this ESMP report addresses three selected roads for rehabilitation in Zahle caza (R3a, R3b, and R3c) with a total length of 26.05 km. The rehabilitation activities include: pavement works, improvement and installation of road surface drainage, construction of retaining walls and installation of safety barriers, marking and signing, and installation and maintenance of lighting poles. Works will involve around 159 workers and extend for a total of 18 months.

Road rehabilitation activities are expected to incur environmental impacts that are similar among all Zahle Caza roads. Common environmental impacts inleude fugitive dust emissions, increase in noise, contaminaton of water quality, disruption to traffic movement, potential damages to existing utilities, and disturbance of local biodiversity. Once roads are rehabilitated, the project is expected to improve drainage systems (less runoff water), road safety conditions, reduce traffic accidents and traffic congestion, and ultimately enhance livelihood opportunities. On the other hand, the main expected environmental impacts on water and soil could result from maintenance activities if not managed properly during the "Defects Liability Period' during which the Contractor is responsible for maintenance activities.

In this context the contractor must implement proper waste and safety plans and all the environmental mitigation measures provided in this ESMP.

A proper management plan was provided for specific concerns regarding the roads in Zahle. The plan includes measures to control exhaust emissions, dust and odor emissions, and soil manipulation activities during the rehabilitation phase. Moreover, proper measures and guidelines on the control of accidental spills of construction materials were provided to prevent soil contamination were provided. Regarding biodiversity, although the concerned roads are mainly under anthropogenic influences, contractors must be careful during the rehabilitation work so that the direct impacts (direct destruction) on ecosystems and associated fauna would be minimal. Waste management plan must be adopted to avoid soil and water contamination that could have irreversible impacts on biodiversity. In other words, rehabilitation debris should not be dumped into the natural habitat (e.g. streams and water channels encountered in Zahle Caza along the studied roads).

The potential social risks of the project include labor influx, potential risk of labor induced SH towards female workers and SEA towards women in the surrounding community, potential risk of child labor and poor labor conditions; unfair job allocation; underemployment of women; traffic disturbance; and provisional obstruction of access routes to sensitive receptors which is expected to be high specifically for specifically for Zahle R3a, Zahle 3b section 2 Zahle R3c section 1, R3c section 2 and R3c section 4 that are mostly populated and surrounded by sensitive receptors such as schools and places of worship. In this context, the ESMP provided measures to mitigate these risks through periodic monitoring of labor conditions, specific required clauses within contracts that aim to protect workers, and the CoC for GBV issues. In

Road and Employment Project (REP)
Republic of Lebanon - Council for Development and
Reconstruction
Dar Al Handasah Nazih Taleb & Partners

addition, a robust GRM must be clearly communicated to all project-affected persons before and during project implementation.

Moreover, a monitoring plan was set along with defined responsibilities for the operationalization of the ESMP. In other words, the ESMP generated key project environmental and social indicators to monitor project implementation success. It is designed to guarantee effectiveness in the measurement of major project outcomes and outputs based on measurable indicators.

Lastly, a Construction Environmental and Social Management Plan must be prepared once the contractors are appointed. This CESMP must account as well for the recommendations and guidelines provided within this ESMP to ensure protection of the surrounding environment and the society.

References

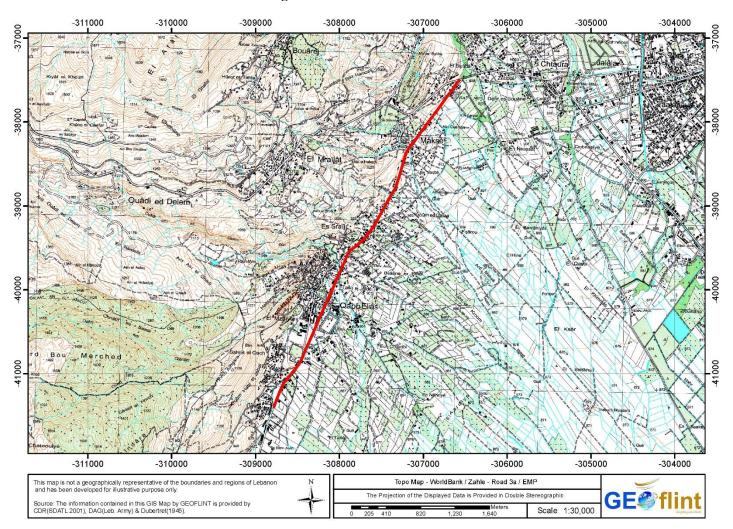
- Abdallah, S. M., Habib, R. R., Nuwayhid, R. Y., Chatila, M., & Katul, G. (2007).
- Abi-Saleh, B., Safi, S. et al. 1996. La Flore Terrestre: Habitats Forestiers et Ecosystèmes Naturels. In: UNDP Ministère de l'Agriculture (Liban), Étude de la Diversité Biologique du Liban, T. III, Projet PNUE / GF / 6105-92-72.
- Ahn, C., Pan, W., Lee, S., & Peña-Mora, F. (2010). Enhanced estimation of air emissions from construction operations based on discrete-event simulation. In *Proceedings of the International Conference on Computing in Civil and Building Engineering, Nottingham, UK* (Vol. 30).
- Bourne, L. (2016). Targeted communication: The key to effective stakeholder engagement. Procedia-Social and Behavioral Sciences, 226, 431-438.
- Council for Development and Reconstruction (CDR). (2007). Safety, Health and Environmental Regulations. Beirut, Lebanon.
- DOLIDAR (2017). Occupational Safety and Health Guidelines. Government of Nepal
- Gerilla, G. P., Takeyama, Y., & Inamura, H. (2000). Environmental impacts of the road and building construction industry in Japan. In Proceedings of the International Symposium on Lowland Technology (pp. 4-6).
- World Bank Group (WBG). (2007). Environmental, Health, and Safety (EHS) Guidelines GENERAL EHS GUIDELINES: OCCUPATIONAL HEALTH AND SAFETY.
- International Labour Office (ILO). (1999). Safety, health and welfare on construction sites: A training manual. Geneva: ILO.
- Ledec, G., and Posas, P. 2003. Biodiversity conservation in road projects: lessons from World Bank experience in Latin
- Mao, P., Li, J., Jin, L., & Qi, J. Evaluation on Effects of Construction Dust Pollution on Economic Loss. In ICCREM 2017 (pp. 346-353).
- MOEW, UNDP, (2014). "Assessment of Groundwater Resources of Lebanon"
- Morris, S. (2007), Towards reform of the land acquisition framework in India. Indian Institute of Management: Working Paper no. 2007–05–04
- Muiruri, G., & Mulinge, C. (2014). Health and safety management on construction project sites in Kenya. A Case Study of Construction Projects in Nairobi County, Engaging the Challenges–Enhancing the Relevance, 16-21.

- National Institute for Occupational Safety and Health (NIOSH). (2003). Asphalt Fume Exposures During the Application of Hot Asphalt to Roofs: Current Practices for Reducing Exposures.
- Norseth T, Waage J, and Dale I. (1991). Acute Effects and Exposure to Organic Compounds in Road Maintenance Workers Exposed to Asphalt. Am J Ind Med.
- Poot H, Ens BJ, Vries HDe, Donners MAH, Wernand MR, Marquenie JM. 2008. Green light for nocturnally migrating birds. Ecol. Soc. 13, 47
- Rich, C., and Longcore T. (2006). Ecological consequences of artificial night lighting. Island Press, Washington, D.C.
- Sang D. CHOI, Lisa HUDSON, Peter KANGAS, Brett JUNGEN, Jennifer MAPLE and Chevon BOWEN. (2007). Occupational Ergonomic Issues in Highway Construction Surveyed in Wisconsin, United States. Industrial Health 2007, 45, 487–493
- Schwab, K. (2017). The Global Competitiveness Report 2017***** 2018. World Economic Forum.
- Supe, S.M. Gawande (2013). Effect of dust fall on vegetation. International Journal of Science and Research (IJSR) 4: 2319 7064.
- Tohmé G, Tohmé H. (1985). Les Mammifères Sauvages du Liban. Publications de l'Université Libanaise, Beirut, 189 pp.
- Tohmé G, Tohmé H. (2014). Illustrated Flora of Lebanon, CNRS publications
- UNDP. (2008). "Poverty, Growth & Income Distribution in Lebanon"
- UNHCR. (2017). "Vulnerability Assessment of Syrian Refugees in Lebanon 2017"
- World Bank (2018). Good Practice Note Addressing Gender Based Violence in Investment Project Financing involving Major Civil Works.

Annexes

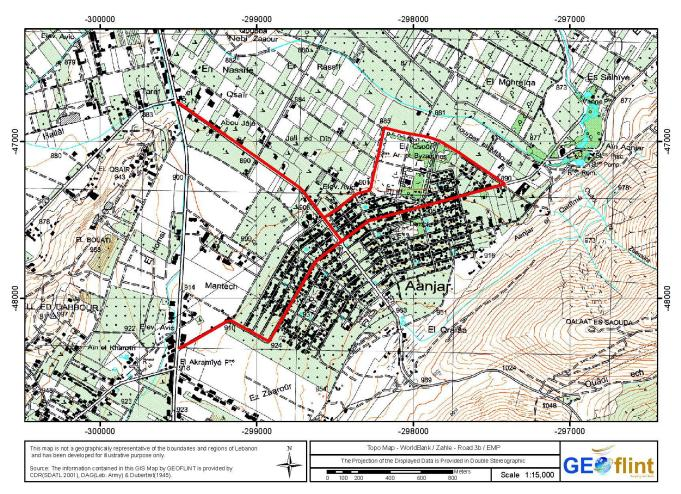
Annex 1: Figures and Tables Related to Chapter 4

Figure A Elevation contour lines for Zahle R3a and its surrounding



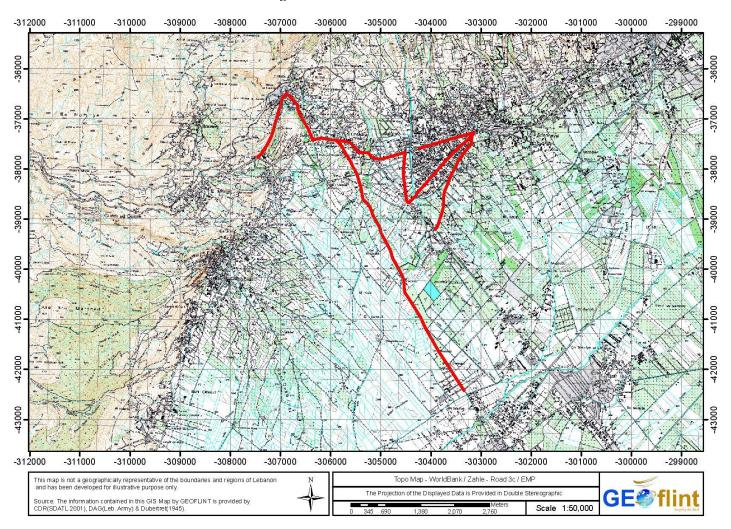
Geoflint s.a.r.l, Lebanon - P-145 -

Figure B Elevation contour lines for Zahle R3b and its surrounding



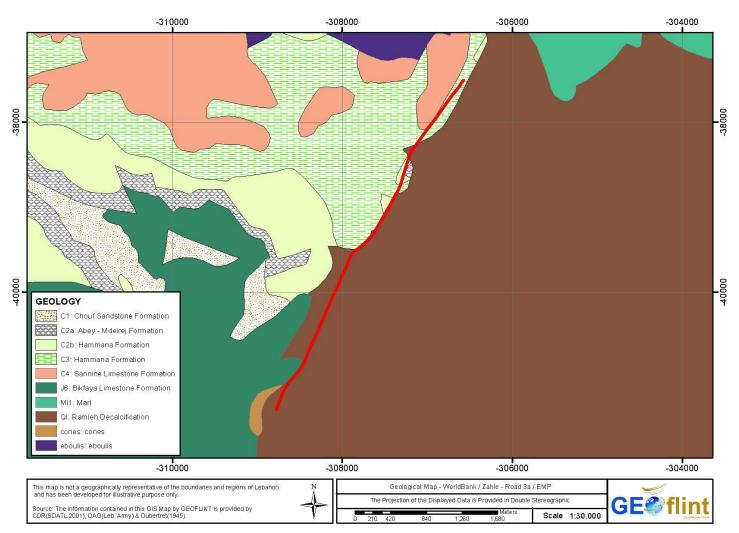
Geoflint s.a.r.l, Lebanon - P-146 -

Figure C Elevation contour lines for Zahle R3c and its surrounding



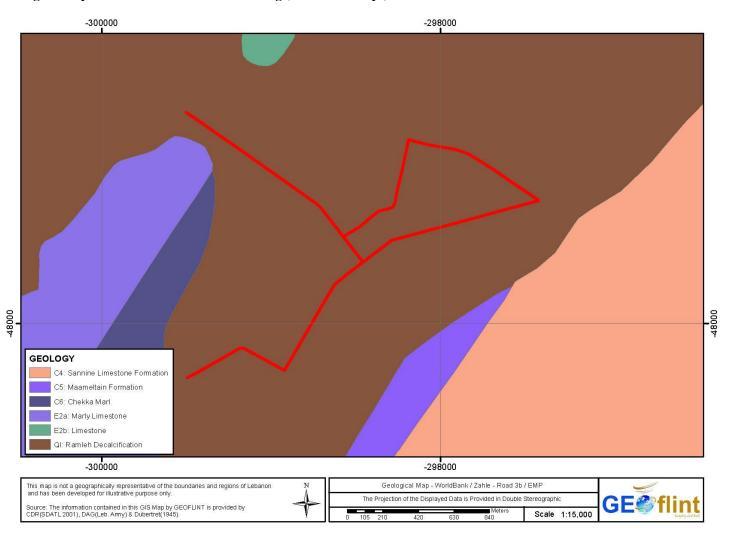
Geoflint s.a.r.l, Lebanon - P-147 -

Figure D General Geological map of Zahle R3a and its surrounding (surface outcrops)



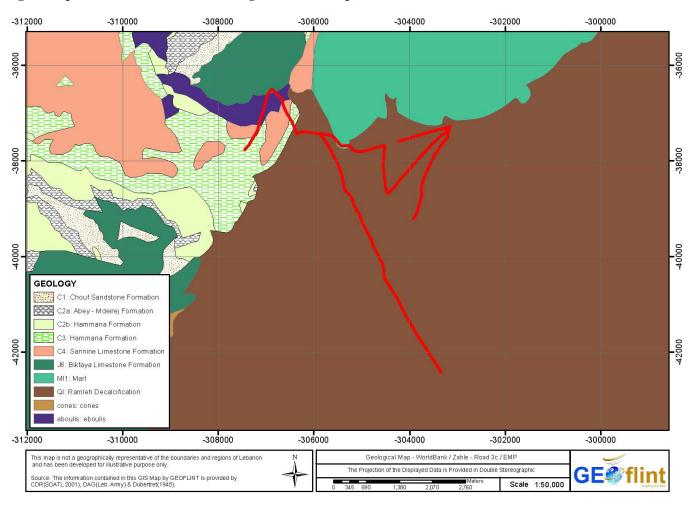
Geoflint s.a.r.l, Lebanon - P-148 -

Figure E General Geological map of Zahle R3b and its surrounding (surface outcrops)



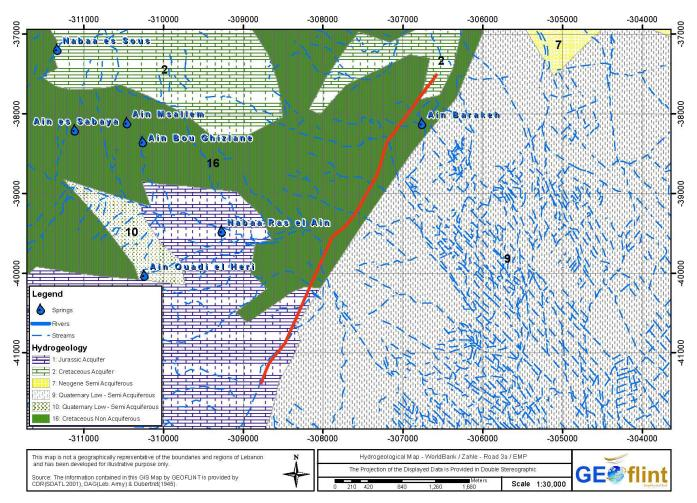
Geoflint s.a.r.l, Lebanon - P-149 -

Figure F General Geological map of Zahle 3c and its surrounding (surface outcrops)



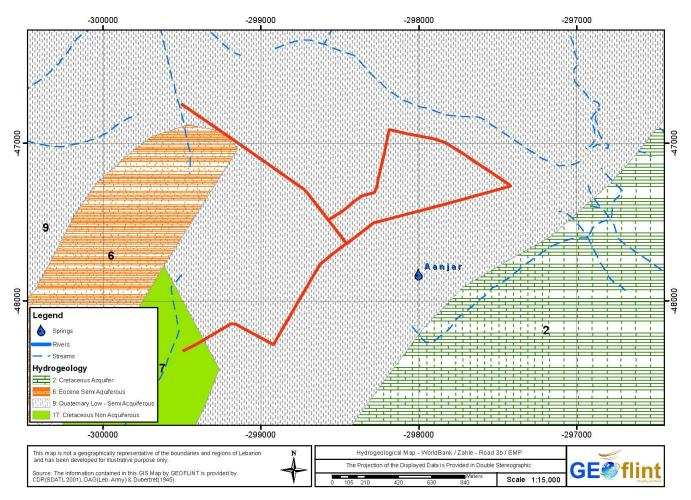
Geoflint s.a.r.l, Lebanon - P-150 -

Figure G Hydrogeological map of Zahle R3a and its surrounding (map showing water potential of the subsurface). Refer to Table 4-3 for description of hydrogeology classes.



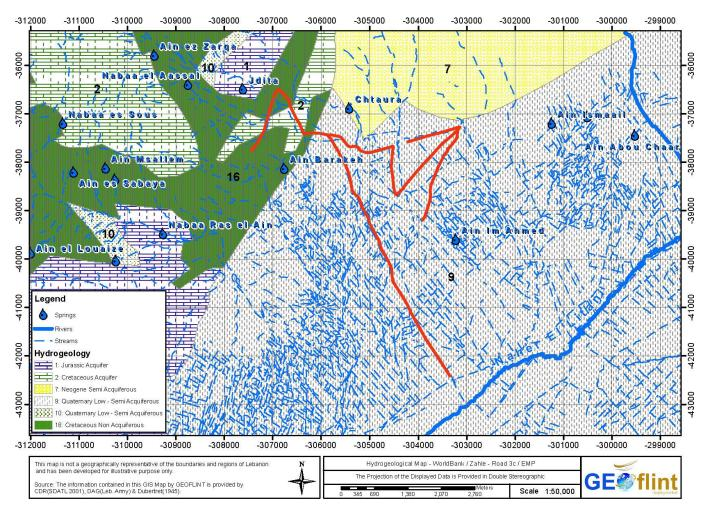
Geoflint s.a.r.l, Lebanon - P-151 -

Figure H Hydrogeological map of Zahle 3b and its surrounding (map showing water potential of the subsurface). Refer to Table 4-3 for description of hydrogeology classes.



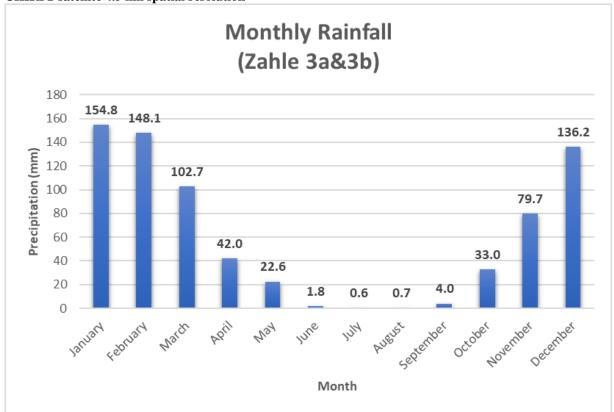
Geoflint s.a.r.l, Lebanon - P-152 -

Figure I Hydrogeological map of Zahle 3c and its surrounding (map showing water potential of the subsurface). Refer to Table 4-3 for description of hydrogeology classes.



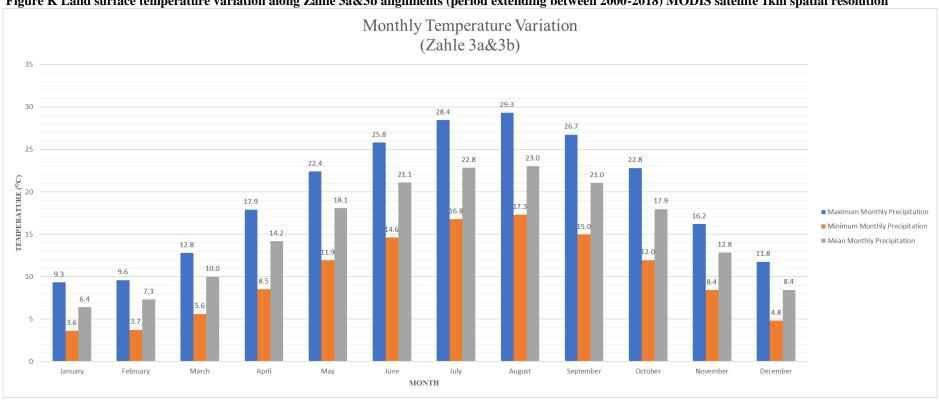
Geoflint s.a.r.l, Lebanon - P-153 -

Figure J Precipitations values along Zahle 3a&3b alignments (period extending between 1996-2018) CHIRPS satellite 4.5 km spatial resolution



Source: CHIRPS satellite

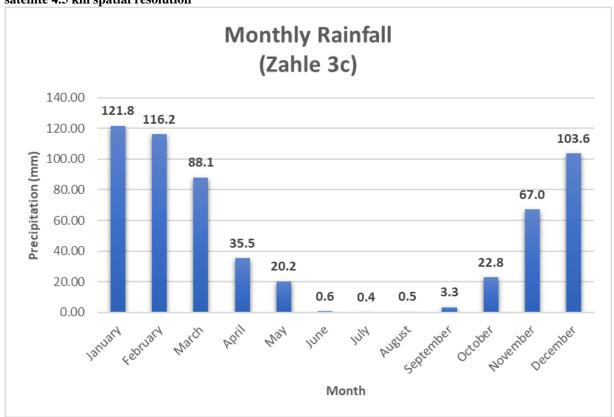
Figure K Land surface temperature variation along Zahle 3a&3b alignments (period extending between 2000-2018) MODIS satellite 1km spatial resolution



Source: MODIS satellite

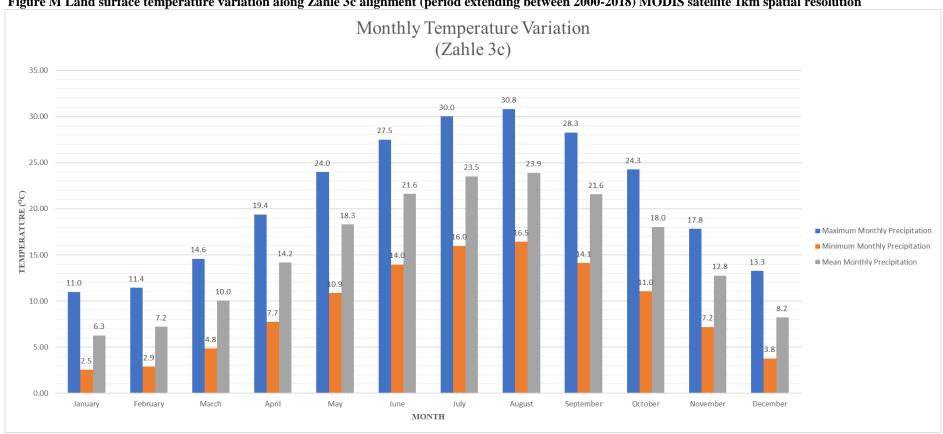
Geoflint s.a.r.l, Lebanon - P-155 -

 $Figure\ L\ Precipitations\ values\ along\ Zahle\ 3c\ alignment\ (period\ extending\ between\ 1996-2018)\ CHIRPS\ satellite\ 4.5\ km\ spatial\ resolution$



Source: CHIRPS satellite

Figure M Land surface temperature variation along Zahle 3c alignment (period extending between 2000-2018) MODIS satellite 1km spatial resolution



Source: MODIS satellite

- P-157 -Geoflint s.a.r.l, Lebanon

Figure N Average monthly wind speed and maximum monthly wind speed at Zahle Station from 1971 until 2000.

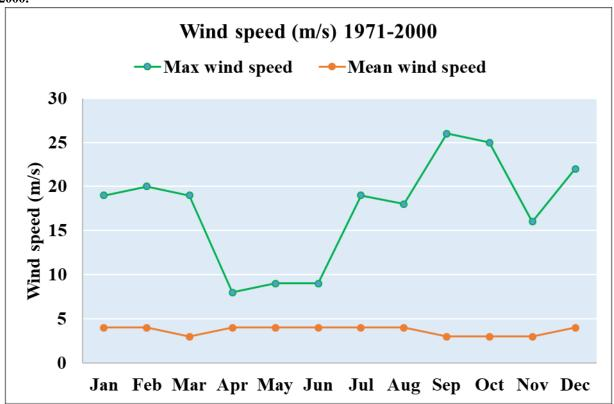
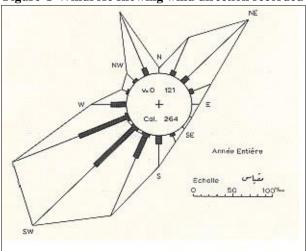


Figure O Windrose showing wind direction recorded in Riyak station



Road and Employment Project (REP)
Republic of Lebanon - Council for Development and
Reconstruction
Dar Al Handasah Nazih Taleb & Partners

Table A Zahle R3a existing acoustic conditions (location of stations shown in Figure 3-2)

Time	Road Section	Station	Min	Leq (avg)	Max	Allowable
Time		Station	(dB)	(dB)	(dB)	Noise Level
14:10	Zahle R3a	0+000	48.5	60.8	73.1	
14:18		0+900	55.3	64.9	74.4	
14:26		1+600	53.7	62.6	71.4	Refer to Table
14:32		3+400	49.9	63.6	77.2	2-6
14:40		4+100	56.4	69.9	83.4	
14:52		4+600	45.7	65.3	84.9	

Source: Geoflint acoustic survey, 2020

Table B Zahle R3b existing acoustic conditions (location of stations shown in Figure 3-3)

/D*	Road	64-4	Min	Leq (avg)	Max	Allowable	
Time	Section	Station	(dB)	(dB)	(dB)	Noise Level	
12:02	S1	0+000	42.8	57.3	71.7		
12:10		1+350	46.1	59.9	73.7		
12:18		0+000	43.4	56.2	68.9		
12:26		0+700	53.8	61.8	69.7		
12:32		1+100	53.6	61.2	68.7	Refer to Table	
12:40		1+600	56.5	70.6	84.6	2-6	
12:52	S2	2+700	43.8	58.4	72.9		
13:05		3+200	56.7	68.7	80.6		
13:14		3+500	41.4	61.1	80.8		
13:21		4+150	50.8	62.2	73.5		

Source: Geoflint acoustic survey, 2019

Table C Zahle R3c existing acoustic conditions (location of stations shown in Figure 3-2)

Table C Zahle R3c existing acoustic conditions (location of stations shown in Figure 3-2)								
Time	Road	Station	Min	Leq (avg)	Max	Allowable		
1 mie	Section	Station	(dB)	(dB)	(dB)	Noise Level		
16:15	S1	0+000	44.9	63.4	81.8			
16:25		4+250	59.2	65.5	71.7			
16:30	S2	0+000	50.6	68.9	87.2			
16:46		5+050	50.8	64.0	77.2			
16:55	92	0+000	44.2	60.5	76.8	Refer to Table		
16:59		0+600	59.3	69.9	80.5	2-6		
17:05	S3	4+800	55.2	72.4	89.5			
17:12		5+800	49.9	61.2	72.5			
17:21		0+000	49.6	64.1	78.6			
17:30	S4	1+200	45.6	65.0	84.3			

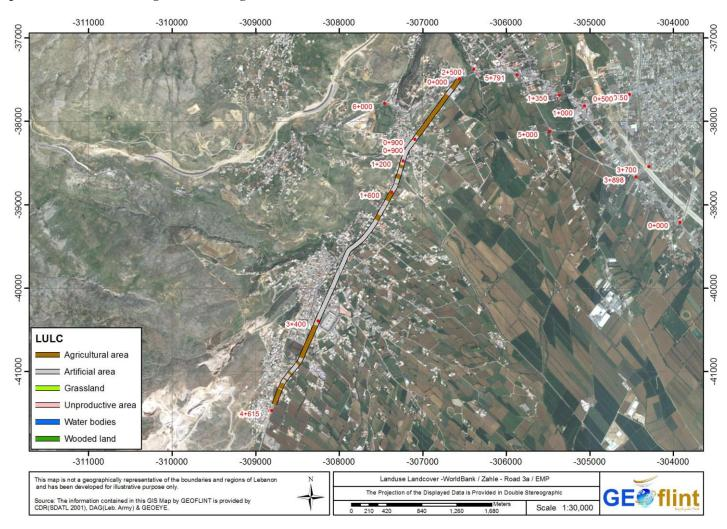
Source: Geoflint acoustic survey, 2019

Table D Comparing decibel measurements to an ordinary conversation (Trace R&D Center University of Wisconsin-Madison, 2004)

Wisconsin-Madison, 2004)				
Sound Environment	Sound Pressure Level (dB)	Approximate loudness with regard to ordinary conversation		
Threshold of hearing	0	Don't hear anything		
Broadcast studio interior or resulting leaves	10	1/32 nd as loud as conversation		
Quiet house interior or rural night-time	20	1/16th as loud		
Quiet office interior or watch ticking	30	1/8th as loud		
Quiet rural area and small theatre	40	1/4th as loud		
Quiet suburban area of dishwasher in next room	50	½ as loud		
Office interior or ordinary conversation	60	Ordinary conversation		
Vacuum cleaner at 10 ft	70	Twice as loud		
Passing car at 10ft or garbage disposal at 3ft	80	4 times as loud		
Passing bus or truck at 10ft or food blender at 3ft	90	8 times as loud		
Passing subway train at 10ft	100	16 times as loud		
Nigh club with band playing	110	32 times as loud		
Threshold of pain	120	64 times as loud as conversatio		

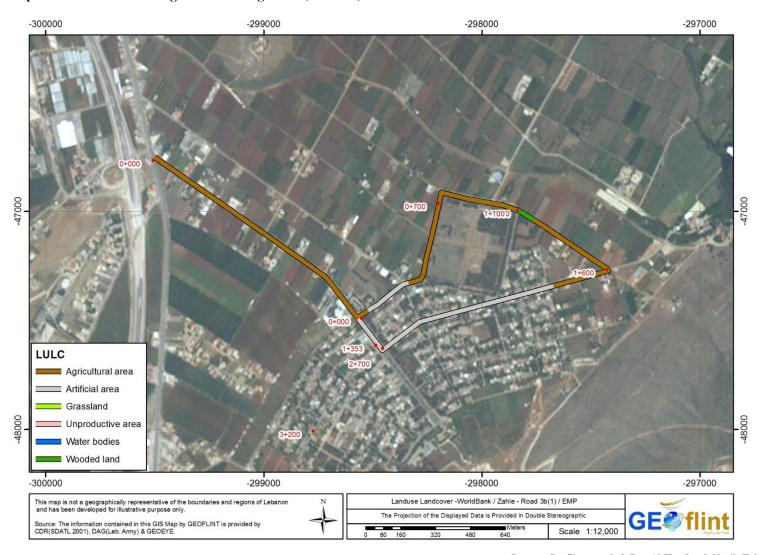
Source: Trace R&D Center University of Wisconsin-Madison, 2004

Figure P LULC map with work stations along Zahle R3a alignment



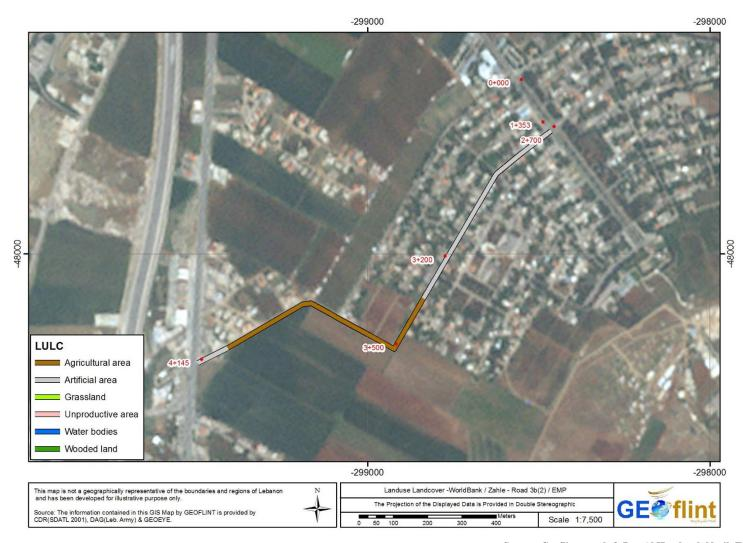
Geoflint s.a.r.l, Lebanon - P-161 -

Figure Q LULC map with work stations along Zahle R3b alignment (section 1)



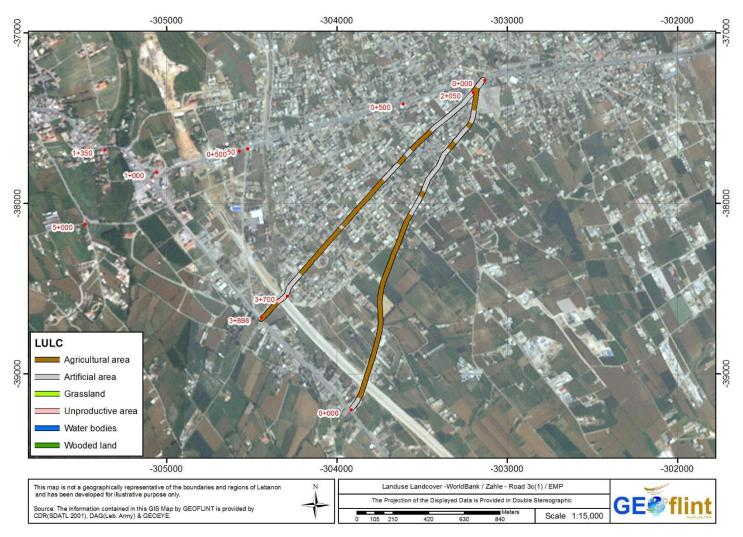
Geoflint s.a.r.l, Lebanon - P-162 -

Figure R LULC map with work stations along Zahle R3b alignment (section 2)



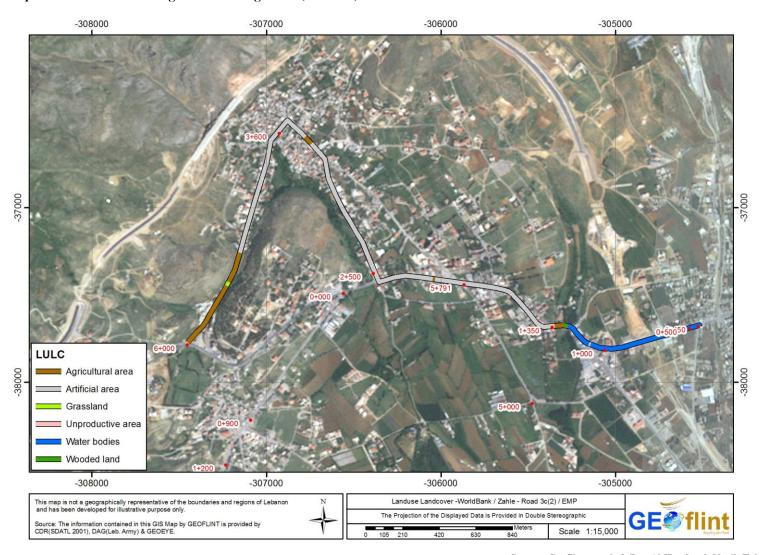
Geoflint s.a.r.l, Lebanon - P-163 -

Figure S LULC map with work stations along Zahle R3c alignment (section 1)



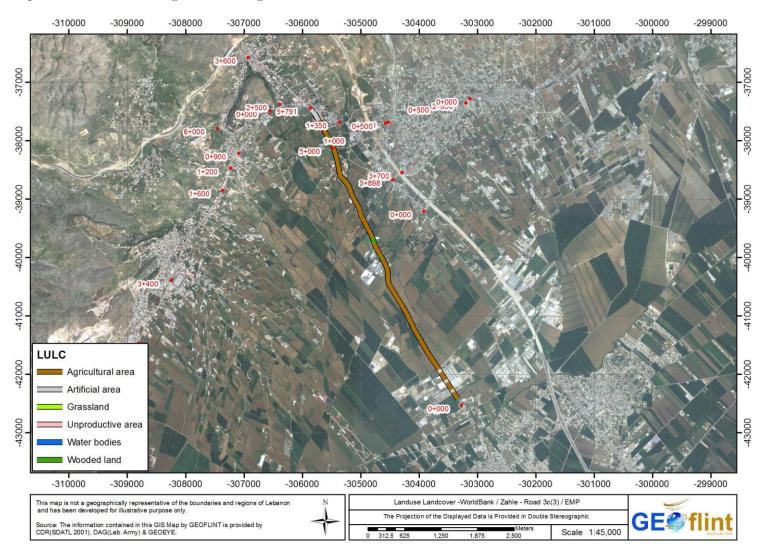
Geoflint s.a.r.l, Lebanon - P-164 -

Figure T LULC map with work stations along Zahle R3c alignment (section 2)



Geoflint s.a.r.l, Lebanon - P-165 -

Figure U LULC map with work stations along Zahle R3c alignment (section 3)



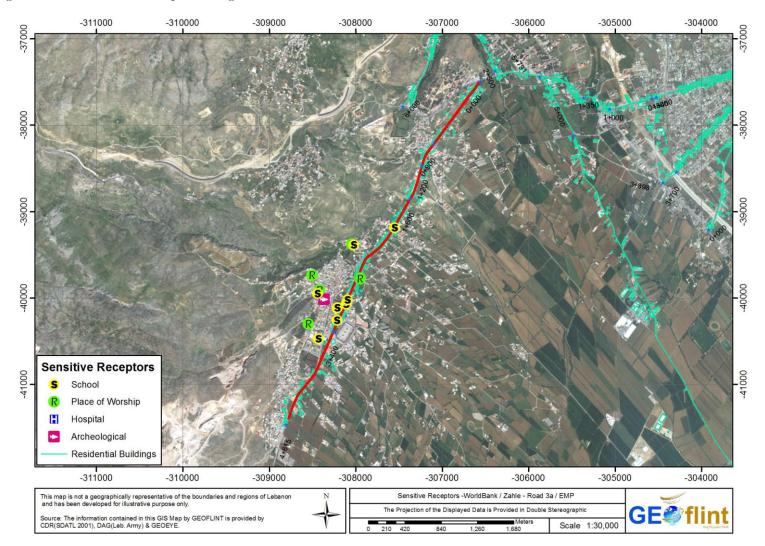
Geoflint s.a.r.l, Lebanon - P-166 -

Figure V LULC map with work stations along Zahle R3c alignment (section 4)



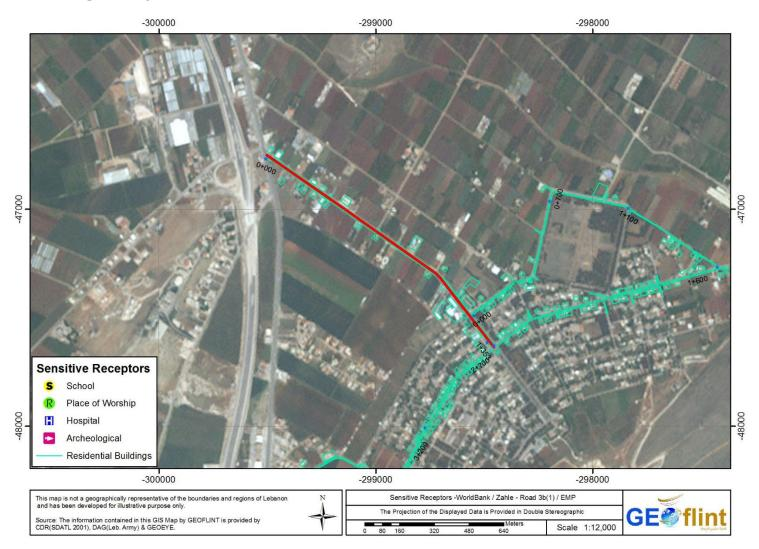
Geoflint s.a.r.l, Lebanon - P-167 -

Figure W Closest sensitive receptors along Zahle R3a



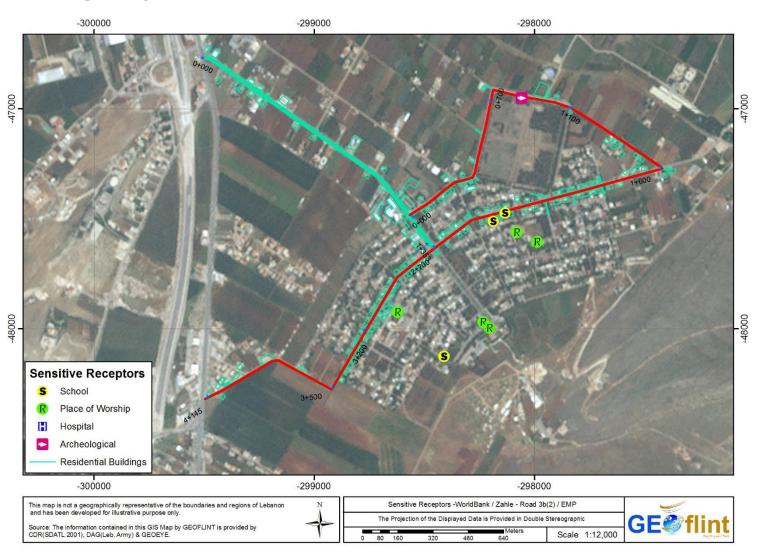
- P-168 -Geoflint s.a.r.l, Lebanon

Figure X Closest sensitive receptors along Zahle 3b (section 1)



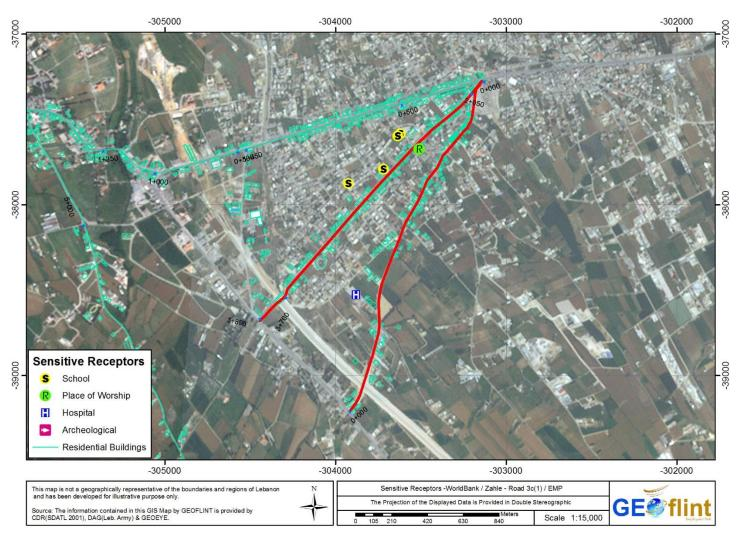
Geoflint s.a.r.l, Lebanon - P-169 -

Figure Y Closest sensitive receptors along Zahle 3b (section 2)



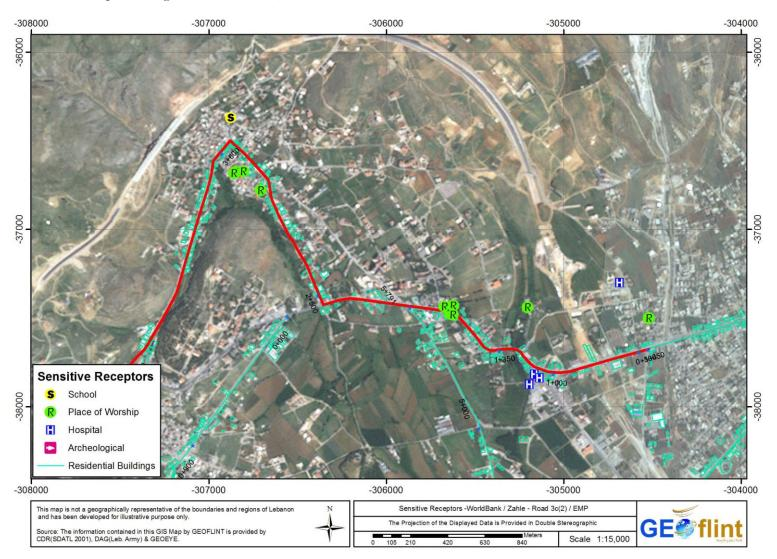
Geoflint s.a.r.l, Lebanon - P-170 -

Figure Z Closest sensitive receptors along Zahle 3c (section 1)



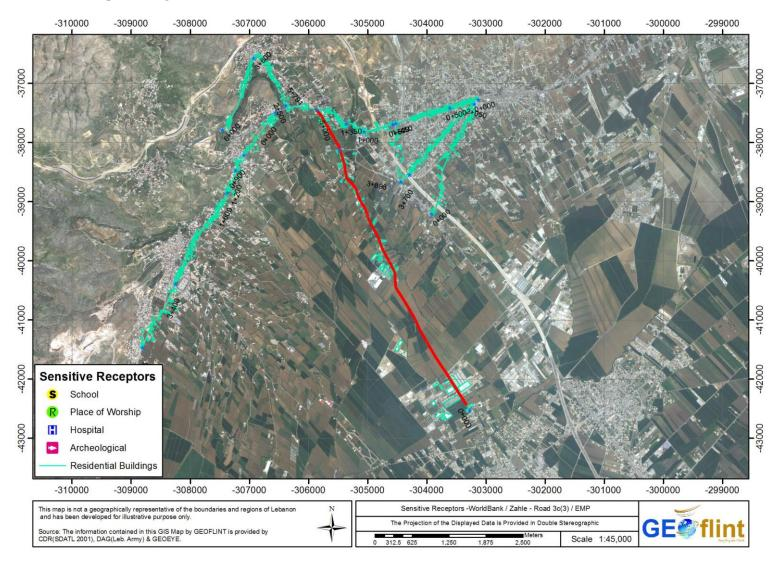
Geoflint s.a.r.l, Lebanon - P-171 -

Figure AA Closest sensitive receptors along Zahle 3c (section 2)



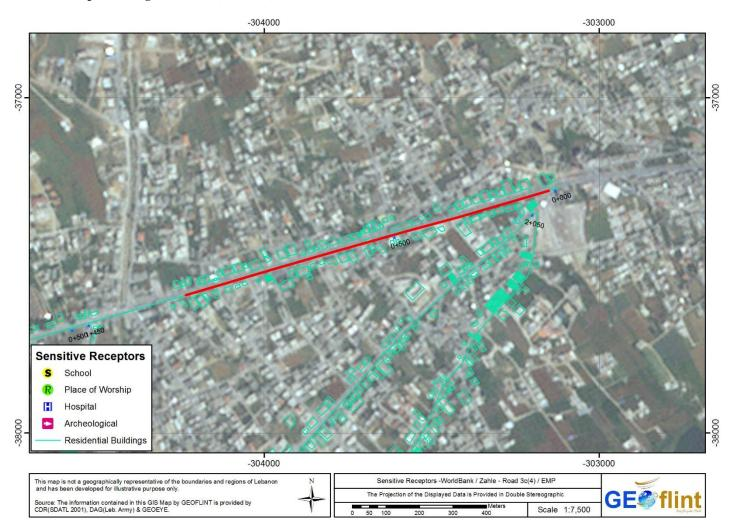
Geoflint s.a.r.l, Lebanon - P-172 -

Figure BB Closest sensitive receptors along Zahle R3c (section 3)



Geoflint s.a.r.l, Lebanon - P-173 -

Figure CC Closest sensitive receptors along Zahle R3c (section 4)

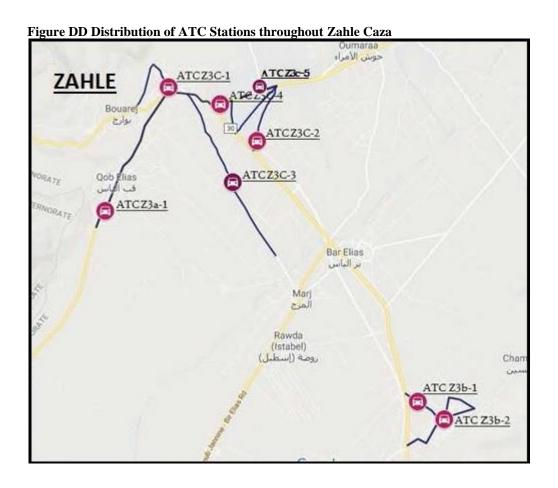


Geoflint s.a.r.l, Lebanon - P-174 -

Road and Employment Project (REP)

Republic of Lebanon - Council for Development and Reconstruction

Dar Al Handasah Nazih Taleb & Partners



Source: Dar Al Handasah Nazih Taleb & Partners, 2020

Geoflint s.a.r.l, Lebanon - P-175 -

Table E ADT values for Zahle R3a, R3b, and R3c

			zanie Ksa, Ksi	ADT
Caza	Road	Station	Direction	(veh/day)
	D2-	72. 1	Northbound	7,473
	R3a	Z3a-1	Southbound	7,733
		721- 1	Eastbound	3,792
	D2h	Z3b-1	Westbound	3,905
	R3b	V25.2	Eastbound	2,287
		K3b-2	Westbound	1,551
	R3c	Z3c-1	Northbound	1,542
Zahle		Z3C-1	Southbound	1,417
Zame		Z3c-2	Northbound	5,342
			Southbound	4,578
		Z3c-3	Northbound	1,155
			Southbound	1,148
		72 - 4	Northbound	19,010
		Z3c-4	Southbound	20,502
		720.5	Eastbound	19,173
		Z3c-5	Westbound	19,954

Source: Dar Al Handasah Nazih Taleb & Partners, 2020

Table F Type of vehicles passing through Zahle R3a, R3b, and R3c

Vehicle	or venices pussing an ough zume	Percentage (%)		
Class	Туре	Zahle R3a	Zahle R3b	Zahle R3c
Class 1	Motorcycles	5.1	2.3	7.1
Class 2	Passenger Cars	82.1	88.1	86.8
Class 3	4-tire trucks	6	5.6	2
Class 4	Buses	0.1	0	0
Class 5	2-axle (6 tire trucks)	2.4	2.1	0.8
Class 6	3-axle trucks	1.8	0.9	2.5
Class 7	4+ axle trucks	1.5	0.5	0.6
Class 8	3-4 axle single-trailer combinations	0.3	0.2	0.1
Class 9	5-axle single-trailer combinations	0.4	0.2	0.1
Class 10	6+ axle single-trailer combinations	0	0	0
Class 11	5- axle multi-trailer combinations	0	0	0
Class 12	6- axle multi-trailer combinations	0.2	0.1	0
Class 13	7+ axle multi-trailer combinations	0.1	0	0

Source: Dar Al Handasah Nazih Taleb & Partners, 2020

Annex 2: Assessment Methodology

The assessment followed the Lebanese MoE grading methodology stated in Decree 260/1, dated 2015. The impact grading methodology is explained in this section.

This approach was adopted in order to address the several sources of impacts from the project's rehabilitation and operational phases. The stages of the evaluation process are the following:

- 1. Identification of project-related activities (sources) and environmental aspects.
- 2. Identification of potential impacts to the environment (physical, biological, human, cultural).
- 3. Evaluation and assessment of the related unmitigated impact significance.

Impacts are first classified as shown the table below:

Table G Classification of impacts

Matrix	Classification	Criteria
	P (Positive)	The proposed activity offers benefits for the overall project
N	N (Negative)	Impacts having minimal to major negative influence
(Nature)	D (Direct)	Impact arising directly from the project activities
	I (Indirect)	Impacts arising from activities not directly related to the project development
	L (Low)	 High potential to mitigate negative impacts on the physical, biological or human environment to the level of insignificant effects. Disturbance of degraded areas with little conservation value. Minor changes in species occurrence or variety. Simple mitigation measures may be needed to minimize impacts
M (Magnitude)	M (Moderate)	 Medium range (beyond site boundary but restricted to local area). Medium-term (reversible over time, duration of operational phase). Potential to mitigate negative impacts on physical, biological or human environment. However, the implementation of mitigation measures may still not prevent some negative effects. Destruction/Disturbance of areas with potential conservation value. Complete changes in species occurrence or variety. Mitigation measures will help minimize impacts
	H (High)	 Disturbance to areas of high conservation value. Destruction of rare or endangered species. Mitigation is required. Largely irreversible impacts on the physical, biological or human environment. Has a massive impact on the surrounding livelihood. Potentially irreparable damage to a site of social and/or cultural importance

Geoflint s.a.r.l, Lebanon - P-177 -

Matrix	Classification	Criteria
E (Extent)	L (Local)	 Limited to the project area Locally occurring impact within the locality of the proposed project
,	G (Global)	 Extend beyond the local area National impact affecting resources on a national scale
	S (Short-term)	 Activities and their related impacts are characterized by a short duration of effect
T (Timing)	M (Medium-term)	 Activities and their related impacts are characterized by a medium duration of effect
	L (Long-term)	Activities and their related impacts are characterized by a long duration of effect
D	C (Construction)	Impacts arise during the construction phase of the proposed project
(Duration)	O (Operation)	Impacts arise during the operational phase of the project
R	R (Reversible)	Impacts may be reversible, or able to be rehabilitated upon the decommissioning of the proposed project
(Reversibility)	I (Irreversible)	Impacts may not be reversible, or able to be rehabilitated upon the decommissioning of the proposed project
L	L (Low)	The classified impact is unlikely to occur under normal operating conditions
(Likelihood of occurrence)	M (Medium)	The classified impact may possibly occur
occurrence)	H (High)	The classified impact is unlikely to occur under normal operating conditions
	L (Low)	Results in no substantial adverse change to existing environmental conditions
S (Significance)	M (Medium)	 Substantial adverse change to existing environmental conditions Can be mitigated to less-than-significant levels by implementation of proposed potentially feasible mitigation measures or by the selection of an environmentally superior project alternative
	H (High)	 Substantial adverse change to existing environmental conditions Cannot be fully mitigated by implementation of all feasible mitigation measures

The environmental significance matrix adopted is based on the well-known "weighted scoring" or "weighing and scoring" method used as a tool in various decision analysis applications. In this method, the following steps takes place:

- 1. Attributes relevant to the project are chosen
- 2. Weights or numerical values are assigned to each attribute depending on its importance (values should be based on objective data or expert opinion to exclude subjectivity during the process).
- 3. Scores are allocated to each option to reflect its status with respect to each attribute

The final result is a single weighted score for each option, which is used to quantify its overall performance/significance. As such, the adopted matrix is designed to allow subjective conclusions to be numerically recorded or quantified, therefore providing at the same time an impact evaluation and quantitative record to revert to in the future:

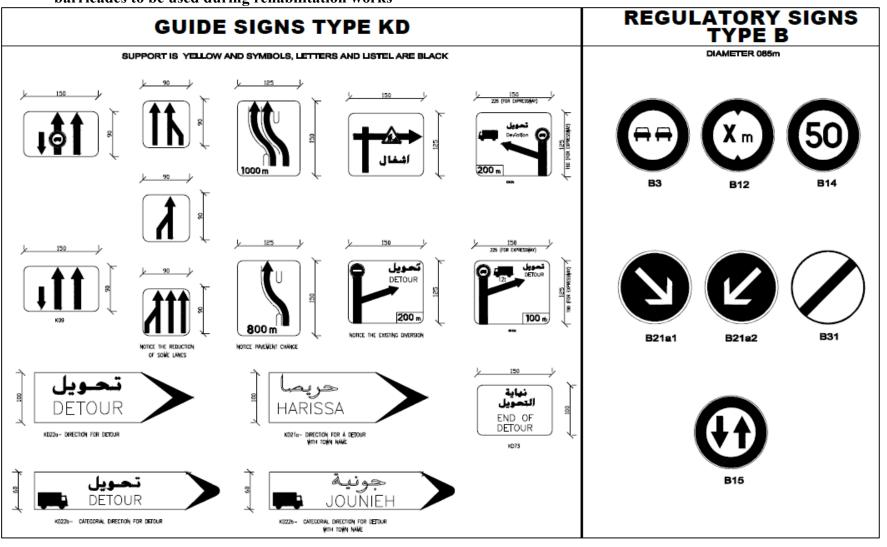
Table H Significance Impact Matrix

	8	Magnitude x Extent x Duration									
	1	2	3	4	5	6	7	8	9		
po cx	2	4	6	8	10	12	14	16	18		
lihood X luency	3	6	9	12	15	18	21	24	27		
Likelihood x Frequency	4	8	12	16	20	24	28	32	36		
	5	10	15	20	25	30	35	40	45		
	6	12	18	24	30	36	42	48	54		

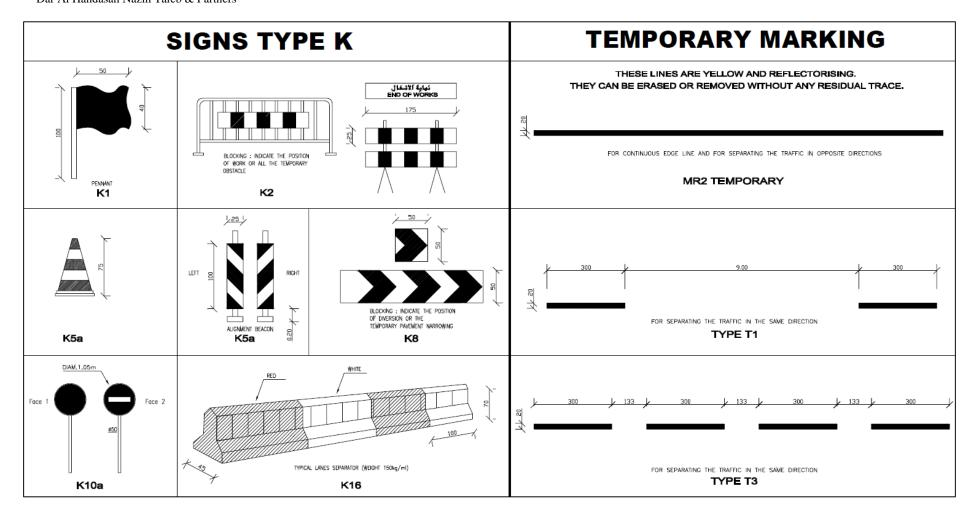
Yellow: Negligible / Green: Low significance / Blue: Medium significance / Red: High significance

barricades to be used during rehabilitation works

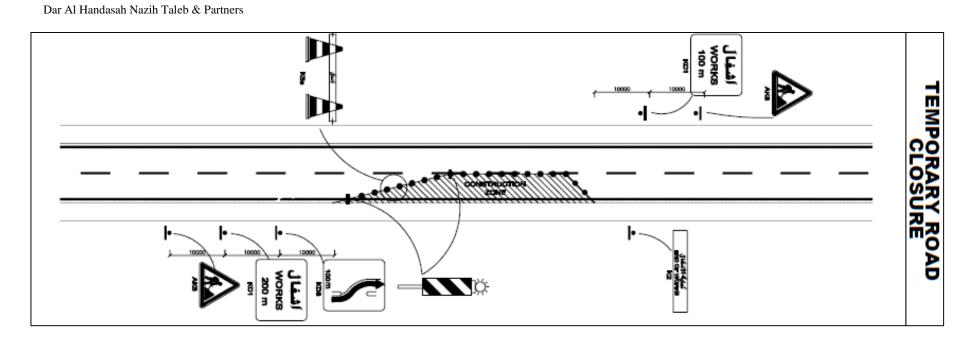
Annex 3: Road signs, markings, lights, and



Geoflint s.a.r.l, Lebanon - P-180 -



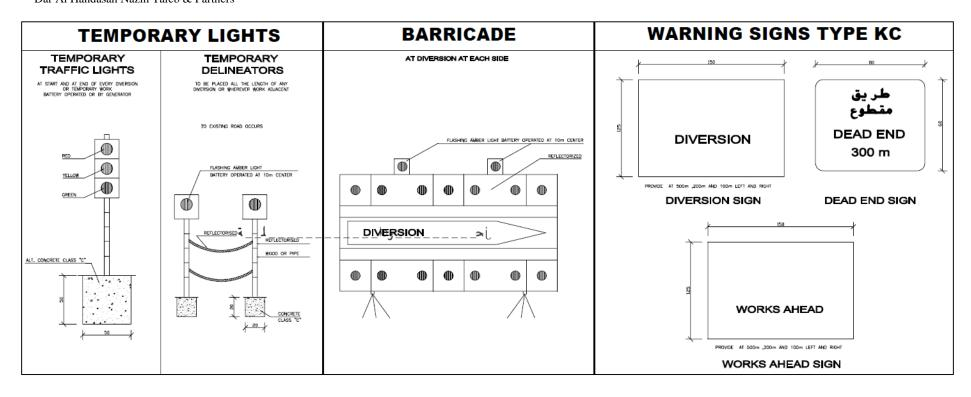
Geoflint s.a.r.l, Lebanon - P-181 -



Geoflint s.a.r.l, Lebanon - P-182 -

WARNING SIGNS TYPE SIDE 0.70 m	BY FLAGMEN STANDARD SIGNS PADDLE	
AK2 AK3 AK4 AK4 AK17 AK22	AK5 200 m AK3+KM1 AK3+KM1 AK3+KM1 AK3+KM1 AK3+KM1 AK3+KM1 AK4+KM9 AK5+KM9 AK5+KM9	STOP

Geoflint s.a.r.l, Lebanon - P-183 -



Geoflint s.a.r.l, Lebanon - P-184 -

Annex 4: Code of Conduct

Table I Contractor Code of Conduct Form (in English)

Contractor Code of Conduct:

- 1. All employees, associates, and representatives commit to treating women, children (under the age of 18), and men with respect, regardless of race; color; language; religion; political or other opinion; national, ethnic or social origin; sexual orientation or gender identity; disability; birth or other status.
- 2. GBV constitutes acts of gross misconduct and is therefore grounds for sanction, which may include penalties and/or termination of employment. All forms of GBV are unacceptable, regardless of whether they take place on the worksite, the worksite surroundings, or off-site. In addition to the potential sanctions listed above, legal prosecution will be pursued, if appropriate, for any employees, associates, and representatives alleged to have committed GBV.
- 3. Demeaning, threatening, harassing, abusive, or sexually provocative language and behavior are prohibited among all company employees, associates, and representatives.
- 4. Sexual favors, making promises or favorable treatment dependent on sexual acts are prohibited.
- 5. Unless there is the full consent by all parties involved, sexual interactions between the company's employees (at any level) and members of the surrounding communities are prohibited. This includes relationships involving the withholding or promise of any kind of reward.
- 6. All employees, including volunteers and sub-Contractors are expected to report suspected or actual GBV by a fellow worker, whether in the same company or not. Reports must be made in accordance with GBV allegation procedures.
- 7. All employees are required to attend an induction training course prior to commencing work on site to ensure they are familiar with the GBV Code of Conduct.
- 8. All employees must attend a mandatory training course once a month for the duration of the contract starting from the first induction training prior to commencement of work to reinforce the understanding of the institutional GBV Code of Conduct.
- 9. All employees will be required to sign an individual code of conduct confirming their agreement to support GBV activities.

I do hereby acknowledge that I have read the foregoing GBV Code of Conduct, and on behalf of the company agree to comply with the standards contained therein. I understand my role and responsibilities to prevent and respond to GBV. I understand that any action inconsistent with this Code of Conduct or failure to take action mandated by this Code of Conduct may result in disciplinary action.

Con	npany	Name:

Signed by:

Title:

Date:

Table J Contractor Code of Conduct Form (in Arabic)

:مدونة قواعد سلوك المقاول

. 1يلتزم جميع الموظفين والمنتسبين والممثلين بمعاملة النساء والأطفال (تحت سن ١٨ عامًا) والرجال باحترام ، بغض النظر عن العرق ؛ اللون؛ اللغة؛ الدين؛ الرأي السياسي أو غيره؛ الأصل القومي أو العرقي أو الاجتماعي؛ التوجه الجنسي أو الهوية الجنسية؛ العجز؛ الولادة أو

- 2يُشكل العنف المبني على النوع الاجتماعي أفعال سوء سلوك جسيمة ، وبالتالي فهو سبب للعقوبة ، والتي قد تشمل عقوبات و / أو إنهاء العمل. جميع أشكال العنف المبنى على النوع الاجتماعي غير مقبولة ، بغض النظر عما إذا كانت تحدث في موقع العمل ، أو محيط موقع العمل ، أو خارج الموقع. باإلضافة إلى العقوبات المحتملة المذّكورة أعاله ، ستتم متابعة المقاضاة القانونية ، إذا كان ذلك مناسبًا ، ألي من الموظّفين والشّركاء والمُمثّلين المزعوم أنهم ارتكبوا العنف المبني علّى النوع االجتماعي. .3تحظر اللغة والسلوك المهين ، أو التهديد ، أو المضايقة ، أو المسيء ، أو الاستفزازي الجنسي بين جميع موظفي الشركة ، والزملاء ،

. 4يحظر التحيز الجنسى ، والوعود أو المعاملة المفضلة التي تعتمد على الأفعال الجنسية.

. ويترب المستوقع من جميع الموظفين ، بمن فيهم المنطوعون والمقاولون من الباطن الإبلاغ عن العنف المبني على النوع الاجتماعي المشتبه به أو الفعليّ من قبل زميل عامل ، سواءً في نفس الشركة أمّ لا. يجبّ إعداد التقارير ُ وفقًا لإجراءات ادعاء العنف المبني على النوع الاجتماعي. . 7 يُطْلب من جميع الموظفين حضور وروة تدريبية تمهيدية قبل بدء العمل في الموقع للتأكد من أنهم على دراية بقواعد السلوك المتعلقة بالعنف المبنى على النوع الجتماعي.

. هيجُّب على جُميع الموظفين حضور دورة تدريبية إلزامية مرة واحدة في الشهر طوال مدة العقد بدءًا من التدريب التمهيدي الأول قبل بدء العمل لتعزيز فهم مدونة قواعد السلوك المتعلقة بالعنف القائم على النوع الاجتماعي.

. وسيُطلب من جميع الموظفين التوقيع على مدونة سلوك فردية تؤكد موافقتهم على دعم أنشطة العنف المبنى على النوع االجتماعي.

أقر بموجب هذا بأنني قرأت مدونة قواعد السلوك المتعلقة بالعنف المبنى على النوع الاجتماعي السابقة ، وبالنيابة عن الشركة أوافق على الامتثال للمعايير الواردة فيها. أفهم دوري ومسؤولياتي لمنع العنف المبنّي على النوّع الاجتماعي والاستجابة له. أفهم أن أي إجراء يتعارض مع مدونة قواعد السلوك هذه أو عدم اتخاذ إجراء يفرضه قانون قواعد السلوك هذا قد يؤدي إلى اتخاذ إجراءات تأديبية. اسم الشركة:

مو قعة من قبل:

العنوان:

التاريخ:

Table K Individual Code of Conduct Form (in English)

- This individual Code of Conduct should be signed by all employees, from senior managers through the operational staff, and should also be required from any Contractors working with the company.
- I, acknowledge that preventing gender-based violence (GBV) is important, and that preventing it is my responsibility. At [Company], GBV activities constitute acts of gross misconduct and are therefore grounds for sanctions, penalties or potential termination of employment. All forms of GBV are unacceptable, be it on the worksite, the worksite surroundings, or in the community. Prosecution of those who commit GBV may be pursued if appropriate.
- I agree that while working on the [Project], I will:
- Consent to a police background check.
- Treat women, children (persons under the age of 18), and men with respect regardless of race; color; language; religion; political or other opinion; national, ethnic or social origin; sexual orientation or gender identity; disability; birth or other status.
- Not use language or behavior towards women, children or men that is inappropriate, harassing, abusive, sexually provocative, demeaning or culturally inappropriate.
- Not request or engage in sexual favors—for instance, making promises or favorable treatment dependent on sexual acts.
- Understand that unless there is the full consent by all parties involved, sexual interactions between the company's employees (at any level) and members of the surrounding communities are prohibited. This includes relationships involving the withholding or promise of monetary or non-monetary reward.
- Attend and actively partake in training courses related to HIV/AIDS and GBV as requested by my
 employer.
- Report through the grievance redress mechanism or to my manager any suspected or actual GBV by a fellow worker, whether in my company or not, or any breaches of this Code of Conduct.

Sanctions

[Company] has established a grievance redress mechanism for receiving, reviewing, and addressing allegations of GBV. If an employee has breached the Code of Conduct, the employer will take disciplinary action which could include:

- Informal warning
- Formal warning
- Additional training
- Loss of up to one week's salary
- Suspension of employment (without payment of salary), for a minimum period of one month up to a maximum of six months
- Termination of employment

In addition to the above, if warranted, [Company] will report the employee to the police as per local legal regulations.

I understand that it is my responsibility to use common sense and avoid actions or behaviors that could be construed as GBV or breach this Code of Conduct. I do hereby acknowledge that I have read the foregoing Code of Conduct, do agree to comply with the standards contained therein and understand my roles and responsibilities to prevent and respond to GBV. I understand that any action inconsistent with this Code of Conduct or failure to take action mandated by this Code of Conduct may result in disciplinary action and may affect my ongoing employment.

Individual Name:		
Signed by:		
<u>Title:</u> Date:		
Date:		

Geoflint s.a.r.l, Lebanon - P-187 -

Table L Individual Code of Conduct Form (in Arabic)

•يجب التوقيع على مدونة قواعد السلوك الفردية هذه من قبل جميع الموظفين ، من كبار المديرين من خلال الموظفين التشغيليين ، ويجب أن تكون مطلوبة أيضًا من أي مقاولين يعملون مع الشركة.

•أنا ______ الموقع أدناه ,أقر بأن منع العنف القائم على نوع الجنس مهم وأن منعه هو مسؤوليتي. في [الشركة] ، تشكل أنشطة العنف المبني على النوع الاجتماعي أفعال سوء سلوك جسيمة ، وبالتالي فهي أسباب للعقوبات أو العقوبات أو إنهاء العمل المحتمل. جميع أشكال العنف المبني على النوع الاجتماعي غير مقبولة ، سواء كانت في موقع العمل أو في محيط موقع العمل أو في المجتمع. يمكن ملاحقة من يرتكبون العنف المبنى على النوع الاجتماعي إذا لزم الأمر.

•أوافق على أننى أثناء العمل في [المشروع] ، سأقوم بما يلي:

• الموافقة على الفحص الأمنى للشرطة.

•معاملة النساء والأطّفال (الأشخاص الذين تقل أعمار هم عن ١٨ سنة) والرجال باحترام بغض النظر عن العرق ؛ اللون؛ لغة؛ دين؛ الرأي السياسي أو غيره ؛ الأصل القومي أو العرقي أو الاجتماعي ؛ التوجه الجنسي أو الهوية الجنسية ؛ عجز؛ ولادة أو حالة أخرى.

• عدم استخدام لغة أو سلوك تجاه النساء أو الأطفال أو الرجال غير اللائق أو المضايقة أو التعسفي أو الاستفزازي الجنسي أو المهين أو غير المناسب ثقافياً.

• لا تطلب أو تشارك في خدمات جنسية - على سبيل المثال ، تقديم و عود أو معاملة تفضيلية تعتمد على الأفعال الجنسية.

• افهم أنه ما لم يكن هناك موافقة كاملة من جميع الأطراف المعنية ، يحظر التفاعل الجنسي بين موظفي الشركة (على أي مستوى) وأعضاء المجتمعات المحيطة. وهذا يشمل العلاقات التي تنطوي على حجب أو الوعد بمكافأة نقدية أو غير نقدية.

•حضور والمشاركة بنشاط في الدورات التدريبية المتّعلقة بفيروس نقص المناعة البشرية / الإيدّز والعنف القائم على نوع الجنس بناء على طلب صاحب العمل.

•الإبلاغ من خلال آلية معالجة النظلمات أو إلى مديري عن أي نوع من أنواع العنف المبني على النوع الاجتماعي المشتبه فيه أو الفعلي من قبل زميل عامل ، سواء في شركتي أم لا ، أو أي انتهاكات لقواعد السلوك هذه.

أنشأت [الشركة] آلية لمعالجة المظالم لتلقي ومراجعة ومعالجة مزاعم العنف المبني على النوع الاجتماعي. إذا انتهك موظف قواعد السلوك ، فإن صاحب العمل سيتخذ إجراءات تأديبية قد تشمل:

•تحذير غير رسمي

•تحذير رسمي

•تدريب إضافي

•فقدان راتب يصل إلى أسبوع واحد

•تعليق العمل (بدون دفع الرآتب) ، لمدة لا تقل عن شهر واحد بحد أقصى ستة أشهر

•الفصيل من العمل

بالإضافة إلى ما سبق ، إذا لزم الأمر ، ستقوم [الشركة] بإبلاغ الموظف بالشرطة وفقًا للوائح القانونية المحلية.

أفهم أنه من مسؤوليتي استخدام الحس السليم وتجنب الإجراءات أو السلوكيات التي يمكن تفسيرها على أنها العنف المبني على النوع الاجتماعي أو خرق قواعد السلوك هذه. أقر بموجب هذا أنني قرأت مدونة قواعد السلوك السابقة ، وأوافق على الامتثال للمعابير الواردة فيها وفهم أدواري ومسؤولياتي لمنع العنف المبني على النوع الاجتماعي والاستجابة له. أفهم أن أي إجراء يتعارض مع مدونة قواعد السلوك هذه أو عدم اتخاذ إجراء يفرضه قانون قواعد السلوك هذا قد يؤدي إلى إجراء تأديبي وقد يؤثر على عملى المستمر.

الاسم الفردي:

موقعة من قبل:

العنوان:

التاريخ:

Annex 5: Public Consultation Notes, Presentation, Invitation Letters, and Attendance Sheets

Notes:

The concerned municipalities were firstly interested regarding their main role in this project and in monitoring any potential law violations by the contractor during the rehabilitation phase. In particular, they asked about the procedure of sending their complaints in case the contractor did not abide by the ESMP guidelines. In this context, the consultant and the representative of CDR explained that as head of municipalities their main role is to inform people about the project and at a later stage, they have a major role in assisting CDR in monitoring the contractor during project implementation. Any violation observed must be reported to CDR. Moreover, the representative of CDR explained to the concerned parties that:

- The project will include a GRM that will register and address grievances and complaints from individuals and households who are affected by the project. Any complaints must be reported to CDR.
- Project monitoring and verification will be undertaken by CDR, the implementing agency, to ensure the project is being implemented in line with the proposed objectives (a supervisory consultant will be monitoring the contractor during the rehabilitation phase ensuring he is abiding by the ESMP). Moreover, it was explained that if the contractor did not comply with the set social and environmental guidelines, they will face penalties.
- Progress reports will be prepared by CDR to the Bank for review. Moreover, the World Bank will ensure continuous implementation support.
- World Bank specialists who are based in Beirut will have regular interaction with CDR. This will allow the Bank to perform continuous monitoring of works.

The second main concern was the coordination with relevant authorities, especially with respect to public works (i.e. wastewater and water infrastructure, etc.). The head of municipalities were worried whether there would be coordination among ministries and infrastructural institutions before the project implementation to avoid re-excavations of roads and further disturbances and pressures. In this context, the public was informed that CDR will ensure that a full coordination among municipalities and authorities prior to project execution.

Third, local authorities were not satisfied about the selection of roads within the scope of REP. According to them, there are roads that are in greater need for rehabilitation. They asked about the selection process as they were not consulted at the beginning of the project. In this context, the consultant explained that the Government prioritized roads in Zahle Caza based on municipalities' official requests beside several technical criteria.

Further, technical concerns where revealed during the meeting including whether the scope of work encompasses installing new drainage systems when needed and rehabilitating existing wastewater channels that are in bad conditions. In this context, the consultant explained that,

Geoflint s.a.r.l, Lebanon - P-189 -

Road and Employment Project (REP)
Republic of Lebanon - Council for Development and
Reconstruction
Dar Al Handasah Nazih Taleb & Partners

when needed, proper drainage systems will be installed, however, wastewater channels are not included in the project scope.

A side meeting with the female attendees (five women) was held to further understand their concerns. Women were mainly worried about the employment issue. According to them, workers must be hired from the surrounding local communities with a preference for Lebanese workers. In this context, the consultant explained that the ESMP will recommend the contractor to conduct to hire local labors, with a fair allocation between Lebanese and Syrians, during the rehabilitation phase. Further, they were worried about the type of activities and obstruction of roads (namely when roads are close to schools). It was thus explained that the Contractor will communicate with the concerned municipalities and disseminate the project work schedule prior to the commencement of works. Further, the rehabilitation works should not be performed during peak traffic hours. It is also suggested to perform works at night to ensure that access to surrounding shops, residential entities and schools is not hindered. Finally, potential complaints from work activities can be sent to CDR in the context of the project GRM mechanism.

As for NGOs Consultation, this ESMP has targeted them according to their position in Lebanon. They consist of two levels as follows: (1) Local: they are specific to Zahle Caza. Their mission is to address different concerns and issues among the local society including social, economic, gender equality, environment, poverty, women empowerment, etc. and (2) International: They are covering the whole country and their consultation will be applied to all the ESMPs of the REP. When the crisis in Syria erupted in early 2011, numerous International NGOs responded to the humanitarian crisis and worked directly with the Syrian in Lebanon by providing aid and responding to their critical situation.

These NGOs were present at the meeting and they asked about their particular role within this project. Further, they suggested to offer guidelines and training for workers once the implementation of the project started. In this context, the consultant suggested that they communicate with CDR in this respect.

Photos:

Public Participation meeting for Zahle Roads (building of Union of Municipalities of Middle Bekaa)



Public Participation meeting for Zahle Roads - Side meeting with women





Slides:

نقاط حوار الجلسة

- المقدمة
- أهداف اللقاء
- الجهات المعنية بالمشروع
 - وصف المشروع
- ماذا يتضمن المشروع خلال مرحلة التنفيذ؟
- الأثار البيئية والاجتماعية الإيجابية للمشروع
- الأثار البيئية والاجتماعية السلبية المحتملة للمشروع
 - خطة الإدارة البيئية والإجتماعية
 - أسئلة ومناقشة عامة



مشروع الطرق والعمالة في لبنان

خطة الإدارة البيئية والاجتماعية

قضاء زحلة

حلسة مشاركة العامة





مقدمة

- يخطِّط مجلس الانماء والاعمار لتنفيذ مشروع الطرق والعمالة في لبنان عبر تمويل من البنك الدولي
 - يشمل المشروع أعمال تأهيل عدة طرق في بلدات من كافة الأقضية اللينانية
 - يهدف هذا المشروع إلى تحسين كفاءة قطاع الطرق من خلال تحديد أولوبات أعمال الطرق وتحسين تقنيات إدارة شبكة الطرق والسلامة

مقدمة

- تتمتع شبكة الطرق في لبنان بنطاق وتغطية كافيين بشكل عام
- لكن نسبة كبيرة من تلك الطرق في حالة سيئة وهو الأمر الذي يؤدي إلى إعاقة التنمية المحلية والاقتصادية، خاصة في المناطق الريفية التي تعتبر فيها حالة شبكة الطرق أدنى مستوىً من حالة الطرق على المستوى الوطنى ككل

- P-192 -Geoflint s.a.r.l. Lebanon

2. الجهات المعنية بالمشروع

الصفة	الجهة
مموّل المشروع	البنك الدولي
إدارة وتنفيذ	مجلس الانماء والاعمار
استشاري هندسي	دار الهندسة نزيه طالب وشركاه
استشاري بيئي	جيو فانت ش <u>.</u> م.م.

1. أهداف اللقاء

- تحقيق الشفافية عبر إعلام الرأي العام بالمشروع لإبداء ملاحظاتهم وذلك وفقاً لسياسة ضمانات البنك الدولي (سياسة تشغيلية رقم 4.01)
- عرض لأهم الأثار البيئية والاجتماعية والتدابير التخفيفية المرتبطة
 بتنفيذ المشروع
- مناقشة خطة الإدارة البيئية والإجتماعية للمشروع التي تهدف لحماية الصحة البشرية، السلامة العامة والموارد البيئية





3. وصف المشروع

Road 3a: 4.5 km زبدل – مكسة – قب الياس



Geoflint s.a.r.l, Lebanon - P-193 -







Road 3b: 5.55 km

عنجر

عنجر - مجدل عنجر







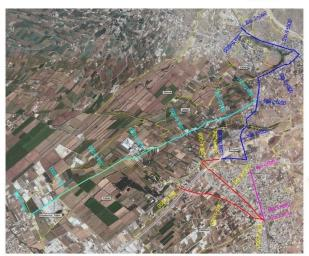


3. وصف المشروع

Road 3c: 16.2 km

تعلبايا – شتور ا

تعلبايا



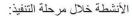
- P-194 -Geoflint s.a.r.l, Lebanon

5. الآثار البيئية والاجتماعية الإيجابية للمشروع

مشاريع الطرق:

- تقلل أو تمنع الغبار، وتحسن التصريف، وتقلل العقبات المرورية
- تضمن سلامة الطرق وخاصة القريبة على المدارس والمحلات
 - تحد من الحوادث المرورية
 - تشجع الناس على الحفاظ على نظافة وأمانة أحيائهم
- ترفع قيمة الأراضي وتزيد الخيارات للأنشطة التجارية على طول الطريق

4. ماذا يتضمن المشروع خلال مرحلة التنفيذ؟



- استبدال أو تأهيل طبقات الإسفلت بحسب نتائج اختبار من أجل
 إعادة تأهيل
 - إعادة تأهيل شبكة تجميع مياه الأمطار عند الحاجة
 - وضع إشارات السير وتخطيط الطرقات
 - بناء جدران دعم وحاجز السلامة عند الحاجة



الآثار البيئية والاجتماعية السلبية المحتملة للمشروع خلال مرحلة التنفيذ

التدابير التخفيفية	الأثار المحتملة على المجتمع
 التخطيط والتشغيل السليمين للتحويلات المرورية إعادة تأهيل الطريق بشكل تدريجي وضع علامات سير وأنظمة إضاءة في الأماكن الحساسة لضمان سلامة النقل 	تغير في حركة السير
 تطوير خطة للتأكد من إلتزام المقاولين بالمبادئ التوجيهية للصحة والسلامة المهنية توفير المعدات المناسبة للحماية الشخصية توفير التدريب على الصحة والسلامة المهنية للعمال تتوفير التدريب السلامة فيما يخص الأضواء والشرائط البرتقالية والبيضاء 	خطر على الصحة والسلامة المهنية والعامة (في حال حصول اي حادث)
 تسريع العمل من خلال الوضع والالتزام بأهداف ومقاييس واضحة لتقييم الأذاء ومتابعة مدير العمل إعادة تأهيل الطريق بشكل تدريجي 	تأثر الحركة التجارية للمؤسسات والمحال القائمة على جانبي الطريق
 حصر الأعمال في ساعة محددة ومصرح عنها سابقاً صيانة دورية للمعدات وتجنب تعطلها الحد من إستخدام الأجهزة والمعدات التي تسبب الضوضاء خصوصاً بالقرب من المنشآت الحساسة (المدارس وأماكن الصلاة) 	الضوضاء

الآثار البيئية والاجتماعية السلبية المحتملة للمشروع خلال مرحلة التنفيذ

التدابير التخفيفية		الآثار المحتملة على البيئة
إستخدام ألات ذات انبعاثات منخفضة توجيه مصادر الإنبعاثات بعيداً عن المساكن المحيطة رش الطرق بإنتظام بالمياه لمكافحة الغبار تغطية مركبات نقل المواد الأولية والمخلفات من وإلى موقع المشروع تحديد سرعة الشاحنات والمركبات	•	تلوث الهواء
استخدام حواجز لمنع وصول الترسبات الرملية الى قنوات المياه تغطية مواد البناء لتجنب غسلها إلى المسطحات المانية تطبيق ممارسات ترشيد المياه من قبل عمّال البناء	:	تلوث المياه
التأكد من صيانة المركبات والمعدات ومن عدم وجود أي تسر ب للوقود توفير أطقم في الموقع لمعالجة أي انسكاب عرضي على الفور تعيين مسؤولين عن الممارسات الجيدة في الموقع بما في ذلك العلاج السريع لأي انسكاب عرضي	•	تلوث التربة
تدريب الموظفين على إدارة النفايات إز الة المخلفات الصلبة من الموقع خلال 24 ساعة، والتخلص منها في مكبات قانونية محددة.	:	إنشاء المخلفات الصلبة

Geoflint s.a.r.l, Lebanon - P-195 -

7. خطة الإدارة البيئية والإجتماعية

الآثار البيئية والاجتماعية السلبية المحتملة للمشروع خلال مرحلة التشغيل

هدف الخطة الادارة البيئية: مراقبة المشروع والتأكّد من مطابقته مع جميع المعايير البيئية. بعد در اسة الاثار المحتملة للمشروع ، تقوم الدر اسة باقتراح اساليب تخفيفية لهذه الاثار وسبل لمراقبتها.

خطة الادارة البيئية تتضمن:

- مر اقبة نو عية المياه
- مر اقبة نوعية التربة
- مراقبة نوعية الهواء
- مراقبة نوعية التنوع البيولوجي
- مراقبة الصحة والسلامة العامة
- خطة طوارئ في حال حدوث اي حادث مفاجئ.

الآثار المحتملة على البيئة	التدابير التخفيفية
اضطراب الأنظمة الايكولوجية (زيادة مستويات التلوث الصوئي)	 استخدام مصادر الإضاءة الصديقة للطيور بدلاً من الأضواء الصناعية للطرق العامة
زيادة الجريان السطحي Increased) (runoff وتسريب محتمل للمعادن الثقيلة	 إعادة تأهيل شبكة تجميع مياه الأمطار عند الحاجة
زيادة سرعة المائقين	• وضع إشارات المرور و تعيين الحد الاقصى لسرعة المركبات

أسئلة ومناقشة عامة

يمكنكم إبداء رأيكم عبر التواصل

مع شركة **جيو فلنت ش.م.م.** هاتف: 3/4/ 662 659 فاكس: 05 954 662 Ext. 108 بريد الكتروني: m.ballouk@geoflint.com

أو عبر التواصل مع وحدة مشروع الطرق والعمالة في مجلس الانماء والاعمار هاتف: 01 980096 Ext. 317 بريد الكتروني: rstephan@cdr.gov.lb

شكـــراً لحضوركم ومشاركتكم

Geoflint s.a.r.l, Lebanon - P-196 -

Public Consultation Invitation Letters



Geoflint s.a.r.l.
Cell.: 00961-3-219 059
Phone: 00961-5-954 662/3/4
Fax: Ext. 108
GF floor – center Mar Roukoz- Hazmeth
P.O.Box: 45 - 165
BEIRUT – LEBANON
website: www.geoflint.com

جبو قلنت شرم م. خلبوی: ۱۹۰۵ - ۱۹۲۱ - ۱۹۹۱ و مقطعت کام ۱۹۹۲ - ۱۹۹۱ و استفاد ۱۹۹۲ و استفاد ۱۹۹۱ و المستفرد المستفرد المستفر المستفر المستفر و المستفر المستفر و المستفر المستفر المستفر المستفر المستفر المستفر المستفرد (ما ۱۹۳۵ و ۱۳۹۲۲۱ و المستفرد المستفدل المستفدات ال

الموضوع: دعوة لحضور إجتماع مشاركة عامة حول مشروع "الطرق والعمالة"

تحية طيبة وبعد،

بما أن مجلس الإنماء والإعمار يقوم بتمويل من البنك الدولي بتنفيذ مشروع "الطرق والعمالة" لتأهيل طرقات في جميع المحافظات اللبنانية، بإستثناء محافظة بيروت؛

ولما كانت تكلفت شركة دار الهندسة نزيه طالب وشركاه من قبل مجلس الإنماء والإعمار للقيام بالدراسات الهندسية والبيئية المتعلقة بالمشروع والتي بدورها كلفت شركة جيوفلنت ش.م.م. للإستشارات البيئية بإعداد خطة ادارة بيئية وإجتماعية للمشروع المذكور؛

وحيث أنه برزت الضرورة لعقد اجتماعات تشاورية مع الجهات المعنية والعامة بشؤون البيئة والأمور الإجتماعية ذات الصلة بمشاريع الطرق والإستماع إلى آرائهم المتعلقة بالمشروع؛

ويما أن قضاء زحلة يتضمن ٣ طرقات من مجموع الطرقات الملحوظة للتأهيل في هذا المشروع؛

لذلك

ندعوكم لحضور إجتماع مشاركة للعامة في تمام الساعة الحادية عشر صباحاً من يوم الأربعاء الواقع في ٢٦ شباط في مبنى اتحاد بلديات البقاع الاوسط ؛ ونتمنى على المواطنين الكرام، إبداء الملاحظات الخطيّة، في حال وجودها، حول المشروع المذكور، وإرسالها إلى شركة جيوفلنت ش.م.م. بواسطة الفاكس على الرقم التالي: ٥/٩٥٤٦٦٢ أو إيداعها في مبنى اتحاد بلديات البقاع الاوسط.

وتفضلوا بقبول فائق الاحترام



Road and Employment Project (REP)

Republic of Lebanon - Council for Development and Reconstruction

Dar Al Handasah Nazih Taleb & Partners

Public Consultation Attendance Sheets



ا جنماع في قرفر ألحاد بلوبات البعثاع الدُّ وسط

26/2/2020

REP project

ESMP-Public Participation قائمة حضور

	فانمه حضور	
	المنصب	lYma
8/4	رئس ای دبلوا عالمهای الا	9 My 2/28
	2 Ladais	a l'illuscirle
	ميت قبل حتى	- sle vies
	deline amois,	- Mel DED
Con	de Coly of John Cin	blica Chile
MOM. COM		نحر املي سخيين
il com	كا تد لدة جريا	فرعة زهر وزمات
mil. con		مامرنادر
nail con	, ,	and U/s
re lebonon.		Allie yot
himaija t	ne Himaya	0 3 1 b sel
con of	أ صري الأديار المرام ا	(march = 137)

Geoflint s.a.r.l, Lebanon - P-198 -



26/2/2020

REP project

ESMP-Public Participation قائمة حضور

رقم الهاتف	البريد الإلكتروني	المنصب	الاسم
N1745284		2 ha jest and di2.	crais silly
03/54963	1 h_Oubari@yahoo	CDP-PT COOK	do C321 10
MEKKKKK	may or Emafdel anger gay	رف لد و محدل عن	ind,
VI- V909V.	m.chalbahy@live.com	متنار بيئي	ع) ريع الكالومي
03/569644	01	dasel 1-+	28 (56)
03/461593	nadire bast 850 hotmail.com	ا خاريات العام لارخ	ك ال زندين
•			
			ν

Geoflint s.a.r.l, Lebanon - P-199 -

Annex 6: Complaint Register Form

Name, phone and address of Complainant	Date of the complaint	Complaint issue and action taken	Corrective Action	Name of employer/ representative notified of complaint	Type of Complaint	Date of close out

Annex 7: Archaeological Chance Find Procedures

These procedures were developed in accordance with the Lebanese regulations and the World Bank Guidelines - OP 4.11.

Protection of Archaeological and Historical Sites'

- A. Excavation in sites of known archaeological interest should be avoided. Where this is unavoidable, prior discussions must be held with the Directorate of Antiquities in order to assign an archaeologist to log discoveries as rehabilitation activities proceed. Where historical remains, antiquity or any other object of cultural or archaeological importance are unexpectedly discovered during rehabilitation works and in an area that is not previously known for its archaeological interest, the following procedures should be applied:
 - a) Stop rehabilitation activities.
 - b) Delineate the discovered site area.
 - c) Secure the site to prevent any damage or loss of removable objects. In case of removable antiquities or sensitive remains, a night guard should be present until the responsible authority takes over.
 - d) Notify the responsible authorities, the General Directorate of Antiquities and local authorities (within less than 24 hours).
 - e) Responsible authorities would be in charge of protecting and preserving the site before deciding on the proper procedures to be carried out.
 - f) An evaluation of the finding will be performed by the General Directorate of Antiquities. The significance and importance of the findings will be assessed. cultural heritage experts will determine whether archaeological material discovered during the project life-cycle requires: (a) documentation only; (b) excavation and documentation: or (c) conservation in place; and will manage the archaeological material accordingly.
 - g) Decision on how to handle the finding will be reached based on the assessment and could include changes in the project layout in case of finding an irrevocable remain of cultural or archaeological importance
 - h) Implementation of the authority decision concerning the management of the finding.
 - i) Rehabilitation work could resume only when permission is given from the General Directorate of Antiquities after the decision concerning the safeguard of the heritage is fully implemented.
- B. In case of delay incurred in direct relation to Archeological findings not stipulated in the contract (and affecting the overall schedule of works), the contractor may apply for an extension of time. However, the contractor will not be entitled for any kind of compensation other than what is directly related to the execution of the archeological findings works and protections.

Geoflint s.a.r.l, Lebanon - P-201 -