

# REPUBLIC OF LEBANON COUNCIL FOR DEVELOPMENT AND RECONSTRUCTION

# Consultancy Services For Roads Routine Maintenance And Rehabilitation of Remaining Roads For Lot3 (Nabatieh, Marjayoun, West Bekaa, Rachaya, Hasbaya, Jezzine & Saida Cazas)

CDR Contract No. 20836

Environmental & Social Management Plan (ESMP)
For Roads Routine Maintenance in West Bekaa Caza
(Stage 1.2.b of Task 1)

August 2022



ASSOCIATED CONSULTING ENGINEERS

**B.P. 11 - 3446 BEIRUT- LEBANON** 



# **TABLE OF CONTENTS**

Table o	f Cor	ntents	2
List of 1	Γable	S	4
List of F	igur	es	5
List of A	Acror	nyms	6
Executi	ve Sı	ummary – Non-Technical Summary	7
1. In	trod	uction	21
1.1	Р	roject Background	21
1.2	Р	roject Rationale	21
1.3	R	eport Objectives	22
1.4	Ν	1ethodology	22
2. Po	olicy,	Legal & Administrative Framework	23
2.1		ational Environmental and Social Legal Framework	
2.2	٧	/ord Bank Policies	24
2.3		ternational Treaties and Conventions	
2.4	Ε	nvironmental Health and Safety (EHS) Guidelines of the WB	25
3. De	escri	otion of the Proposed Project	26
3.1	L	ocation	26
3.2	Р	roject Activities	27
3.	2.1	Incidental Repair Works	27
3.	2.2	Pavement Repair Works	27
3.	2.3	Concrete Repair Works	28
3.	2.4	Traffic Control Devices	28
3.3	Ν	laterial and Equipment	28
3.4	S	te Construction Staffing and Facilities	29
4. De	escri	otion of the Environment and Social Context	30
4.1	Р	hysical Environment	30
4.	1.1	Topography	30
4.	1.2	Geology	30
4.	1.3	Hydrogeology	31
4.	1.4	Climate and Meteorology	31
4.	1.5	Air Quality	32
4.	1.6	Land Use/Land Cover	32
4.2	В	iological Environment	32
4.	2.1	Flora	32
4.	2.2	Fauna	33
4.	2.3	Ecologically Sensitive Areas	33

4.3	Socio Economic Environment	33
4.3	3.1 Demographic Profile	33
4.3	3.2 Economic Activities and Infrastructure	33
4.3	3.3 Education Services	34
4.3	3.4 Health Services	34
4.3	3.5 Cultural Heritage	34
4.3	3.6 Road Sensitive Receptors	35
5. En	vironmental and Social Impact Analysis and MitiGation	36
5.1	Assessment Methodology	36
5.2	Potential Positive Impacts during Maintenance	36
5.3	Impacts and Mitigation during Maintenance Activities	36
6. En	vironmental and Social Monitoring Plan	53
6.1	Monitoring Plan	53
6.2	Institutional Setup and Capacity Building	57
6.2	2.1 Roles and Responsibilities	57
6.2	2.2 Staff Training	58
6.2	2.3 Documentation and Reporting	58
7. Co	nsultation, Disclosure and GRM	
7.1	Public Consultation	60
7.2	Grievance Redress Mechanism (GRM)	61
7.2	2.1 GRM for Communities	62
7.2	2.2 GRM for Workers	62
8. Bik	bliography	63
Annex 1	L: Topographic Map of West Bekaa Caza	65
Annex 2	2: Geology Map of West Bekaa Caza	66
Annex 3	3: Senstive Areas Map	67
	l: Climate Data	
Allilex 4	s. Climate Data	00
Annex 5	5: Air Quality Data	71
Annex 6	5: Land Use/Land Cover Map of West Bekaa Caza	72
Annex 7	7: Informal Settlements in West Bekaa Caza	73
Annex 8	3: Plans and Procedures during Maintenance Activities	74
Annex 9	9: Public Consultation	80
Annex 1	L0: Grievance Redress Mechanism Form and Log	88

# **LIST OF TABLES**

Table 2-1: National Legal Framework related to Project	23
Table 2-2: World Bank Policies	24
Table 2-3: Relevant International Treaties and Conventions	25
Table 2-4: WBG EHS Guidelines and National Regulations	25
Table 3-1: Primary Roads in West Bekaa Caza	26
Table 5-1: Environmental and Social Impacts during Maintenance Activities	37
Table 6-1: Environmental and Social Monitoring Plan during Maintenance Activities	54

# **LIST OF FIGURES**

Figure 3-1: Primary and Secondary Roads Eligible for Maintenance in West Bekaa Caza	26
Figure 6-1: Roads and Employment Project Management Structure	57

## LIST OF ACRONYMS

AASHTO American Association of State Highway and Transportation Officials

ACE Associate Consulting Engineers

CBD Convention on Biological Diversity

CDR Council of Development and Reconstruction

CO Carbon Monoxide

CoM Council of Ministers

EHS Environmental, Health and Safety

ESMP Environmental and Social Management Plans

GBV Gender Based Violence

GRM Grievance Redress Mechanism

IBA Important Bird Area

ILO International Labor Organization

LARI Lebanese Agriculture Research Institute

MoE Ministry of Environment

MoPWT Ministry of Public Works and Transportation

NGOs Nongovernmental Organizations

PIU Project Implementation Unit

REP Road and Employment Project

SEA Sexual Exploitation and Abuse

UNFCCC United Nations Framework Convention on Climate Change

VAC Violence Against Children

WB World Bank

WBG World Bank Group

WHO World Health Organization

# **EXECUTIVE SUMMARY - NON-TECHNICAL SUMMARY**

#### ES1. Introduction

The Council for Development and Reconstruction (CDR) acting as an executing agency on behalf of the Lebanese Council of Ministers (CoM) awarded a contract to Associated Consulting Engineers (ACE), hereinafter the Consultant, to prepare an Environmental and Social Management Plan (ESMP) for roads routine maintenance for primary roads (including International roads/ Highways) in West Bekaa (Lot 3) under Roads and Employment Project (REP) – Road Routine Maintenance & Rehabilitation of Remaining Roads Project. This project is funded by the World Bank (WB).

The project will be implemented over a period of five years and was extended one additional year. The Project's main objectives are to enhance the transport connectivity along selected paved road sections, to create short-term job opportunities for the Lebanese and Syrian communities and to support farmers engaged in crop and livestock production.

This report represents the Environmental and Social Management Plan (ESMP) for Roads Routine Maintenance activities in West Bekaa Caza (Lot 3) in line with WB safeguard Operational Policies, guidelines and national legislation. Noting that the Project was signed before October 2018, date of effectiveness of the Environmental and Social Framework (ESF). It is worth mentioning that some roads under the REP are already under rehabilitation and that the roads under this ESMP are new roads eligible for maintenance.

#### ES2. Existing Policies, Legal and Administrative Framework

The governmental public institutions involved in the different stages of implementation of the roads project as well as its different components are CDR, Ministry of Public Works and Transportation (MOPWT), Ministry of Environment (MOE), Ministry of Agriculture (MOA); Ministry of Labor (MOL), Ministry of Interior and Municipalities (MOIM), and the Ministry of Culture (MOC).

The various laws and regulations that road projects must abide by:

- Labor Law/1946: The Lebanese Labor Code
- Law No. 335/2001: Pursuant to the International Labor Organization ILO Convention No 128
- Law No. 400/2002: Pursuant to ILO Convention No 138
- Decree 8987/2012: Prohibition of employment of minors under the age of 18 in work that may harm their health, safety or morals
- Decree 9129/2022 :Cost of living allowance for employees and workers
- Decision 29/1/2018: Businesses, professions, trades, and jobs that should be restricted to Lebanese only
- Decree 2761/1933: prohibition of wastewater discharge into water streams
- Decree 8735/1974: Conservation of Public Hygiene
- Law 558/1996 : Protection of forests
- MoE Decision 52/1/1996: Requirements to protect air, water, and soil pollution
- MoE Decision 16/1/2022; Emissions Limits Values for Air Emissions
- Law 444/2002: Framework Law for Environmental Protection
- Decree 8803/2002 and its amendments: Organizes the activity of quarries and crushers, licensing procedures, as well as the operation, management
- Law 77/2018: Water Law and rehabilitation of quarries.
- Law 78/2018: Air Quality Law

- Law 80/2018: Integrated Solid Waste Management
- Decree 11802/2008: Occupational prevention, safety, and health in all enterprises subject to the Code of Labor
- Law 166/1933: Antiquity Law amended by law 37/2008
- Decree-Law 118/1977: Municipal Act
- Law 37/2008: Cultural Policy Law
- Law 243/2012: New Traffic Law
- Legislative Decree 340/1943: Penal Code
- Law 58/1991: Expropriation Law
- Law 53/2017: Amendment of Penal Code

The World Bank Policies and Procedures: Compliance with OP/BP 4.01 on Environmental Assessment and OP/BP 4.12 on Involuntary Resettlement. According to OP/BP 4.01, a public consultation with project-affected people and local nongovernmental organizations (NGOs) must be conducted for all projects under Category A and Category B.

The WB Group (WBG) Environmental, Health and Safety (EHS) Guidelines are mandatory and need to be adopted throughout the project duration.

In addition, some international conventions and treaties are relevant to the project and are as follow: The United Nations Framework Convention on Climate Change (UNFCC), Convention on Biological Diversity (CBD), Convention 120 concerning Hygiene in Commerce and Offices, Convention 136 concerning Protection against Hazards of Poisoning Arising from Benzene, and Convention 139 concerning Prevention and Control of Occupational Hazards caused by Carcinogenic Substances and Agents.

#### ES3. Description of the Proposed Project

The routine maintenance works of this project will be undertaken to roads located in the Caza of West Bekaa of the Bekaa Governorate. The total number of the proposed roads to be maintained under this project will be a representative 25% of the total Primary Roads Roads (including International roads/ Highways) in the Caza with an estimated total length of 90,000 m of primary roads in Lot 3.

The routine maintenance is targeting in the first place the primary roads including International roads ranging from one lane in each direction with low Traffic Volume to multiple lanes in each direction with high traffic density known as Highways, within the Caza of West Bekaa and the secondary roads where and when the funds permit. The total primary roads length as per i-RAP road classification in the Caza of West Bekaa is 127km.

One of the road selection criteria is that the selected road should have a good condition taking into consideration that roads or section of the road that needs rehabilitation or reconstruction should be excluded.

The required maintenance activities for the proposed project will cover incidental repair works, pavement repair works, concrete repair works and installation of traffic control devices.

#### ES4. Baseline Environmental and Social Conditions

#### Topography, Geology and Hydrogeology

The Caza of West Bekaa is located in the Governorate of Bekaa and it is about 54.4 km away from the capital of Beirut (IDAL, 2020). The main geological formations within the Caza of West Bekaa belong to the following: Kesrouan Limestone (J4), Bhannes Volcanics or Equivalent (J5), Bikfaya Limestone (J6)-Salima Limestone (J7), Quaternary (Basalts: Bp), Chouf Sandstone (C1), Abey Formation (C2) of the Lower Aptian age, Hammana Formation (C3) of Albian age, Sannine Limestone, of Cenemonain age unit (C4), White marl and marl-limestones (C6) of Senonian and Base of Eocene, Eocene (e2), ncg, Pleistocene (Q) (qta).

The Caza of Bekaa West hosts the Qaraoun Reservoir which is located along Road PRI 062 and close to Road PRI 055, Ammiq Wetland which is located next to Road PRI 055 and the Litani River that crosses Road PRI 062 and its streams cross a secondary road and Road PRI 052. In addition, different water courses are present within the Caza that are just seasonal streams that do not flow during the dry season. These streams cross a secondary road and Road PRI 052. Three springs are identified in the Caza and are Nabaa Ammiq close to Road PRI 055, Ain Aabed close to Road PRI 055 and Nabaa El Khraizat located on Road PRI 055.

#### **Climate and Meteorology**

At Sohmor village the lowest average temperature, was 4°C registered in January and February, while July and August have registered the highest average temperatures of 29°C. In Sohmor, most rain events fall in the winter during the months of February and December. However, the driest months are July and August, with 0 mm of rain. The wind rose indicates that the wind direction with the highest frequency within the village is from the West.

Additional data on climate in the Caza was obtained from the Lebanese Agriculture Research Institute (LARI) from its station in the village of Rachaya Al Fakhar. This data represents the average temperatures and average precipitation of the year 2019. As for the wind data, wind speed and direction data were also obtained from LARI from its nearest station in Hasbaya.

#### Air Quality and Noise

In 2018, a study used the National Air Quality Monitoring Network (AQMN) data of 2014, as well as data from a long-term monitoring campaign, to assess an air quality modelling system. The study simulated air quality over Lebanon and Greater Beirut for key gas pollutants including Nitrogen Dioxide (NO<sub>2</sub>) and Particulate Matter (PM). At the time of the study, the AQMN that was installed and operated by the MoE consisted of five stations, four of which were used in the study, including two urban stations in Beirut. The long-term monitoring campaign was conducted simultaneously by the University of Saint Joseph at an urban site within Beirut City, and at a suburban location outside Beirut. The modelled annual concentration map showed that  $NO_2$  annual concentration at West Bekaa is around 4  $\mu g/m^3$  whereas the annual PM<sub>10</sub> is around 33  $\mu g/m^3$ .

#### Land Use/Land Cover

In West Bekaa Caza, agricultural activities are seen in different villages as the Caza has arable lands. The Governorate of Bekaa is known for its fertile soil and vast agricultural lands. Not only the Caza of West Bekaa has one of best soil qualities in Lebanon, but it is also one of the major agricultural intensive regions in the country. It has important vineyards, vegetable fields, and fruit orchards.

#### **Biological Environment and Ecologically Sensitive Area**

Flora: It comprises oaks and pine trees and different medicinal and edible endemic plants which were identified as a top priority site for conservation. In addition, wild species of Prunus were discovered in the Caza and include Prunus ursina and Prunus amygdalus.

Fauna: The Imperial Eagle and the Syrian Woodpecker are identified. In addition, mammals were also identified in this Caza and include wolves, hyenas, porcupines, squirrels, badgers, and wild cats.

The Caza of West Bekaa includes several Himas including the Kherbet Kanafar near Road PRI 055, Ain Zebdeh close to Road PRI 055, Aitanit on Road PRI 055 and Qaraon Hima located near Road PRI 062. Moreover, the Barouk nature reserve which belongs to the Shouf Biosphere Reserve is also an ecologically significant sight which extends to the Bekaa West region close to Road PRI 052. The district also hosts abundant water resources including the Litani River crossing Road PRI 062, its streams cross a secondary road and Road PRI 052, Qaraoun Lake along Road PRI 062 and Ammiq wetland located next to Road PRI 055. Moreover, the Important Bird Area Ebel El Saqi is located in the governorate of Nabatiyeh near the Caza of West Bekaa, it is the nearest IBA to the West Bekaa Caza, and not close to any of the proposed secondary and primary roads. Different bird species can be observed in this IBA such as the Common Cranes, White Storks, Pallid Harrier, European Honey-buzzard, Egyptian Vulture, Black-headed Bunting and Masked Shrike.

#### **Demographic Profile**

The Caza of West Bekaa has a population of 86,400 of Lebanese inhabitants (including Syrian and Palestinian refugees). Moreover, the unemployment rate in West Bekaa Caza is estimated at 12.3%. The total number of Syrian refugees in the Caza is 57,791. Some of the Syrian refugees reside in residential dwellings/apartments within the Caza. The Caza includes informal settlements for the Syrian refugees that are found near some of the potential roads eligible for maintenance. Furthermore, one fifth of the 53,000 Palestine Refugees from Syria are hosted in the Bekaa Governorate, mostly living outside of the Palestinian camp.

#### **Economic Activities and Infrastructure**

The Governorate of Bekaa is known for its fertile soil and vast agricultural lands. It has important vineyards, vegetable fields, and fruit orchards. Around 60% of agricultural workers perform farming activities in the district. More than 90% of the permanent agricultural land is used to produce olives, raisins, seeds, and stone fruits. Bekaa West also hosts 23 industrial companies. Agro-food and furniture production are the most common economic activities in the district alongside a few of metal and chemical industries. The Caza has also witnessed an increase in the number of dairy and wine factories

The main source of drinking water in West Bekaa is the non-piped water supply with 47.2% connectivity lower than the connectivity at the national level which is 76.9. As for the public electricity network, it was common in the Caza with 99.9% connectivity. Furthermore, 55.3% of dwellings rely on a private electricity source or owning a private generator

#### **Education**

The Caza of West Bekaa has two universities, one public university and one private university. These universities are the Lebanese International University (LIU) in Khiara close to Road PRI 062 and the American University of Science and Technology (AUST) on Road PRI 052. Moreover, the Bekaa Governorate also hosts several schools, including both public and private schools. The illiteracy rate in West Bekaa Caza is 8.3%.

#### **Health Services**

The Caza of West Bekaa includes Hamed Farhat Hospital located next to Road PRI 052, Al Manara Doctors Hospital located on a secondary road, and the West Bekaa Hospital close to Road PRI 062. The health coverage in West Bekaa Caza is lower than the national level for women and men with

respectively 56.2% and 54.9%. The National Social Security Fund is found to be the main source of health coverage in this region

#### **Cultural Heritage**

The Caza of West Bekaa is rich in eco-tourism. The Caza hosts historical sites, natural heritage, religious sites, vineyards, wineries, and famous cities such as Zahle and Ammiq. The dam of the Qaraoun Lake is also a major tourist attraction. In addition, the Caza hosts Roman ruins in Dakoueh close to a secondary road, Roman Shrine Qasr Al Wali in Al Manara close to a secondary road, Roman Palaces Remains and Caves in Bab Maraa on Road PRI 055, Mausoleum of Sheikh Mousafir, and old Cave in Khirbit Kanafar close to Road PRI 055.

#### **Summary of Baseline**

The main sensitive receptors within the West Bekaa Caza include Nabaa Ammiq close to Road PRI 055, Nabaa El Khraizat located on Road PRI 055, and Ain Aabed close to Road PRI 055 and the Litani River that crosses Road PRI 062, its streams cross a secondary road and Road PRI 052, and Qaraoun Reservoir that is located along Road PRI 062 and close to Road PRI 055, and Ammiq wetland that is located next to Road PRI 055. The ecologically sensitive areas comprise the Kherbet Kanafar that is near Road PRI 055, Ain Zebdeh close to Road PRI 055, and Aitanit located on Road PRI 055 and Qaraon Himas near Road PRI 062, the Barouk nature reserve which extends to the Bekaa West region and close to Road PRI 052. In addition, the nearest IBA to the West Bekaa Caza is Ebel El Saqi that is in the governorate of Nabatiyeh, but not close to any of the proposed secondary and primary roads. Moreover, there are many historical sites in this Caza such as the Roman ruins in Dakoueh close to a secondary road, Roman Shrine Qasr Al Wali in Al Manara close to a secondary road Roman Palaces Remains and Caves in Bab Maraa located on Road PRI 055, Mausoleum of Sheikh Mousafir and old Cave in khirbit Kanafar all located near Road PRI 055

# ES5. Summary of Potential Environmental and Social Impacts during Maintenance activities

#### **Summary of Impacts during Maintenance activities**

Receptor	Impact Description	Rating	Mitigation Measure
	Environmen	tal	
Air, nearby communities and workers	Air pollution from emissions of machinery, trucks or open burning activities Potential Impact on: Mausoleum of Sheikh Mousafir and Old Cave in Kherbet Kanafar 300m away from Road PRI 055 Roman Palaces Remains and Caves in Bab Maraa on Road PRI 055 Ain Zebdeh Hima 300m away from Road PRI 055 Aitanit Hima on Road PRI 055 Kherbet Kanafar Hima 30m away from Road PRI 055 Qaraon Hima near Road PRI 062 The American University of Science and Technology on Road PRI 052	N	Prepare and abide by Pollution Prevention Plan that includes: Atmospheric Emissions and Dust Management Provisions Water the ground when extremely windy Mix material in an enclosed space Cover material when transporting Prepare and abide by Emergency Preparedness and Response Plan Specific Measures Near Sensitive Receptors Speed limit for project vehicles and machinery within working areas shall not exceed 20 Km/h Ensure optimal traffic routes.

Receptor	Impact Description	Rating	Mitigation Measure
	Al Manara Hospital located on a secondary road  Hamed Farhat Hospital located 20m away from Road PRI 052  Near densely populated urban areas		Use wet suppression in the dry season, where unpaved roads, the working strip, raw material stockpiles are located <200 m from settlements
Air, nearby communities	Dust pollution from maintenance and excavation activities Potential Impact on: Mausoleum of Sheikh Mousafir and Old Cave in Kherbet Kanafar 300m away from Road PRI 055 Roman Palaces Remains and Caves in Bab Maraa on Road PRI 055 Ain Zebdeh Hima 300m away from Road PRI 055 Aitanit Hima on Road PRI 055 Kherbet Kanafar Hima 30m away from Road PRI 055 Qaraon Hima near Road PRI 062 The American University of Science and Technology on Road PRI 052 Al Manara Hospital located on a secondary road Hamed Farhat Hospital located 20m away from Road PRI 052 Near densely populated urban areas	N	
Nearby communities and workers	Noise pollution a result of transportation or delivery of raw materials, trucks movement, concrete mixing, drilling, construction and operation of heavy vehicle movement such as excavators Potential Impact on: Mausoleum of Sheikh Mousafir and Old Cave in Kherbet Kanafar 300m away from Road PRI 055 Roman Palaces Remains and Caves in Bab Maraa on Road PRI 055 Ain Zebdeh Hima 300m away from Road PRI 055 Aitanit Hima on Road PRI 055 Kherbet Kanafar Hima 30m away from Road PRI 055 Qaraon Hima near Road PRI 062 The American University of Science and Technology on Road PRI 052 Al Manara Hospital located on a secondary road	N	Maintenance of vehicles and machinery Excavation and any other noisy activity only to be conducted during working hours In the case where it is absolutely necessary to conduct some activities outside the normal working hours (i.e. at night), prior approval of the concerned municipality and CDR will be obtained Set traffic speed limits Specific Measures Near Sensitive Receptors Verify drivers' behavior with respect to driving speed Plan vehicle routes to avoid settlements where possible

Receptor	Impact Description	Rating	Mitigation Measure
	Hamed Farhat Hospital located 20m away from Road PRI 052 Near densely populated urban areas		
Biodiversity and sensitive habitats	Disturbance of nearby areas and animal escape through noise and vibrations Potential Impact on: Mausoleum of Sheikh Mousafir and Old Cave in Kherbet Kanafar 300m away from Road PRI 055 Roman Palaces Remains and Caves in Bab Maraa on Road PRI 055 Ain Zebdeh Hima 300m away from Road PRI 055 Aitanit Hima on Road PRI 055 Kherbet Kanafar Hima 30m away from Road PRI 055  Caraon Hima near Road PRI 062 The American University of Science and Technology on Road PRI 052 Al Manara Hospital located on a secondary road Hamed Farhat Hospital located 20m away from Road PRI 052 Near densely populated urban areas	N	
Water resources, soil, nearby communities	Contamination of surface water and pollution of groundwater from improper disposal of wastewater from workers and of wash water coming from cleaning of machines and equipment Potential Impact on: Nabaa Ammiq 400m away from Road PRI 055 Nabaa El Khraizat on Road PRI 055 Ammiq Wetland located next to Road PRI 055 Qaraoun Reservoir located along Road PRI 062 and 600 m away from Road PRI 055 Litani River crossing Road PRI 062 and its streams crossing a secondary road and Road PRI 052 Refer to Annex 3	N	Prepare and abide by Pollution Prevention Plan that includes: Effluent Management Provisions Rainwater run-off Management Provisions Prepare and abide by Emergency Preparedness and Response Plan Specific Measures Near Sensitive Receptors On-site concrete pouring shall be done in a way to avoid leaching to nearby water bodies. Onsite mixing of concrete shall be performed at least 40 meters away from nearby water bodies Prohibit the disposal of excess concrete mix into the environment or near water bodies
Water resources, soil, nearby communities	Water pollution due to accidental spill of oils and chemicals from trucks and from transportation of chemicals and oils Potential Impact on: Nabaa Ammiq 400m away from Road PRI 055	N	Prepare and abide by a Spill Prevention and Management Plan under Pollution Prevention Plan Minimize soil exposure time Minimize the use of chemicals Regular maintenance of vehicles

Receptor	Impact Description	Rating	Mitigation Measure
Water resources	Nabaa El Khraizat on Road PRI 055  Ammiq Wetland located next to Road PRI 055  Qaraoun Reservoir located along Road PRI 062 and 600 m away from Road PRI 055  Litani River crossing Road PRI 062 and its streams crossing a secondary road and Road PRI 052  Refer to Annex 3	N	Prepare and abide by Waste Management Plan and Hazardous Materials Management Plan Prepare and abide by Emergency Preparedness and Response Plan  Specific Measures Near Sensitive Receptors Fuel, oil or hazardous materials required to be temporarily stored onsite shall be stored within secondary containment
Water resources	Improper disposal of cut volume may cause contamination of water bodies in rainy weather Potential Impact on: Nabaa Ammiq 400m away from Road PRI 055, Nabaa El Khraizat on Road PRI 055 Ammiq Wetland located next to Road PRI 055 Qaraoun Reservoir located along Road PRI 062 and 600 m away from Road PRI 062 and its streams crossing Road PRI 062 and Road PRI 052 Refer to Annex 3	N	located further than 100m from a watercourse or water body Fuel and hazardous chemical storage areas shall not be allowed within 30m of a minor watercourse, within 100m of a major watercourse, or where there is the potential for spilled fuel to enter groundwater Keep the area free of litter and garbage and prevent random disposal of waste Specific locations shall be designated for consuming food and snacks away from sensitive receptors.
Water resources, soil, subsoil and land	Contamination of soil and surface water bodies from the improper disposal of solid waste generated from workers and the used materials, construction waste from excavation and drilling activities  Potential Impact on:  Nabaa Ammiq 400 m away from Road PRI 055  Nabaa El Khraizat on Road PRI 055  Ammiq Wetland located next to Road PRI 055  Qaraoun Reservoir located along Road PRI 062 and 600 m away from Road PRI 062 and its streams crossing Road PRI 062 and its streams crossing a secondary road, Road PRI 052  Refer to Annex 3	N	Prepare and abide by Waste Management Plan Reuse or recycle the generated waste whenever possible Prepare and abide by Emergency Preparedness and Response Plan Specific Measures Near Sensitive Receptors Waste bins shall be located at a distance of over 100 m from any natural sensitive area or water bodies and over 500 m from any socioeconomic sensitive area
Energy resources	High consumption rates of electricity, fossil fuel, etc. contributing to overconsumption and depletion of fuel	N	Maintenance of the generators and trucks Light in the site offices shut down during the night Construction workers must be trained and provided with awareness sheets on efficient energy use Machinery and equipment must be turned off when not in use

Receptor	Impact Description	Rating	Mitigation Measure
Water resources	High consumption rates of water for construction related activities	N	Use water in the most efficient way and reduce wastage Regular site inspection to detect water
Water resources, soil, nearby communities	Reduction in overall ground and surface water quality due to improper disposal of construction waste  Potential Impact on:  Nabaa Ammiq 400m away from Road PRI 055  Nabaa El Khraizat on Road PRI 055  Ammiq Wetland located next to Road PRI 055  Qaraoun Reservoir located along Road PRI 062 and 600 m away from Road PRI 055  Litani River crossing Road PRI 062 and its streams crossing a secondary road, Road PRI 052  Refer to Annex 3	N	leakages Whenever possible, use dry-cleaning instead wet cleaning Training and awareness should be raised to workers concerning water usage best practices and water conservation Proper disposal of construction waste
Water resources, soil, subsoil and land	Depletion of natural resources due to the unsustainable extraction of borrowing material (sand, aggregates,)	N	Ensure that the borrow material are extracted from legal sites  Avoid agricultural lands to extract borrowing material
Biodiversity and sensitive habitats	Potential damage of existing flora Potential Impact on: Ain Zebdeh that is 30 m away from Road PRI 055 Aitanit located on Road PRI 055 Kherbet Kanafar 30m away from Road PRI 055 Qaraon Himas near Road PRI 062 Kherbet Kanafar that is 30m away from Road PRI 055	N	Prepare and abide by Pollution Prevention Plan In case of any tree removal, ensure that the contractor will get a permit from the MoA
	Social		
Local workers, socio-economic activities	Creation of job opportunities for local communities	Р	Workers are paid their wages in full and on time
Nearby communities, socio-economic activities	Local garages will benefit from the equipment oil maintenance and residents will benefit from the rent fees of the offices and the equipment parking area.	P	
Shop owners/renters	Small snack shops and coffee stations are expected to benefit from workers buying food and drinks	Р	
Foreign Workers	Temporary potential Labor Influx	N	Priority hiring to qualified local community GRM for local communities (public notice including GRM to be posted at relevant municipalities and on project sign boards)

Receptor	Impact Description	Rating	Mitigation Measure
Shop owners/renters	Economic Activities and its effect on the livelihood of the shop owners	N	Install overpass structures from the road to the shops Maintain a passing corridor within the alignment to grant access to nearby properties Ensure that access to small snack and coffee stations is not blocked by installing wooden boards where necessary Inform the shops' owners ahead of time about maintenance date and coordinate with relevant municipalities Regularly inform road users and local communities in relation to changed traffic conditions or access Proper installation of sign boards in culturally appropriate languages that are clear and understandable to the public Timely completion of the maintenance activities Ensure access to external GRM (public notice including GRM to be posted at relevant municipalities and on project sign boards) Prepare and abide by Traffic Management Plan
Foreign workers influx	Discrimination from the local community against the potential influx of foreign workers	N	Prevent discrimination at the workplace Conduct awareness campaigns for the local community regarding foreign workers influx Inform the local community that worker will sign code of conduct before starting the work GRM for local communities and all relevant stakeholders
Locals and foreign, skilled and unskilled)	Possible unequal wage benefits between local and foreign workers	N	Ensure that all workers (locals and foreign, skilled and unskilled) shall be compensated and are contracted equally as per the scale of market price rates, have equal contractual benefits and working conditions, and have access to internal GRM
Local and foreign children	Possible recruitment of children who are under the legal age as workers on the site, especially in the case of the day laborers	2N	Daily registrations of workers and verification of their age to prevent child labor Abide by the National Labor Law Ensure the contractor is aware of the penalties that Labor Law imposes in the case of child labor Oblige the contractor to strictly abide by the Labor Law through the CDR tender documents that should include prohibition of child labor

Receptor	Impact Description	Rating	Mitigation Measure
Nearby communities, socio-economic activities	Disruption of local community to access services due to maintenance activities and temporal road closures	N	Prepare and abide by Traffic Management Plan  Traffic shall be secured via alternative routes to reach relevant destinations in case the works imply the temporary closure of this road Inform the local community about the location of detours, road blockages or diversions through public announcements and proper diversion signage  Ensure access to external GRM (public notice including GRM to be posted at relevant municipalities and on project sign boards)
Existing infrastructure and nearby communities	Damage of existing infrastructure	N	Regular coordination with relevant municipalities Conducting trial pits Ensure access to external GRM (public notice including GRM to be posted at relevant municipalities and on project sign boards)
Nearby communities	Potential occurrence of gender-based violence and sexual exploitation and abuse incidents and all forms of GBV incidents Potential impact on informal settlements near Roads PRI 052, 055, 062 and secondary roads	N	Draft Codes of Conduct and the guidelines for a GBV and VAC Action Plan Conduct training sessions for workers on Sexual Exploitation and Abuse and/or Sexual Harassment All workers should understand, and sign codes of conduct written in their native language Respond to the reported incidents of sexual abuse exploitation as a matter of priority Regular training on gender-based aspects, internal and external GRM that includes an anonymous channel for protection of complainants' identity and confidentiality Availability of a GRM with multiple channels to initiate a GBV complaint, which ensures confidential reporting with safe and ethical documenting of GBV cases, including Sexual Exploitation and Abuse and Sexual Harassment.  GRM will be sensitive to complaints related to SEA/SH grievances and ensure implementation of the necessary referral pathways Ensure that there is a survivor centric approach for SEA/SH complaints and trained personnel handling these calls
Nearby communities	Slight increase in traffic due to the transport of construction materials or due to the material that may fall	N	Prepare and abide by <b>Traffic Management</b> Plan

Receptor	Impact Description	Rating	Mitigation Measure
	Traffic congestion in the town due to temporal road closure Potential Impact on: Near densely populated urban areas Mausoleum of Sheikh Mousafir and Old Cave in Kherbet Kanafar 300m away from Road PRI 055 Roman Palaces Remains and Caves in Bab Maraa on Road PRI 055 Ain Zebdeh Hima 300m away from Road PRI 055 Aitanit Hima located on Road PRI 055 Kherbet Kanafar Hima 30m away from Road PRI 055 Qaraon Hima near Road PRI 062 The American University of Science and Technology on Road PRI 052 Al Manara Hospital located on a secondary road Hamed Farhat Hospital located 20m away from Road PRI 052		Ensure traffic is not blocked during transportation Inform residents and place signs near the working areas in culturally appropriate languages and written in clear and understandable manner Ensure communities have access to GRM Cover transported material Abide by traffic regulations  Operate well maintained vehicles
Nearby communities, socio-economic activities	Material falling from vehicles during transport may cause traffic accidents or congestion Potential Impact on: Mausoleum of Sheikh Mousafir and Old Cave in Kherbet Kanafar 300m away from Road PRI 055 Roman Palaces Remains and Caves in Bab Maraa on Road PRI 055 Ain Zebdeh Hima300m away from Road PRI 055 Aitanit Hima located on Road PRI 055 Kherbet Kanafar Hima 30m away from Road PRI 055 Qaraon Hima near Road PRI 062 The American University of Science and Technology on Road PRI 052 Al Manara Hospital located on a secondary road Hamed Farhat Hospital located 20m away from Road PRI 052	N	
	Health and Sa	fety	
Workers	Accident and injuries to workers and public because of maintenance activities	2N	Develop a site-specific Public Health and Safety Plan and Occupational Health and
Nearby communities	Dust generation and noise may cause health related problems for workers and disturbance to residents	N	Safety

Receptor	Impact Description	Rating	Mitigation Measure
	Potential Impact on:		
	The American University of Science and Technology on Road PRI 052		
	Al Manara Hospital located on a secondary road		
	Hamed Farhat Hospital located 20m away from Road PRI 052		

#### ES6. Environmental and Social Management and Monitoring Plans

Continuous monitoring during the implementation of the maintenance activities will be required to ensure the effectiveness of the proposed mitigation measures. Monitoring shall include:

- Observe dust dispersion and measure total suspended particles, PM10, PM 2.5, SOx, NOx and CO when a significant amount of air pollutants are generated
- Check for leakages in the connections between the porta cabin toilets and the existing network or polyethylene tank
- Check the discharge endpoint of the pumped wastewater from the polyethylene tank
- Ensure an active solid waste management plan
- Ensure active spill prevention and management plan
- Inspect the quantities and types of the used fuel and oils
- Inspect water quantities
- Monitor the different drilling and construction activities
- Ensure active spill and accident prevention plan
- Check the infrastructure locations and that excavation works do not interfere with it
- Ensure Site Observation
- Check traffic conditions during transportation of materials
- · Ensure traffic is not blocked
- Ensure traffic is relocated properly
- Ensure all safety precautions are abided by
- Ensure the proportion of Lebanese vs Syrian workers
- Check Worker's age
- Check GRM log
- Ensure that all workers are committed to prevent and report sexual abuse and exploitation incidents
- Ensure signs are in place before works begin
- Ensure that all workers are wearing their PPEs
- Record injuries and accidents within the workers
- Ensure the installation of pedestrian and vehicular passages near residential areas
- Ensure road diversion and construction attention signs are in place before works begin
- · Record injuries and accidents
- Ensure the development of a site-specific Occupational and Public Health and Safety Plan, and that the best practices are applied

#### ES7. Consultation, Disclosure, and GRM

The purpose of conducting public consultation is to inform the stakeholders and the local NGOs about the proposed project and the routine maintenance activities that will be executed in West Bekaa Caza and to consider their concerns and feedback. Due to the Covid-19 situation in Lebanon at the moment and high level of community transmission, public consultation will be held virtually on Friday, 4 February 2022 using Zoom Application. In addition to the unions and municipalities, local and international NGOs were invited to the public hearing but did not attend the session. A total of 15 participants attended the session of which one was a woman. The proceedings which describe in detail the raised concerns and complaints by the participants and how all have been addressed are presented in this ESMP.

In addition, a formal grievance readiness mechanism (GRM) will be implemented during maintenance activities. The purpose of a GRM is to ensure that all feedback and complaints received from stakeholders, customers, employees, contractor staff and the public in general are documented, considered and addressed in an acceptable and timely manner. It is important to note that this mechanism will be shared with the participants and two mechanisms are used for filing a grievance, one for the surrounding communities and one for the workers. Moreover, GRM will be disseminated to the affected municipalities prior to road routine maintenance works. The GRM will also be responsible for tracking and resolving worker grievances and maintaining records about grievances/complaints received, recommendations and resolutions made and notice of resolution of grievance to the complainant. In addition, the GRM will be sensitive to complaints related to SEA/SH grievances and ensure the implementation of the necessary referral pathways. The online GRM form that is designed for the REP at the CDR level can be used in the meantime.

#### 1. INTRODUCTION

#### 1.1 **Project Background**

The Council for Development and Reconstruction (CDR) acting as an executing agency on behalf of the Lebanese Council of Ministers (CoM) awarded a contract to Associated Consulting Engineers (ACE), hereinafter the Consultant, to prepare an Environmental and Social Management Plan (ESMP) for roads routine maintenance for primary roads (including International Roads/ Highways) in West Bekaa (Lot 3) under Roads and Employment Project (REP) - Road Routine Maintenance & Rehabilitation of Remaining Roads Project. This project is funded by the World Bank (WB). See more about the Project in Section 3.

The Roads and Employment Project covers classified roads<sup>1</sup> in 25 Cazas<sup>2</sup> throughout Lebanon with an expected total length of 835 km and grouped in six (6) lots. The project will be implemented over a period of five years and was extended one additional year. The Project's main objectives are to enhance the transport connectivity along selected paved road sections, to create short-term job opportunities for the Lebanese and Syrian communities and to support farmers engaged in crop and livestock production.

This report represents the Environmental and Social Management Plan (ESMP) for Roads Routine Maintenance activities in West Bekaa Caza (Lot 3) in line with WB safeguard Operational Policies, guidelines and national legislation. Noting that the Project was signed before October 2018, date of effectiveness of the Environmental and Social Framework (ESF). It is worth mentioning that some roads under the REP are already under rehabilitation and that the roads under this ESMP are new roads eligible for maintenance.

#### 1.2 **Project Rationale**

Lebanon has a total of around 21,705 km of roads including international, primary and secondary roads (World Bank, 2017) along with a highway network linking the country with Syria (WFP, 2016). Despite this large road network coverage, a significant percentage of these roads is in poor condition. This situation hinders local and economic development mainly in rural and lagging regions, where the condition of the main network is worse than the national average. Moreover, this state has been aggravated by the influx of Syrian refugees which has significantly increased traffic and the utilization of the road network (CDR, 2018). As such, the proposed project aims to improve the efficiency of road sector expenditures through the prioritization of road works and the improvement of road asset management techniques (CDR, 2018).

The objectives of Component 1 of this assignment, which is Roads Rehabilitation and Maintenance are to (1) Carry out a program of activities to rehabilitate, upgrade and maintain selected roads, including road safety and spot improvements ("Sub-projects") and (2) Provide technical assistance for the design, procurement and supervision of said Sub-projects and for preparation of Safeguards Instruments for the Project. This ESMP will only cover the planned routine maintenance works for classified primary roads (including International roads/ Highways) in West Bekaa Caza.

classifies the roads in Lebanon as primary, secondary or tertiary.

**21**|Page

<sup>&</sup>lt;sup>1</sup>Classified roads are based on the official Ministry of Public Works road classification which

Lebanon is divided administratively into three levels: Governorates (محافظات), cazas or districts (القضية), and municipalities (ملحيات). There are eight governorates, 26 districts, and 1,029 municipalities in the country (as of the 2016 municipal elections).

# 1.3 Report Objectives

This ESMP has the following objectives:

- Describe all activities of the project;
- Identify relevant environmental and social national, international and WB policies and regulations;
- Conduct public consultation to identify public concerns regarding the project and to feed into project design to the extent possible;
- Describe baseline environmental and socio-economic conditions within the study area;
- Identify the significant positive and negative environmental and social impacts associated with the implementation of the proposed project;
- Propose mitigation / enhancement measures for the identified impact whenever possible;
- Facilitate informed decision making, including setting the environmental terms and conditions for implementing the proposed project;
- Develop a plan to monitor the identified impacts and their associated mitigation measures;
- Develop an institutional setup along with capacity building requirements.
- Develop a Grievance Redress Mechanism (GRM) for the Project.

# 1.4 Methodology

This ESMP of the Road Routine Maintenance & Rehabilitation of Remaining Roads Project in West Bekaa Caza (Lot 3) was prepared to cover Roads Routine Maintenance of Component 1 "Roads Rehabilitation and Maintenance" during maintenance and to assess the likely environmental and social consequences of these activities and identify mitigation/enhancement measures. As such, the task was initiated by conducting literature review in order to define the current environmental and social conditions, along with relevant local and WB legislations, guidelines, and standards. In addition, the environmental team communicated closely with the technical team in order to obtain the necessary information the proposed maintenance activities, thus describing the proposed project in a thorough manner. In terms of the assessment, negative and positive impacts were identified and mitigation measures were proposed to address the negative ones. As such, an ESMP was developed and included a monitoring plan, which is needed to ensure compliance of the project with environmental and social conditions and regulations.

Based on the current institutional setup of the Roads and Employment Project, the institutional setup and the requirements for capacity development was described to ensure that project implementers have sufficient technical and human resources available to effectively undertake the environmental and social management and monitoring tasks. As for the participation of the public and concerned entities, this was done through conducting public consultation to which stakeholders and local community were invited to participate. Consultation was held on February 10, 2022 virtually and results are included in this report.

# 2. POLICY, LEGAL & ADMINISTRATIVE FRAMEWORK

# 2.1 National Environmental and Social Legal Framework

The maintenance works of roads involve a variety of activities that need to abide by national legislations. Table 2-1 describes a legal framework governing the routine maintenance activities for West Bekaa Caza that is part of Lot 3.

Table 2-1: National Legal Framework related to Project

Law / Decree / Decision	Relevant Provisions
	Labor
Labor Law/1946 - The Lebanese Labor	The Labor Law covers the industrial accident prevention and
Code	compensation. It regulates the minimum wage, the minimum age of
	employment based on their ages and the workplaces, resting periods and
	vacations for adolescent workers. It also sets the working hours, and the
	penal code regulation of strikes and lock out in essential employments
Law No. 335/2001 - Pursuant to	This ratified convention addresses the minimum age of employment
International Labor Organization (ILO)	
Convention No 128	
Law No. 400/2002 - Pursuant to the ILO	Elimination of the worst form of child labor
Convention No 138	
Decree 8987/2012 - Prohibition of	This Decree restricts the employment of minors under the age of 18 in
employment of minors under the age of 18	activities and works that can be harmful to their health, morals and that
in work that may harm their health, safety	can limit their education
or morals	This Doeses sets the minimum wags of the cost of living all accounts
Decree 9129/2022 - Cost of living	This Decree sets the minimum wage of the cost of living allowance for
allowance for employees and workers  Decision 29/1/2018 - Businesses,	employees and workers subject to the Labor Law  Restricts significant number of jobs to Lebanese only and allows Syrians
professions, trades, and jobs that should	to occupy jobs that are not restricted to Lebanese especially in the
be restricted to Lebanese only	construction sector
be restricted to Lebanese Only	Environment
Decree 2761/1933 - The prohibition of	States the characteristics of channels and reservoirs where wastewater is
wastewater discharge into water streams	discharged. In addition to the prohibition of its discharged into natural
wastewater disentinge into water streams	environment
Decree 8735/1974 - Conservation of Public	Solid waste management including collection and disposal is under the
Hygiene	control of the municipality. It restricts dumping of wastes in public or
76 -	private lands adjacent to roads and residential districts
Law 558/1996 - Protection of forests	Classifies protected forests and defines the prohibited activities and
	works into the mentioned forests. It also contains offences and penalties.
MoE Decision 52/1/1996 -Requirements to	Allowable noise level according to type of areas and the permissible
protect air, water, and soil pollution	duration of exposure
MoE Decision 16/1/2022 Emissions	Sets limits for air emissions and specify the parameters that need be
Limits Values for Air Emissions	measured according to the sector and the facilities
Law 444/2002 - Framework Law for	Protect the national environment against all forms of degradation, air
Environmental Protection	and water and soil pollution, and the promotion of sustainable use of
	natural resources and conservation of biodiversity
Decree 8803/2002 and its amendments -	Ensures the provision of construction material and the disposal of
Organizes the activity of quarries and	construction waste comply with the decree
crushers, licensing procedures, as well as	
the operation, management and	
rehabilitation of quarries.	
Law 77/2018 - Water Law	Tackles protection of water resources from pollution and management and monitoring of public wastewater treatment facilities
Law 78/2018 - Air Quality Law	The investment in any facility or establishment that emanate foul or toxic
2,222 2000, 200	odors should abide by the different environmental conditions issued by a
	decision from MoE
Law 80/2018 - Integrated Solid Waste	Covers the management of non-hazardous and hazardous waste, and
Management	responsibilities and penalties related to violations of waste management
	laws
ı	

Law / Decree / Decision	Relevant Provisions		
Health and Safety			
Decree 11802/2008 - Occupational prevention, safety, and health in all enterprises subject to the Code of Labor	Provides the general regulations for the prevention of occupational hazards and accidents, and the promotion of health and safety in all industrial establishments subject to the Labor Law. These cover prevention and safety, occupational health, the safe use of chemicals at work, as well as occupational noise standards		
	Cultural and Municipal		
Law 166/1933 - Antiquity Law amended by law 37/2008	This law defines heritage and antiquity, identifies its ownership, states legislation for excavation and judicial procedures due to violation		
Decree-Law 118/1977 - Municipal Act	Defining the responsibilities of municipalities		
Law 37/2008 - Cultural Policy Law	Any archaeological artefact located in Lebanon and deemed to be of historical, artistic, architectural or anthropological significance by the Ministry of Culture must be protected		
Traffic			
Law 243/2012 - New Traffic Law	Provide general driving rules and defines the penalties upon violation of the law		
General			
Legislative Decree 340/1943 - Penal Code	The law defines the type of crimes such as rape; lewd acts by threat, violence, or against minors; and other similar crimes. It also states punishments and legality of penalties		
Law 58/1991 - Expropriation Law	States general and specific provisions for land acquisition. Also is includes improvement tax resulting from the implementation of public works.  Despite that no expropriation activities will be done; this law is added because OP 4.12 was triggered by the project		
Law 53/2017 - Amendment of Penal Code	Under sexual violence Article 522 of the Penal Code exonerated a perpetrator of kidnapping and adultery who married his victim. This was repealed in this law		

In terms of the national legal requirements for maintenance, Lebanon uses the American Association of State Highway and Transportation Officials (AASHTO) 4<sup>th</sup> edition "Maintenance Manual for Roadways and Bridges" of 2007.

Numerous governmental public institutions will be involved in the different stages of the ESMP of the REP. These include:

- Council for Development & Reconstruction
- Ministry of Public Works and Transportation
- Ministry of Environment
- Ministry of Agriculture
- Ministry of Labor
- Ministry of Interior and Municipalities / Municipalities
- Ministry of Culture

#### 2.2 Word Bank Policies

The WB policies that are applicable to this project are represented in Table 2-2. Furthermore, additional information will be provided for each World Bank policy.

Table 2-2: World Bank Policies

WB Policies	Description
Safeguards Policies	Compliance with OP/BP 4.01 on Environmental Assessment and OP/BP 4.12 on Involuntary Resettlement
Access to Information	The WB allows access to any information in its possession that is not on a list of exceptions

WB Policies	Description
Consultation and Disclosure Policy	According to OP/BP 4.01, a public consultation with project-affected people and local nongovernmental organizations (NGOs) must be conducted for all projects under Category A and Category B
Guidelines and Manuals	The WB Group (WBG) Environmental, Health and Safety (EHS) Guidelines are mandatory and need to be adopted throughout the project duration. In addition, the WB has developed guidelines and manuals that need to be adopted during the ESMP implementation phase of the project

#### 2.3 International Treaties and Conventions

Table 2-3 presents the international conventions that Lebanon is a signatory to whose provisions may be relevant to the project.

Table 2-3: Relevant International Treaties and Conventions

Convention	Ratification
United Nations Framework Convention on Climate Change	Ratified through Law No. 359 (1994)
(UNFCCC) – 1992	
Convention on Biological Diversity (CBD) – 1992	Ratified through Law No. 360 (1/8/1994)
Convention 120 concerning Hygiene in Commerce and	Ratified by Lebanon in 1977
Offices	
Convention 136 concerning Protection against Hazards of	Ratified by Lebanon in 2000
Poisoning Arising from Benzene	
Convention 139 concerning Prevention and Control of	Ratified by Lebanon in 2000
Occupational Hazards caused by Carcinogenic Substances	
and Agents	

# 2.4 Environmental Health and Safety (EHS) Guidelines of the WB

Table 2-4 showed the EHS guidelines of the WB as well as the national regulations that must be abided by for wastewater and ambient water quality, air emissions and ambient air quality and noise management.

Table 2-4: WBG EHS Guidelines and National Regulations

General EHS Guidelines	National Regulations	
World Health Organization (WHO) Guidelines for	National Ambient Air Quality Standards of MoE Decision	
Ambient Air Quality of 2005	52/1/1996	
WHO Noise Level Guidelines	Noise Standards as per MoE Decision 52/1/1996	

# 3. DESCRIPTION OF THE PROPOSED PROJECT

#### 3.1 Location

The routine maintenance works of this project will be undertaken to roads located in the Caza of West Bekaa of the Bekaa Governorate. The total number of the proposed roads to be maintained under this project will be a representative 25% of the total Primary Roads including International roads ranging from one lane in each direction with low traffic volume to multiple lanes in each direction with high traffic density known as Highways, in the Caza with an estimated total length of 90,000 m of primary roads in Lot 3

The routine maintenance is targeting in the first place the primary roads (including International Roads/ Highways) within the Caza of West Bekaa, and the secondary roads where and when the funds permit. The total primary roads length as per i-RAP road classification in the Caza of West Bekaa is 127 Km (Table 3-1).

Caza West Bekaa			
Road Code	i-RAP Classification	Length (km)	
PRI 055	Primary Road	41.3	
PRI 062	Primary Road	55.4	
PRI 062A	Primary Road	4.1	
PRI 052	Primary Road	20	
INT 005	International	2.5	

Table 3-1: Primary Roads in West Bekaa Caza

The map below (Figure 3-1) shows the primary (including International Roads/ Highways) and secondary roads eligible for maintenance in the Caza of West Bekaa.

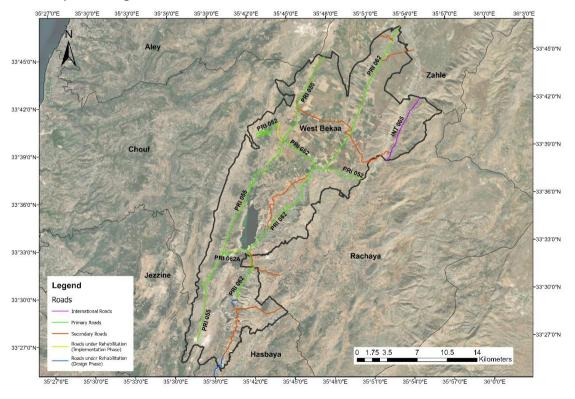


Figure 3-1: Primary and Secondary Roads Eligible for Maintenance in West Bekaa Caza

The following criteria are proposed for the selection of representative roads:

- 1) Road Category: The selected road(s) should be classified as primary roads (including International Roads/ Highways)
- 2) Road Design Characteristics: The existing road design characteristics, horizontal and vertical alignments, cross-section(s), shall comply with the characteristics of primary road as specified in the international design standard.
- 3) Road Usage: The selected road(s) should be of high traffic volume compared to other roads and ensure the connection with the main secondary roads and popular areas.
- 4) Road Overall Condition: The selected road should have a good condition taking into consideration that roads or section of the road that needs rehabilitation or reconstruction should be excluded
- 5) Total Length: the total length of the selected representative roads shall be not less than 25% of the total length of the primary roads.

## 3.2 Project Activities

In order to identify the required maintenance and repair works for this project, a site inspection will be conducted by an experienced highway engineer who will visually inspect various roads characteristics and features including surface condition, shoulders, roadside drainage and protection works, road signage and road safety elements. Moreover, a reconnaissance of the selected 25% of the total primary roads must be executed.

The required maintenance activities for the proposed project will cover Incidental Repair Works, Pavement Repair Works, Concrete Repair Works and installation of Traffic control devices, all their components are described in the following sections.

#### 3.2.1 Incidental Repair Works

Incidental repair works will include the following:

- Clearing and grubbing comprising the removal of all vegetation, surface debris and scattered stones and rocks within the limits of working area.
- Repairing of damaged manhole covers completed as specified and to the Engineer's satisfaction.
- Cleaning of waterways, hydraulic structures, drainage pipes, and box culverts.
- Removing damaged Galvanized Steel Guardrail and replace by new one as specified and shown on drawings.
- Repairing of Masonry wall.

#### 3.2.2 Pavement Repair Works

The repair works that will be undertaken for the pavement will be as follows:

- Shallow Patching works: surface patch including milling and re-instating wearing asphalt course (5cm) and a full asphalt removal and repair with maintaining base course layer and applying one layer asphalt binder course (5 cm) and one layer asphalt wearing course of (5cm) as specified and shown on drawings.
- Deep Patching works including excavation, base course (30cm), asphalt binder course (one layer 5cm) and asphalt wearing courses (one layer 5cm).
- Crack sealing.
- Milling & overlay for sunken but stable trench width less than 1m.

• Removal and reinstatement of damaged trench. Width less than 1m.

#### 3.2.3 Concrete Repair Works

The maintenance and repair works to be implemented for the concrete are represented as follows:

- Cast in situ Reinforced concrete, Class 250/20 (B25) for repair box culverts, headwalls and wingwalls, concrete channels, safety barriers and retaining walls (all types and shapes).
- Plain concrete patching for deteriorated concrete in culverts, channels, walls and safety barriers.
- Cast in situ Reinforced concrete, Class 250/20 (B25) for cover channel.

#### 3.2.4 Traffic Control Devices

The installation of traffic control devices will cover the following activities:

- Thermoplastic reflectorized road paint lines width 20 cm (Thickness 3 mm) including surface preparation and removal of existing paint lines (where needed).
- Thermoplastic reflectorized special road marking including speed limit marking (Thickness 3 mm).
- Cats eye Pavement Studs as specified and to the Engineer satisfaction (3-cluster type).
- Bituminous speed humps completed all as specified and shown on drawings and to the Engineer's satisfaction.
- Rumble strips (TPR materials) completed all as specified and shown on drawings and to the Engineer's satisfaction.
- Delineators and Makers Posts Type J4.
- Small Signs (not exceeding 1 m<sup>2</sup> area).
- Temporary Signing and Channelizing Devices for Protection of Traffic:
  - Barricade with flashers type k5c.
  - Rectangular sign type KCI.
  - Sign, size greater than or equal to one square meter including posts, supports, foundations and all related works, type K2.
- Temporary Channelizing Devices:
  - Plastic Barrier, 145 cm long and 40 cm wide, type K16.
  - Removable single face concrete safety barrier, 200 cm long and 38 cm wide.
  - Removable double face concrete safety barrier, 200 cm long and 60 cm wide.

# 3.3 Material and Equipment

Typical equipment used for routine maintenance activities will be used for the maintenance of roads in West Bekaa Caza, including but not limited to:

- Steel-wheeled Rollers
- Asphalt Distributor or paver
- Concrete mixing trucks
- Dumper Trucks oTrucks
- Excavators
- Loaders
- Asphalt Milling Machines

- Thermoplastic Road Marking Machines
- Liquid Asphalt Spraying Tanks
- Guardrail Post Driving Machines
- Asphalt Cutters

As for the main material needed for the routine maintenance activities, this include but not limited to:

- Aggregates (fine and coarse)
- Asphalt mix
- Liquid Asphalt
- Concrete mix
- Water
- Fuel
- Thermoplastic Paint Material
- Steel Guardrails
- Stones (for stone pitching)
- Reinforcing Steels
- Manhole Covers
- Rubber Bitumen
- Cat Eyes
- Delineators
- Traffic Signals

# 3.4 Site Construction Staffing and Facilities

The total number of workers for the roads routine maintenance activities project shall be based on the total volume of each activity as per the bill of quantities of the tender documents, as well as the independent assessment of the awarded contractor subject to the project duration and the planner's effort to produce a relevant program of work to cover all project activities. Accordingly, all maintenance activities will need the involvement of a certain number of workers ranging from unskilled labors to equipment drivers to foremen/engineers. Thus, the number of workers will be determined for each project activity. An estimated number of 6 workers (on average) will be designated for each maintenance activity (4 for application and 2 for safety). Furthermore, the project site will not include any facilities to be installed on-site. The usage of material and equipment for this project will be limited only for the duration of maintenance works.

# 4. DESCRIPTION OF THE ENVIRONMENT AND SOCIAL CONTEXT

To properly assess the potential impacts of the road routine maintenance activities, an environmental and socioeconomic baseline needs to be developed. The baseline will also play a prominent role in developing and implementing mitigation and monitoring plans. This section presents a description of the baseline information. The description of the baseline conditions was based on literature review within West Bekaa Caza and is divided into three sections covering the physical, biological and socioeconomic environment.

## 4.1 Physical Environment

#### 4.1.1 Topography

The Caza of Bekaa West is located in the Governorate of Bekaa and it is about 54.4 km away from the capital of Beirut (IDAL, 2020). The topographic map representing this Caza is provided in Annex 1.

#### 4.1.2 Geology

The geological formations within the Caza of West Bekaa are presented in Annex 2. Based on the geological map, the main geological formation within the study belong to the following:

- Kesrouan Limestone (J4): Crystalline, grey with brownish tint in colour, highly fissured dolomitic LIMESTONE with white veins of quartz. Variable grain size from fine to coarse depending on the degree of diagenesis. Chemically deposited. Saccaroidal texture. High content of algae showing drop-like patches on fracture surfaces. Some silicified corals.
- Bhannes Volcanics or Equivalent (J5): Volcanics: Black BASALT or pillow lava, not vesicular.
   Equivalent: Bluish clastic LIMESTONE, weathers to creamish, usually intercalated with soft bluish shale (0.5 to > 1 m thick).
- Bikfaya Limestone (J6)-Salima Limestone (J7): these formations belongs to the Jurassic geological period. It is a very variable sequence of brown-yellow ferruginous oolitic limestones, often burrowed and cross bedded, that alternate with brown marls. The unit is mainly fairly thin bedded (although some massive units occur, especially at the top) and a relatively recessive topography occurs. Thickness varies from zero-few meters to 150 m.
- Quaternary (Basalts: Bp): Volcanics: Black BASALT or pillow lava, not vesicular
- Chouf Sandstone (C1): this formation belongs to the Cretaceous period. It is an often
  ferruginous brown to white sandstone with associated clays, shales and lignites. Some of the
  darker layers contain woody or coaly fragments, often with pyrite, marcasite and amber.
  Locally, the Chouf Sandstone contains basaltic volcanics and reddish clayey beds which appear
  to be weathered volcanic tuffs. The Chouf Sandstone is very variable in thickness, ranging from
  a few metres to 300 m thick and in places showing rapid lateral changes.
- Abey Formation (C2) of the Lower Aptian age: this formation belongs to the Cretaceous period. It consists of a mixture of clay, sand and calcareous material in varying proportions forming clay, sandy clay, marl, marly limestone etc. The calcareous material may be slightly to moderately indurated. Where marl prevails its fresh colour is bluish, weathering to creamish brown. The entire Abey Formation is around 125 m thick at the type section.
- Hammana Formation (C3) of Albian age: Green MARL (containing glauconite) intercalated with thick layers of marly LIMESTONE forming cliffs 3 - 4 m in height. Thin sand layers in the lower part of the formation may be present. Its thickness is 150 m.

- Sannine Limestone, of Cenemonain age unit (C4); this unit is divided into three subunits namely:
- Dolomitic Limestone (C4a): this formation is characterized by geodes of different sizes filled or voided and a thickness of about 300 meter. Within this unit Ammonites and fish fossils were found.
- Bluish marl and shale (C4b): this formation contains crystals of quartz, chert nodules and bands form. The thickness of this unit is in the range of 80-100 meter
- Limestone and dolomitic limestone (C4c): The Limestone of this unit is highly karstifie. The color of this formation is white to brown and its thickness is about 300 meter.
- White marl and marl-limestones (C6) of Senonian and Base of Eocene: Cretaceous and lower Tertiary sediments indistinguishable lithologically; stiff bluish plastic Marl with glauconite, interbedded with chalky marly Limestone and nodules of black chert. This formation has a thickness that ranges from 400 m to 150 m and is rich in foraminifera fossils.
- Eocene (e2): This rock formation is widespread in South Lebanon. It is composed of marly and chalky limestone with a thickness in the range of 4500 m–550 m. With a thick succession, it has a good potential to store groundwater.
- ncg: coarse torrential pudding.
- Pleistocene (Q) (qta): Belongs to the quaternary geological unit. It is composed of loose Eolian
  and cemented sands. Residual soil including Terra Rosa are also found in this formation. In
  addition, this geological unit is composed of loose alluvium, unconsolidated soil and
  sediments.

#### 4.1.3 Hydrogeology

The Caza of Bekaa West hosts the Qaraoun Reservoir is located along Road PRI 062 and is 600m away from Road PRI 055, Ammiq Wetland located next to Road PRI 055 and the Litani River that crosses Road PRI 062 and is the longest and most abundant river in Lebanon, its streams also cross a secondary road and Road PRI 052. The banks of this river have been used for many hydraulic, agriculture, and electric projects and to provide potable water for several cazas (NNA, 2016). In addition, different water courses are present within the Caza that are just seasonal streams that do not flow during the dry season. These streams crossa secondary road and Road PRI 052. Three springs are identified in the Caza and are Nabaa Ammiq that is 400m away from Road PRI 055, Ain Aabed 1600 m away from Road PRI 055 and Nabaa El Khraizat also on Road PRI 055. A map showing the major rivers and streams along with the springs in West Bekaa Caza is presented in Annex 3.

#### 4.1.4 Climate and Meteorology

Figure 1 of Annex 4 presents the averages temperatures and precipitation registered at Sohmor village during each month of the last 30 years. It shows that the lowest average temperature, which was 4°C was registered in January and February, while July and August have registered the highest average temperatures of 29°C. In Sohmor, most rain events fall in the winter during the months of February and December (101 mm of precipitations). However, the driest month is July and August, with 0 mm of rain (Meteoblue website, 2022).

Figure 2 of Annex 4 shows the wind rose for Sohmor representing how annual wind speed and direction are distributed. The wind rose indicates that the wind direction with the highest frequency within the village is from the West SW with a speed of greater than 5 km/h occurring most of the times (799 h/year) (Meteoblue website, 2022).

Additional data on climate in the Caza was obtained from the Lebanese Agriculture Research Institute (LARI) from its station in the village of Rachaya Al Fakhar that islocated at the altitude 564 meters a.sl. This data represents the average temperatures and average precipitation of the year 2019 (Annex 4, Figure 3).

As for the wind data, wind speed and direction data were also obtained from LARI from its nearest station in Hasbaya. Annex 4 – Table 1 represents the average monthly and annual wind speed and direction for the year of 2019.

#### 4.1.5 Air Quality

In 2018, a study (Abdallah et al., 2018) used the National Air Quality Monitoring Network (AQMN) data of 2014, as well as data from a long-term monitoring campaign, to assess an air quality modelling system. The study simulated air quality over Lebanon and Greater Beirut for key gas pollutants including Nitrogen Dioxide (NO<sub>2</sub>) and Particulate Matter (PM). At the time of the study, the AQMN that was installed and operated by the MoE consisted of five stations, four of which were used in the study, including two urban stations in Beirut (one at the Beirut Pine Forest and the other at the Lebanese University campus in Hadath). The long-term monitoring campaign was conducted simultaneously by the University of Saint Joseph at an urban site within Beirut City at the Beirut Pine Forest, and at a suburban location outside Beirut namely the university campus in Mansourieh. The results for Lebanon simulation for NO<sub>2</sub> and PM<sub>10</sub> are shown in Annex 5. The modelled annual concentration map showed that NO<sub>2</sub> annual concentration at West Bekaa Caza is around 4  $\mu$ g/m³ (below the WHO recommended value of 40  $\mu$ g/m³ limit) whereas the annual PM<sub>10</sub> is around 33  $\mu$ g/m³ (above the WHO recommended value of 20  $\mu$ g/m³ limit) (Abdallah et al., 2018).

#### 4.1.6 Land Use/Land Cover

In Bekaa West Caza, agricultural activities are seen in different villages as the Caza has arable lands. The Governorate of Bekaa is known for its fertile soil and vast agricultural lands. Not only the Caza of Bekaa West has one in qualities soil best soil qualities in Lebanon, but it is also one of the major agricultural intensive regions in the country. It has important vineyards, vegetable fields and fruit orchards. More than 90% of the permanent agricultural land is used to produce olives, raisins, seeds and stone fruits (IDAL, 2017). Annex 6 represents the Land Use/Land Cover (LU/LC) map of West Bekaa Caza where agriculture areas dominate with a presence of a nonproductive natural terrain with little or no vegetation.

# 4.2 Biological Environment

#### 4.2.1 Flora

The West Bekaa Caza comprises of several Himas including Kherbet Kanafar 30m away from Road PRI 055, Ain Zebdeh 300m away from Road PRI 055, Aitanit located on Road PRI 055 and Qaraon Hima near Road PRI 062, the Barouk nature reserve that is 2000m away from Road PRI 052 which is also an ecologically significant sight extending to the Bekaa West region, the Litani River crossing Road PRI 062 and its streams crossing a secondary road and Road PRI 052, Qaraoun Reservoir located along Road PRI 062, and 600m away from road PRI 055, and Ammiq wetland located next to Road PRI 055. These sites comprise oaks and pines trees and different medicinal and edible endemic plants which were identified as a top priority site for conservation (AMNC/SPNL, 2022). In addition, wild species of *Prunus* were discovered in the Caza and include *Prunus ursina* and *Prunus amygdalus* (Chalak, L. et al., 2013).

#### 4.2.2 Fauna

The different Himas and water bodies in the West Bekaa Caza became a resting and breeding hotspots for the Imperial Eagle, the Lesser Spotted Eagle and the Syrian Woodpecker that are in a high number and are considered threatened and endangered birds. In addition, mammals were also identified in this Caza and include wolves (*Canis Lupus pallipes*), hyenas (*Hyaena hyaena syriaca*), porcupines (*Hystricidae*), squirrels (*Sciuridae*), badgers (*Meles meles*) and wild cats (*Felis sylvestris tristrami*) (AMNC/SPNL, 2022).

#### 4.2.3 Ecologically Sensitive Areas

The Caza of West Bekaa includes several Himas including the Kherbet Kanafar that is 30m away from Road PRI 055, Ain Zebdeh that is 300m away from Road PRI 055, and Aitanit located on Road PRI 055 and Qaraon Hima near Road PRI 062 (AMNC/SPNL, 2022). Moreover, the Barouk nature reserve which belongs to the Shouf Biosphere Reserve is also an ecologically significant sight which extends to the Bekaa West region (2000m away from PRI 052). The district also hosts abundant water resources including the country's largest dam and wetland: the Litani River that crosses Road PRI 062 and its streams crossing a secondary road and Road PRI 052, and Qaraoun Lake located along Road PRI 062 and Ammiq wetland located next to Road PRI 055 (Annex 3). These areas strengthen the ecotourism in the district (IDAL, 2017). Moreover, the Important Bird Area (IBA) Ebel El Saqi is located in the governorate of Nabatiyeh near the Caza of West Bekaa and is the nearest IBA to the West Bekaa Caza (8,200 m away from a secondary road). Different bird species can be observed in this IBA such as the Common Cranes, White Storks, Pallid Harrier, European Honey-buzzard, Egyptian Vulture, Black-headed Bunting and Masked Shrike. Moreover, the MoE has declared in 2006 Ebel El Saqi a Hima that was among the list of sites of natural and/or ecological importance in need for protection and the word Hima refers to protected area (SPNL, 2004).

#### 4.3 Socio Economic Environment

#### 4.3.1 Demographic Profile

The Caza of Bekaa West has a population of 86,400 of Lebanese inhabitants (including Syrian and Palestinian refugees) with 51.3% females and 48.7% male, making 1.8% of the residents of Lebanon. The average household size in the caza is 4.2 compared to the country's overall average household size of 3.8 individuals (CAS, 2020). The Caza of Bekaa West possesses a poverty rate of 20% lower than the national average 27% (IDAL, 2017). Moreover, the unemployment rate in Bekaa West Caza is estimated at 12.3%, more than the national average 11.4% (CAS, 2020). Concerning vulnerable groups, such as female headed households and people with disabilities, there is no available information. As for the elderly (seniors above the age of 65), they comprise 9.4% of the total population in the caza compared with the country's national average of 11% (CAS, 2020).

The total number of Syrian refugees in the Caza is 57,791 (UNHCR, 2021). Some of the Syrian refugees reside in residential dwellings/apartments within the Caza. As for Informal Settlements, the Caza includes Informal Settlements Bekaa West and are represented in Annex 7. These settlements are found near some of the selected roads that are eligible for maintenance. Furthermore, one fifth of the 53,000 Palestine Refugees from Syria are hosted in the Bekaa Governorate, mostly living outside of the Palestinian camp (OCHA, 2014).

#### 4.3.2 Economic Activities and Infrastructure

The Governorate of Bekaa is known for its fertile soil and vast agricultural lands. Not only the Caza of Bekaa West has one in qualities soil best soil qualities in Lebanon, but it is also one of the major agricultural intensive regions in the country (IDAL, 2017). It has important vineyards, vegetable fields

and fruit orchards. Around 60% of agricultural workers perform farming activities in the district. More than 90% of the permanent agricultural land is used to produce olives, raisins, seeds and stone fruits (IDAL, 2017). Bekaa West also hosts 23 industrial companies. More than 55% of industrial employees work in the villages of Kefraya and Kherbit Anafar. Agro-food and furniture production are the most common economic activities in the district alongside a few of metal and chemical industries. The Caza has also witnessed an increase in the number of dairy and wine factories. Bekaa West hosts six well-known Lebanese wineries (IDAL, 2017). Among the 63,300 individuals aged more than 15 years old and living in primary dwellings around 29,700 belong to the labour force (26,000 employed and 3,700 unemployed) and 33,600 were outside the labour force.

The main source of drinking water in West Bekaa is the non-piped water supply with 47.2% connectivity lower than the connectivity at the national level which is 76.9%. Drinking water was in the form of piped supplies connected directly to 50% of households while 2.9% of residencies have no drinking water supply. As for the public electricity network, it was common in the caza with 99.9% connectivity. Furthermore, 55.3% of dwellings rely on a private electricity source or owning a private generator (CAS, 2020).

#### 4.3.3 Education Services

The Caza of Bekaa West has two universities, one public university and one private university. Both universities mainly offer business and science majors with 50% of the students graduating in the fields of business or engineering. These universities are the Lebanese International University (LIU) in Khiara which is 930 m away from Road PRI 062 and the American University of Science and Technology (AUST) ocated on Road PRI 052 (Annex 3). The total number of university students in the year 2015-2016 was 692. (IDAL, 2017). Moreover, the Bekaa Governorate also host several schools, including both public and private schools. In addition, the present schools in the Caza suffer from the lack of capabilities and from the lack of availability of new programs and curricula, especially in the field of informatics, technology and the arts (CDR, 2005).

The illiteracy rate in West Bekaa Caza is 8.3% higher than the national level which is 7.4%. Illiteracy is concentrated at high age groups (65+ years) was 31.9 % with 45% mainly among women while the rate for the men is 17.2% (CAS, 2020).

#### 4.3.4 Health Services

The Caza of West Bekaa includes Hamed Farhat Hospital which is located 20 m away from Road PRI 052, Al Manara Doctors Hospital located on a secondary road and the West Bekaa Hospital that is 950 m away from Road PRI 062 (Annex 3). The residents of West Bekaa Caza who benefit from at least one type of health insurance make 44.8%. Health coverage for woman is 44.8% while it is almost at the same rate at 44.9% for men in this region. These numbers show that health coverage in West Bekaa Caza is lower than the national level for woman and men with respectively 56.2% and 54.9%. The National Social Security Fundis found to be the main source of health coverage in this region (CAS, 2020).

#### 4.3.5 Cultural Heritage

The Caza of Bekaa West is rich in eco-tourism. The Caza not only hosts historical sites, natural heritage and religious sites, but it also has vineyards, wineries, and famous cities such as Zahle and Ammiq which attract visitors across the country and even international tourists. The dam of the Qaraoun Lake is also a major tourist attraction. The beautiful valley and the landscape in the area has transformed the Caza's villages into touristic hubs with several hotels which welcome visitors to spend a few days in the area. In addition, the Caza hosts Roman ruins in Dakoueh 2200m away from

a secondary road, Roman Shrine Qasr Al Wali in Al Manara 1200m away from a secondary road, Roman Palaces Remains and Caves in Bab Maraa located on Road PRI 055, and Mausoleum of Sheikh Mousafir and old Cave in Khirbit Kanafar located 300 m away from Road PRI 055 (MoT, 2011) (Annex 3).

## 4.3.6 Road Sensitive Receptors

The main sensitive receptors within the West Bekaa Caza include Nabaa Ammiq that is 400m away from Road PRI 055, Nabaa El Khraizat located on Road PRI 055, and Ain Aabed 1600m away from Road PRI 055 and the Litani River that crosses Road PRI 062, its streams cross a secondary road and Road PRI 052, and Qaraoun Reservoir that is located along Road PRI 062, and 600m away from Road PRI 055 and Ammiq wetland located next to Road PRI 055. The ecologically sensitive areas comprise of several Himas including Kherbet Kanafar that is 30m away from Road PRI 055, Ain Zebdeh that is 300m away from Road PRI 055, and Aitanit located on Road PRI 055 and Qaraon Hima near Road PRI 062. Moreover, the Barouk nature reserve which extends to the Bekaa West region and is 2000m away from Road PRI 052. In addition, the nearest IBA to the West Bekaa Caza is Ebel El Saqi that is in the governorate of Nabatiyeh, however, this IBA is not located in close proximity to any of the proposed roads that are eligible for maintenance. Moreover, there are many historical sites in this Caza such as the Roman ruins in Dakoueh 2200m away from a secondary road, Roman Shrine Qasr Al Wali in Al Manara 1200m away from a secondary road Roman Palaces Remains and Caves in Bab Maraa located on Road PRI 055, Mausoleum of Sheikh Mousafir and old Cave in khirbit Kanafar all located 300m away from Road PRI 055. A map of all these receptors can be found in Annex 3.

# 5. ENVIRONMENTAL AND SOCIAL IMPACT ANALYSIS AND MITIGATION

This section analyzes the potential anticipated positive and negative environmental and social impacts associated with the maintenance activities to be executed in West Bekaa Caza and proposes measures for their mitigation.

# 5.1 Assessment Methodology

The evaluation of potential environmental and social impacts were based on relevant scientific evidence, literature review and the professional judgment of the Consultant. The impact assessment approach that was applied is as follows:

- Identification of project-related activities (during both phases) and environmental aspects;
- Determination of potential impacts on the natural and man-made environment that might arise from these activities;
- Assessment and evaluation of potential impacts based on the criteria set out in the Environmental and Social Management Framework of the project. As such, impacts will be weighted on the scale of P, 2P, O, N, 2N to signify Positive, strongly Positive, Neutral, Negative, and Strongly Negative impacts respectively.

Due to the fact that the location of the maintenance activities will not be defined until execution of the works commence, the impact rating will be based on the presence of the defined sensitive receptors for that impact.

# 5.2 Potential Positive Impacts during Maintenance

The maintenance of roads in West Bekaa Caza is considered as an economic opportunity for the selected contractor and their subcontractors. Local businesses may benefit from maintenance activities through selling raw materials, equipment, machinery and goods and the project will create jobs and could hire labors from the local community (Lebanese and Syrian). For example, small shops may potentially benefit from the maintenance activities as workers will buy food and drinks from these small shops. In addition, local garages will benefit from increased business in vehicle and equipment maintenance and residents will benefit from the rent fees of the offices and residences as well as vehicle and equipment parking area. The potential influx of workers will also increase economic activity in the area as they will likely purchase their daily requirements from the surrounding shops. This will have a ripple effect within the communities where the roads will be maintained. This impact is, however, temporary and jobs will be discontinued as soon as maintenance works are complete.

As such this impact on economic activity in the region is considered as a positive impact (P).

# 5.3 Impacts and Mitigation during Maintenance Activities

Table 5-1 presents the general positive and negative impacts that might arise from all maintenance activities during the execution of works.

Table 5-1: Environmental and Social Impacts during Maintenance Activities

Receptor	Activity Generating Impacts	Impact Description	Rating	Mitigation Measure			
	Environmental						
Air, nearby communities and workers	Removal of all vegetation, surface debris and scattered stones and rocks within the limits of working area  Cleaning of waterways, hydraulic structures, drainage pipes, and box culverts  Removal of damaged galvanized steel guardrail and replacing it by new ones  Shallow patching works including milling and re-instating wearing asphalt course, full asphalt removal and repair with maintaining base course layer and applying one layer of asphalt binder course and one layer of asphalt wearing course  Deep patching works including excavation maintaining base course and asphalt binder course and asphalt wearing courses  Milling and overlay for sunken but stable trench  Removal and reinstatement of damaged trench.	Air pollution from emissions of machinery, trucks or open burning activities  Potential Impact on:  Mausoleum of Sheikh Mousafir and Old Cave in Kherbet Kanafar that are 300m away from Road PRI 055  Roman Palaces Remains and Caves in Bab Maraa on Road PRI 055  Ain Zebdeh Hima that is 300m away from Road PRI 055  Aitanit Hima on Road PRI 055  Kherbet Kanafar Hima 30m away from Road PRI 055  Qaraon Hima near Road PRI 062  The American University of Science and Technology on Road PRI 052  Al Manara Hospital located on a secondary road  Hamed Farhat Hospital located 20 away from on Road PRI 052  Near densely populated urban areas  Refer to Annex 3	N	Prepare and abide by Pollution Prevention Plan that includes:  Atmospheric Emissions and Dust Management Provisions (Annex 8)  Water the ground when extremely windy Mix material in an enclosed space  Cover material when transporting  Prepare and abide by Emergency Preparedness and Response Plan (Annex 8)  Specific Measures Near Sensitive Receptors (Refer to Annex 3)  Speed limit for project vehicles and machinery within working areas shall not exceed 20 Km/h  Ensure optimal traffic routes.  Use wet suppression in the dry season, where unpaved roads, the working strip, raw material stockpiles are located <200 m from settlements			
Air, nearby communities		Dust pollution from maintenance and excavation activities Potential Impact on:	N				

Receptor	Activity Generating Impacts	Impact Description	Rating	Mitigation Measure
		Mausoleum of Sheikh Mousafir and Old Cave in Kherbet Kanafar that are 300m away from Road PRI 055		
		Roman Palaces Remains and Caves in Bab Maraa on Road PRI 055		
		Ain Zebdeh Hima that is 300m away from Road PRI 055		
		Aitanit Hima on Road PRI 055		
		Kherbet kanafar Hima 30m away from Road PRI 055		
		Qaraon Hima near Road PRI 062		
		The American University of Science and Technology on Road PRI 052		
		Al Manara Hospital located on a secondary road		
		Hamed Farhat Hospital located 20 away from on Road PRI 052		
		Near densely populated urban areas		
		Refer to Annex 3		
Nearby communities and workers		Noise pollution a result of transportation or delivery of raw materials, trucks movement, concrete mixing, drilling, construction and operation of heavy vehicle movement such as excavators Potential Impact on: Mausoleum of Sheikh Mousafir and Old Cave in Kherbet Kanafar 300m away from Road PRI 055 Roman Palaces Remains and Caves in Bab Maraa on Road PRI 055	N	Maintenance of vehicles and machinery Excavation and any other noisy activity only to be conducted during working hours In the case where it is absolutely necessary to conduct some activities outside the normal working hours (i.e. at night), prior approval of the concerned municipality and CDR will be obtained Set traffic speed limits Specific Measures Near Sensitive Receptors (Refer to Annex 3) Verify drivers' behavior with respect to driving speed

Receptor	Activity Generating Impacts	Impact Description	Rating	Mitigation Measure
		Ain Zebdeh Hima 300m away from Road PRI 055		Plan vehicle routes to avoid settlements where possible
		Aitanit Hima on Road PRI 055		
		Kherbet kanafar Hima 30m away from Road PRI 055		
		Qaraon Hima near Road PRI 062		
		The American University of Science and Technology on Road PRI 052		
		Al Manara Hospital located on a secondary road		
		Hamed Farhat Hospital located 20 away from on Road PRI 052		
		Near densely populated urban areas		
		Refer to Annex 3		
		Disturbance of nearby areas and animal escape through noise and vibrations	N	
		Potential Impact on:		
		Mausoleum of Sheikh Mousafir and Old Cave in Kherbet Kanafar 300m away from Road PRI 055		
Biodiversity and		Roman Palaces Remains and Caves in Bab Maraa on Road PRI 055		
sensitive habitats		Ain Zebdeh Hima 300m away from Road PRI 055		
		Aitanit on Road PRI 055		
		Kherbet kanafar Hima 30m away from Road PRI 055		
		Qaraon Hima near Road PRI 062		
		The American University of Science and Technology on Road PRI 052		

Receptor	Activity Generating Impacts	Impact Description	Rating	Mitigation Measure
Water resources, soil, nearby communities	Removal of all vegetation, surface debris and scattered stones and rocks within the limits of working area Cleaning of waterways, hydraulic structures, drainage pipes, and box culverts Removal of damaged galvanized steel guardrail and replacing it by new ones Shallow patching works including milling and re-instating wearing asphalt course, full asphalt removal and repair with maintaining base course layer and applying one layer of asphalt binder course and one layer of asphalt wearing course Deep patching works including excavation maintaining base course and asphalt binder course and asphalt binder course and asphalt wearing courses Milling and overlay for sunken but stable trench	Impact Description  Al Manara Hospital located on a secondary road  Hamed Farhat Hospital located 20 away from on Road PRI 052  Refer to Annex 3  Contamination of surface water and pollution of groundwater from improper disposal of wastewater from workers and of wash water coming from cleaning of machines and equipment Potential Impact on:  Nabaa Ammiq 400 m away from Road PRI 055  Nabaa El Khraizat on Road PRI 055  Ammiq Wetland located next to Road PRI 055  Qaraoun Reservoir located along Road PRI 062 and 600 m away from Road PRI 055  Litani River crossing Road PRI 062 and its streams crossing a secondary road, Road PRI 052  Refer to Annex 3	Rating	Prepare and abide by Pollution Prevention Plan that includes:  Effluent Management Provisions  Rainwater run-off Management Provisions (Annex 9)  Prepare and abide by Emergency Preparedness and Response Plan (Annex 8)  Specific Measures Near Sensitive Receptors (Refer to Annex 3)  On-site concrete pouring shall be done in a way to avoid leaching to nearby water bodies.  Onsite mixing of concrete shall be performed at
	trench Removal and reinstatement of damaged trench. Cast in situ reinforced concrete for repair box culverts, headwalls and wingwalls, concrete channels, safety barriers, retaining walls and cover channels Plain concrete patching for deteriorated concrete in culverts, channels, walls and safety barriers	Refer to Annex 3		Onsite mixing of concrete shall be performed at least 40 meters away from nearby water bodies Prohibit the disposal of excess concrete mix into the environment or near water bodies

Receptor	Activity Generating Impacts	Impact Description	Rating	Mitigation Measure
Water resources, soil, nearby communities	Removal of all vegetation, surface debris and scattered stones and rocks within the limits of working area Cleaning of waterways, hydraulic structures, drainage pipes, and box culverts Removal of damaged galvanized steel guardrail and replacing it by new ones Shallow patching works including milling and re-instating wearing asphalt course, full asphalt removal and repair with maintaining base course layer and applying one layer of asphalt binder course and one layer of asphalt wearing course  Deep patching works including excavation maintaining base course and asphalt binder course and asphalt binder course and asphalt wearing courses Milling and overlay for sunken but stable trench	Water pollution due to accidental spill of oils and chemicals from trucks and from transportation of chemicals and oils  Potential Impact on: Nabaa Ammiq 400 m away from Road PRI 055 Nabaa El Khraizat on Road PRI 055 Ammiq Wetland located next to Road PRI 055 Qaraoun Reservoir located along Road PRI 062 and 600 m away from Road PRI 055 Litani River crossing Road PRI 062 and its streams crossing a secondary road and Road PRI 052 Refer to Annex 3	N	Prepare and abide by a Spill Prevention and Management Plan under Pollution Prevention Plan (Annex 8) Minimize soil exposure time Minimize the use of chemicals Regular maintenance of vehicles Prepare and abide by Waste Management Plan and Hazardous Materials Management Plan (Annex 8) Prepare and abide by Emergency Preparedness and Response Plan (Annex 8)  Specific Measures Near Sensitive Receptors (Refer to Annex 3) Fuel, oil or hazardous materials required to be temporarily stored onsite shall be stored within secondary containment located further than 100m from a watercourse or water body Fuel and hazardous chemical storage areas shall not be allowed within 30m of a minor watercourse, within 100m of a major watercourse, or where there is the potential for spilled fuel to enter groundwater Keep the area free of litter and garbage and prevent random disposal of waste Specific locations shall be designated for consuming food and snacks away from sensitive receptors.
Water resources	Removal and reinstatement of damaged trench.	Improper disposal of cut volume may cause contamination of water bodies in rainy weather Potential Impact on: Nabaa Ammiq 400 m away from Road PRI 055 Nabaa El Khraizat on Road PRI 055 Ammiq Wetland located next to Road PRI 055 Qaraoun Reservoir located along Road PRI 062 and 600 m away from Road PRI 055	N	

Receptor	Activity Generating Impacts	Impact Description	Rating	Mitigation Measure
		Litani River crossing Road PRI 062 and its streams crossing a secondary road and Road PRI 052  Refer to Annex 3		
Water resources, soil, subsoil and land	Removal of all vegetation, surface debris and scattered stones and rocks within the limits of working area  Cleaning of waterways, hydraulic structures, drainage pipes, and box culverts  Removal of damaged galvanized steel guardrail and replacing it by new ones  Shallow patching works including milling and re-instating wearing asphalt course, full asphalt removal and repair with maintaining base course layer and applying one layer of asphalt binder course and one layer of asphalt wearing course  Deep patching works including excavation maintaining base course and asphalt binder course and asphalt binder course and asphalt wearing courses  Milling and overlay for sunken but stable trench	Contamination of soil and surface water bodies from the improper disposal of solid waste generated from workers and the used materials, construction waste from excavation and drilling activities  Potential Impact on:  Nabaa Ammiq 400 m away from Road PRI 055  Nabaa El Khraizat on Road PRI 055  Ammiq Wetland located next to Road PRI 055  Qaraoun Reservoir located along Road PRI 062 and 600 m away from Road PRI 055  Litani River crossing Road PRI 062 and its streams crossing a secondary road, Road PRI 052  Refer to Annex 3	N	Prepare and abide by Waste Management Plan (Annex 8) Reuse or recycle the generated waste whenever possible Prepare and abide by Emergency Preparedness and Response Plan (Annex 8) Specific Measures Near Sensitive Receptors (Refer to Annex 3) Waste bins shall be located at a distance of over 100 m from any natural sensitive area or water bodies and over 500 m from any socioeconomic sensitive area
Energy resources	Removal and reinstatement of damaged trench.  Cast in situ reinforced concrete for repair box culverts, headwalls and wingwalls, concrete channels, safety barriers, retaining walls and cover channels  Plain concrete patching for deteriorated concrete in culverts, channels, walls and	High consumption rates of electricity, fossil fuel, etc. contributing to overconsumption and depletion of fuel	N	Maintenance of the generators and trucks Light in the site offices shut down during the night Construction workers must be trained and provided with awareness sheets on efficient energy use Machinery and equipment must be turned off when not in use
Water resources	safety barriers	High consumption rates of water for construction related activities	N	Use water in the most efficient way and reduce wastage

Receptor	Activity Generating Impacts	Impact Description	Rating	Mitigation Measure
Water resources, soil, nearby communities		Reduction in overall ground and surface water quality due to improper disposal of construction waste Potential Impact on: Nabaa Ammiq 400 m away from Road PRI 055 Nabaa El Khraizat on Road PRI 055 Ammiq Wetland located next to Road PRI 055 Qaraoun Reservoir located along Road PRI 062 and 600 m away from Road PRI 055 Litani River crossing Road PRI 062 and its streams crossing a secondary road, and Road PRI 052 Refer to Annex 3	N	Regular site inspection to detect water leakages Whenever possible, use dry-cleaning instead wet cleaning Training and awareness should be raised to workers concerning water usage best practices and water conservation Proper disposal of construction waste
Water resources, soil, subsoil and land		Depletion of natural resources due to the unsustainable extraction of borrowing material (sand, aggregates,)	N	Ensure that the borrow material are extracted from legal sites  Avoid agricultural lands to extract borrowing material
Biodiversity and sensitive habitats	Removal of all vegetation, surface debris and scattered stones and rocks within the limits of working area Cleaning of waterways, hydraulic structures, drainage pipes, and box culverts Removal of damaged galvanized steel guardrail and replacing it by new ones Shallow patching works including milling and re-instating wearing asphalt course, full asphalt removal and repair with maintaining base course layer and applying one layer of	Potential damage of existing flora Potential Impact on: Ain Zebdeh that is 300 m away from Road PRI 055 Aitanit located on Road PRI 055 Kherbet kanafar 30m away from Road PRI 055 Qaraon Hima near Road PRI 062 Kherbet Kanafar that is 30 m away from Road PRI 055	N	Prepare and abide by <b>Pollution Prevention Plan</b> (Annex 8) In case of any tree removal, ensure that the contractor will get a permit from the MoA

Receptor	Activity Generating Impacts	Impact Description	Rating	Mitigation Measure
	asphalt binder course and one layer of asphalt wearing course	Refer to Annex 3		
	Deep patching works including excavation maintaining base course and asphalt binder course and asphalt wearing courses			
	Milling and overlay for sunken but stable trench			
	Removal and reinstatement of damaged trench.			
		Social		
Local workers, socio-economic activities	Removal of all vegetation, surface debris and scattered stones and rocks within the limits of working area	Creation of job opportunities for local communities	Р	Workers are paid their wages in full and on time
Nearby communities, socio-economic activities	Cleaning of waterways, hydraulic structures, drainage pipes, and box culverts  Removal of damaged galvanized steel guardrail and replacing it by new ones  Shallow patching works including milling and	Local garages will benefit from the equipment oil maintenance and residents will benefit from the rent fees of the offices and the equipment parking area.	Р	
Shop owners/renters	re-instating wearing asphalt course, full asphalt removal and repair with maintaining base course layer and applying one layer of asphalt binder course and one layer of asphalt	Small snack shops and coffee stations are expected to benefit from workers buying food and drinks	Р	
	wearing course	Temporary potential Labor Influx	N	Priority hiring to qualified local community
Foreign Workers	Deep patching works including excavation maintaining base course and asphalt binder course and asphalt wearing courses			GRM for local communities (public notice including GRM to be posted at relevant municipalities and on project sign boards)
TOTEIGH WORKERS	Milling and overlay for sunken but stable trench			
	Removal and reinstatement of damaged trench.			

**44**|Page

Receptor	Activity Generating Impacts	Impact Description	Rating	Mitigation Measure
	Cast in situ reinforced concrete for repair box culverts, headwalls and wingwalls, concrete channels, safety barriers, retaining walls and cover channels  Plain concrete patching for deteriorated concrete in culverts, channels, walls and safety barriers			
Shop owners/renters	Removal of all vegetation, surface debris and scattered stones and rocks within the limits of working area Cleaning of waterways, hydraulic structures, drainage pipes, and box culverts Removal of damaged galvanized steel guardrail and replacing it by new ones Shallow patching works including milling and re-instating wearing asphalt course, full asphalt removal and repair with maintaining base course layer and applying one layer of asphalt binder course and one layer of asphalt wearing course Deep patching works including excavation maintaining base course and asphalt binder course and asphalt wearing courses Milling and overlay for sunken but stable trench Removal and reinstatement of damaged trench.	Economic Activities and its effect on the livelihood of the shop owners	N	Install overpass structures from the road to the shops Maintain a passing corridor within the alignment to grant access to nearby properties Ensure that access to small snack and coffee stations is not blocked by installing wooden boards where necessary Inform the shops' owners ahead of time about maintenance date and coordinate with relevant municipalities Regularly inform road users and local communities in relation to changed traffic conditions or access Proper installation of sign boards in culturally appropriate languages that are clear and understandable to the public Timely completion of the maintenance activities Ensure access to external GRM (public notice including GRM to be posted at relevant municipalities and on project sign boards) Prepare and abide by Traffic Management Plan (Annex 8)
Foreign workers influx	Removal of all vegetation, surface debris and scattered stones and rocks within the limits of working area	Discrimination from the local community against the potential influx of foreign workers	N	Prevent discrimination at the workplace Conduct awareness campaigns for the local community regarding foreign workers influx Inform the local community that worker will sign code of conduct before starting the work

Receptor	Activity Generating Impacts	Impact Description	Rating	Mitigation Measure
	Cleaning of waterways, hydraulic structures, drainage pipes, and box culverts			GRM for local communities and all relevant stakeholders
Locals and foreign, skilled and unskilled)	Removal of damaged galvanized steel guardrail and replacing it by new ones Shallow patching works including milling and re-instating wearing asphalt course, full asphalt removal and repair with maintaining base course layer and applying one layer of	Possible unequal wage benefits between local and foreign workers	N	Ensure that all workers (locals and foreign, skilled and unskilled) shall be compensated and are contracted equally as per the scale of market price rates, have equal contractual benefits and working conditions, and have access to internal GRM
Local and foreign children	asphalt binder course and one layer of asphalt wearing course  Deep patching works including excavation maintaining base course and asphalt binder course and asphalt wearing courses  Milling and overlay for sunken but stable trench  Removal and reinstatement of damaged trench.  Cast in situ reinforced concrete for repair box culverts, headwalls and wingwalls, concrete channels, safety barriers, retaining walls and cover channels  Plain concrete patching for deteriorated concrete in culverts, channels, walls and safety barriers	Possible recruitment of children who are under the legal age as workers on the site, especially in the case of the day laborers	2N	Daily registrations of workers and verification of their age to prevent child labor Abide by the National Labor Law Ensure the contractor is aware of the penalties that Labor Law imposes in the case of child labor Oblige the contractor to strictly abide by the Labor Law through the CDR tender documents that should include prohibition of child labor
Nearby communities, socio-economic activities	Removal of all vegetation, surface debris and scattered stones and rocks within the limits of working area Cleaning of waterways, hydraulic structures, drainage pipes, and box culverts Removal of damaged galvanized steel guardrail and replacing it by new ones	Disruption of local community to access services due to maintenance activities and temporal road closures	N	Prepare and abide by Traffic Management Plan (Annex 8)  Traffic shall be secured via alternative routes to reach relevant destinations in case the works imply the temporary closure of this road Inform the local community about the location of detours, road blockages or diversions through public announcements and proper diversion signage

Receptor	Activity Generating Impacts	Impact Description	Rating	Mitigation Measure
	Shallow patching works including milling and re-instating wearing asphalt course, full asphalt removal and repair with maintaining base course layer and applying one layer of asphalt binder course and one layer of asphalt wearing course			Ensure access to external GRM (public notice including GRM to be posted at relevant municipalities and on project sign boards)
	Deep patching works including excavation maintaining base course and asphalt binder course and asphalt wearing courses			
	Milling and overlay for sunken but stable trench			
	Removal and reinstatement of damaged trench.			
Existing infrastructure and nearby communities	Removal of all vegetation, surface debris and scattered stones and rocks within the limits of working area  Cleaning of waterways, hydraulic structures, drainage pipes, and box culverts  Removal of damaged galvanized steel guardrail and replacing it by new ones  Shallow patching works including milling and re-instating wearing asphalt course, full asphalt removal and repair with maintaining base course layer and applying one layer of asphalt binder course and one layer of asphalt wearing course	Damage of existing infrastructure	N	Regular coordination with relevant municipalities Conducting trial pits Ensure access to external GRM (public notice including GRM to be posted at relevant municipalities and on project sign boards)
	Deep patching works including excavation maintaining base course and asphalt binder course and asphalt wearing courses  Milling and overlay for sunken but stable trench			

Receptor	Activity Generating Impacts	Impact Description	Rating	Mitigation Measure
	Removal and reinstatement of damaged trench.			
Nearby communities	Cleaning of waterways, hydraulic structures, drainage pipes, and box culverts Removal of damaged galvanized steel guardrail and replacing it by new ones Shallow patching works including milling and re-instating wearing asphalt course, full asphalt removal and repair with maintaining base course layer and applying one layer of asphalt binder course and one layer of asphalt wearing course  Deep patching works including excavation maintaining base course and asphalt binder course and asphalt binder course and asphalt wearing courses  Milling and overlay for sunken but stable trench  Removal and reinstatement of damaged trench.  Cast in situ reinforced concrete for repair box culverts, headwalls and wingwalls, concrete	Potential occurrence of gender-based violence and sexual exploitation and abuse incidents and all forms of GBV incidents  Potential impact on informal settlements near Roads PRI 052, 055, 062 and secondary roads  Refer to Annex 7	N	Draft Codes of Conduct and the guidelines for a GBV and VAC Action Plan Conduct training sessions for workers on Sexual Exploitation and Abuse and/or Sexual Harassment All workers should understand, and sign codes of conduct written in their native language Respond to the reported incidents of sexual abuse exploitation as a matter of priority Regular training on gender-based aspects, internal and external GRM that includes an anonymous channel for protection of complainants' identity and confidentiality  Availability of a GRM with multiple channels to initiate a GBV complaint, which ensures confidential reporting with safe and ethical documenting of GBV cases, including Sexual Exploitation and Abuse and Sexual Harassment.  GRM will be sensitive to complaints related to SEA/SH grievances and ensure implementation of the necessary referral pathways Ensure that there is a survivor centric approach for SEA/SH complaints and trained personnel handling these calls
Nearby communities	channels, safety barriers, retaining walls and cover channels  Plain concrete patching for deteriorated concrete in culverts, channels, walls and safety barriers	Traffic congestion in the town due to temporal road closure Potential Impact on: Near densely populated urban areas Mausoleum of Sheikh Mousafir and Old Cave in Kherbet Kanafar 300 m away from Road PRI 055	N	Prepare and abide by Traffic Management Plan (Annex 8) Ensure traffic is not blocked during transportation Inform residents and place signs near the working areas in culturally appropriate languages and written in clear and understandable manner Ensure communities have access to GRM Cover transported material

Receptor	Activity Generating Impacts	Impact Description	Rating	Mitigation Measure
		Roman Palaces Remains and Caves in Bab Maraa on Road PRI 055		Abide by traffic regulations  Operate well maintained vehicles
		Ain Zebdeh that is 300m away from Road PRI 055		
		Aitanit located on Road PRI 055		
		Kherbet kanafar 30m away from Road PRI 055		
		Qaraon Himas near Road PRI 062		
		The American University of Science and Technology on Road PRI 052		
		Al Manara Hospital located on a secondary road		
		Hamed Farhat Hospital located at 20 m from Road PRI 052		
		Refer to Annex 3		
		Traffic congestion in the town due to temporal road closure	N	
		Potential Impact on:		
		Near densely populated urban areas		
Nearby		Mausoleum of Sheikh Mousafir and Old Cave in Kherbet Kanafar 300 m away from Road PRI 055		
communities		Roman Palaces Remains and Caves in Bab Maraa on Road PRI 055		
		Ain Zebdeh that is 300m away from Road PRI 055		
		Aitanit located on Road PRI 055		
		Kherbet kanafar 30m away from Road PRI 055		

Receptor	Activity Generating Impacts	Impact Description	Rating	Mitigation Measure
		Qaraon Himas near Road PRI 062 The American University of Science and		
		Technology on Road PRI 052		
		Al Manara Hospital located on a secondary road		
		Hamed Farhat Hospital located at 20 m from Road PRI 052		
		Refer to Annex 3		
		Material falling from vehicles during transport may cause traffic accidents or congestion	Z	
		Potential Impact on:		
		Near densely populated urban areas		
		Mausoleum of Sheikh Mousafir and Old Cave in Kherbet Kanafar 300 m away from Road PRI 055		
Nearby		Roman Palaces Remains and Caves in Bab Maraa on Road PRI 055		
communities,		Ain Zebdeh that is 300m away from Road PRI 055		
activities		Aitanit located on Road PRI 055		
		Kherbet kanafar 30m away from Road PRI 055		
		Qaraon Himas near Road PRI 062		
		The American University of Science and Technology on Road PRI 052		
		Al Manara Hospital located on a secondary road		
		Hamed Farhat Hospital located at 20 m from Road PRI 052		

**50**|Page

Receptor	Activity Generating Impacts	Impact Description	Rating	Mitigation Measure
		Refer to Annex 3		
Workers	Thermoplastic reflectorized road paint lines including surface preparation and removal of existing paint lines  Thermoplastic reflectorized special road marking including speed limit marking, Bituminous speed humps  Rumble strips	Accident and injuries to workers and public because of maintenance activities	2N	Develop a site-specific Public Health and Safety Plan and Occupational Health and Safety (Annex 8)
Nearby communities	Cleaning of waterways, hydraulic structures, drainage pipes, and box culverts Removal of damaged galvanized steel guardrail and replacing it by new ones Shallow patching works including milling and re-instating wearing asphalt course, full asphalt removal and repair with maintaining base course layer and applying one layer of asphalt binder course and one layer of asphalt wearing course  Deep patching works including excavation maintaining base course and asphalt binder course and asphalt wearing courses Milling and overlay for sunken but stable trench Removal and reinstatement of damaged trench. Cast in situ reinforced concrete for repair box culverts, headwalls and wingwalls, concrete channels, safety barriers, retaining walls and cover channels	Dust generation and noise may cause health related problems for workers and disturbance to residents Potential Impact on: Near densely populated urban areas The American University of Science and Technology on Road PRI 052 Al Manara Hospital located on a secondary road Hamed Farhat Hospital located at 20m from Road PRI 052 Refer to Annex 3	N	

Receptor	Activity Generating Impacts	Impact Description	Rating	Mitigation Measure
	Plain concrete patching for deteriorated concrete in culverts, channels, walls and safety barriers			

## 6. ENVIRONMENTAL AND SOCIAL MONITORING PLAN

## 6.1 Monitoring Plan

Continuous monitoring during the implementation of the maintenance activities will be required to ensure the effectiveness of the proposed mitigation measures. The plan includes a list of indicators to monitor, responsibility of monitoring, schedule and location of monitoring activities, monitoring methods and the estimated cost.

Through sound environmental and social management and implementation of a monitoring plan, the maintenance activities in West Bekaa Caza will avoid incurring the major adverse impacts. The aims of the monitoring plan are:

- Verify the environmental and social impacts predicted in the ESMP study;
- Determine project compliance with national and international requirements and standards;
- Monitor the performance of the project and the effectiveness of mitigation measures;
- Take remedial action if unexpected problems and unanticipated impacts arise.

Environmental monitoring activities/indicators during the execution of the maintenance activities are included in Table 6-1.

Table 6-1: Environmental and Social Monitoring Plan during Maintenance Activities

Impact	Monitoring Indicators	Frequency / Duration	Location	Methods	Estimated Cost
		Environmental			
Air pollution (Dust /GHG Emissions)	Total Suspended Particles (TSP), PM10, PM2.5 (wherever feasible), SOx, NOx and CO	Weekly and during activities that generates significant amount of air pollutants	Throughout the project area near sensitive receptors	Visual observation of dust dispersion (scale and direction) and 1-hr and 24-hr measurements when significant amount of air pollutants are generated	\$1,500/event
Noise Pollution and Light	Leq, Lmin and Lmax	Weekly and during activities generating significant noise levels	Throughout the project area near sensitive receptors	Single sample per location (average 1hr reading- 15minintervals) during morning (7-8am), evening (1- 2pm) and night (4-5pm)	\$300 (cost of noise monitoring machine)
Contamination of surface water bodies and soil from the generated domestic wastewater from workers and liquid waste from maintenance activities	Check for leakages in the connections between the porta cabin toilets and the existing network or polyethylene tank Check the discharge endpoint of the pumped wastewater from the polyethylene tank Effluent from construction activities (Concrete mixing, dust minimizing, washing of equipment)	Weekly	Throughout the project area and at the porta cabin toilet sites	Visual inspection	-
Contamination of surface water bodies and soil from the generated solid waste	Ensure active solid waste management plan Construction and demolition waste Waste of the workers on site	Weekly	Collection points present on sites and near Important Bird and plant areas	Visual inspection	-
Reduction in overall surface water and soil quality Accidental Releases	Ensure active spill prevention and management plan Chemicals, oils and fuel spill incidents	Weekly	Active maintenance locations	Visual inspection	-

Impact	Monitoring Indicators	Frequency / Duration	Location	Methods	Estimated Cost
Depletion of non- renewable energy resources	Inspection of the quantities and types of the used fuel and oils	Weekly	Fuel and oils purchase bills	Visual inspection	-
Depletion of water resources	Inspection of water quantities  Monitoring the different drilling and construction activities  Ensure active spill and accident prevention plan	Weekly	Water purchase bills	Visual inspection	-
Destruction of existing Land Resources	Check the infrastructure locations and that excavation works do not interfere with it	Weekly	In location where excavation and drilling are planned (mainly where new pavement is assigned)	Visual inspection	-
Tree and floral species disturbance near the site during maintenance activities	Site observation	Weekly	Around maintenance activities and near the Important Bird and plant areas		-
		Social			
Traffic congestion	Check traffic conditions during transportation of materials Ensure traffic is not blocked Ensure traffic is relocated properly Ensure all safety precautions are abided by	Daily	Throughout the project area	Visual inspection	-
Labor conditions	Proportion of Lebanese vs Syrian workers Worker's age GRM log	Weekly	Throughout the project area	Visual inspection	-

Impact	Monitoring Indicators	Frequency / Duration	Location	Methods	Estimated Cost
	Attendance sheets to GBV trainings Number of workers trained to SEA Number of workers who signed Code of Conduct				
Labor Influx	Number of report Sexual abuse and exploitation incidents  Number of inappropriate communication and language among the workers	Weekly	Throughout the project area	Visual inspection	
		Health and Safety			
Accident and injuries to workers	Ensure signs are in place before works begin Visual inspections to ensure that all workers are wearing their PPEs Recorded injuries and accidents within the workers	Daily	At maintenance activity locations	Visual inspection Accidents records	1
Accident and injuries to the public	Ensure the installation of pedestrian and vehicular passages near residential areas Ensure road diversion and construction attention signs are in place before works begin Record injuries and accidents within passers-by Ensure the development of a site-specific Occupational and Public Health and Safety Plan and that the best practices are applied	Daily	At maintenance activity locations	Visual inspection Accidents records	-

### 6.2 Institutional Setup and Capacity Building

### 6.2.1 Roles and Responsibilities

The project works will be executed on the main road network which is under the jurisdiction of the Ministry of Public Works and Transportation (MOPWT). In Lebanon, donor-funded road works projects are implemented by CDR upon the request of the Council of Ministers (CoM). Therefore, in the context of REP project, CDR (Road and Transport Department) will execute the project on behalf of the Government/MoPWT.

In order to achieve proper environmental and social management and monitoring, a clear, functional institutional structure will be defined along with the roles and responsibilities of each institution/personnel (refer to Figure 6-1). In fact, during the execution of works, the contractor would be the primary actor; ensuring compliance of works with the different items specified in the environmental and social management plan. Accordingly, the contractor will be supervised by several entities appointed by CDR. CDR will be responsible for constant monitoring of the maintenance works through weekly and/or monthly reports (sent by the contractor) and site visits, ensuring and enforcing mitigation measures.

- More specifically, roles and responsibilities will be defined for the following:
- CDR: Project Implementation Unit (PIU) dedicated to the project which includes social and environmental specialists
- Contractor: project director, project manager, site engineer, environmental expert, social expert, Occupational Health and Safety (OH&S) expert, Road Safety Expert, and Health, Safety and Environmental (HSE) officer
- Supervising Consultant: environmental and social expert
- Municipalities: relevant municipalities in West Bekaa Caza

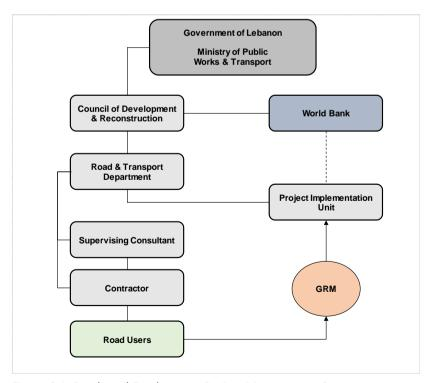


Figure 6-1: Roads and Employment Project Management Structure

### 6.2.2 Staff Training

In the context of the proposed project, the supervising consultant will prepare environmental and social training course (environmental and social management, health and safety issues) prior to the handover of the road project for the contractors and field supervision staff.

The main objective of the training is to:

- Meet regulatory requirements in capacity development in support of road maintenance;
- Develop technical and administrative procedures for monitoring air quality, traffic scheme recording accidents number;
- Implement data collection for monitoring activities;
- Establish a continuous improvement process for safety;
- Ensure that staff knows and understands the potential risks associated with road safety;
- Enhance knowledge and skills of municipality employees, enabling them to perform their responsibilities in the areas of health and safety.

Training programs must be incorporated with a feedback loop to ensure their relevance and acceptance by staff and will be reviewed periodically and updated when necessary. The implementation of the training programs will raise awareness to the involved workers and municipalities of the Caza in the following topics:

- National environmental and social laws, regulations, and standards;
- WB safeguard policies;
- Identified Management and Monitoring Plans
- GRM and referral pathways and prevention against SEA/SH
- Codes of Conduct.

### 6.2.3 Documentation and Reporting

During the maintenance phase, regular monitoring results must be documented in order to track and analyze the frequency of potential impacts and accidents that might occur. The project supervision engineer is responsible for the reporting and establishing a comprehensive database for all monitoring activities. The report must include key indicators such as:

- Type of the activity monitored;
- Date of monitoring and weather conditions;
- Photographic documentation;
- Name of the person that is conducting the monitoring;
- Method of monitoring (sampling, visual inspection, etc.);
- Number and type of samples;
- Results of the monitoring (concentrations, accidents, frequency, etc.);
- Number of internal and external grievances as per the log;
- Code of conduct trainings and number of signed forms, attendance sheets to GBV trainings, worker's age, GRM log, etc...
- Dates of trainings;
- Mitigation measures undertaken;
- Title and dates of training programs.

After documenting, the supervision engineer must submit the reports to the CDR and the WB on a monthly and quarterly basis. In addition, any incident should be recorded using an Incident Record and the details shall be entered into a register (health and safety reporting, accident reporting procedure, case of serious misconduct). There should be immediate reporting of severe incidents (such as fatal accidents).

## 7. CONSULTATION, DISCLOSURE AND GRM

### 7.1 Public Consultation

The purpose of conducting public consultation is to inform the stakeholders and the local NGOs about the proposed project and the routine maintenance activities that will be executed in West Bekaa Caza and to consider their concerns and feedback. Due to the Covid-19 situation in Lebanon at the moment and high level of community transmission, public consultation will be held virtually on Friday, 4 February 2022 using Zoom Application. An announcement was prepared for this purpose and can be found in Annex 9.

It is worth mentioning here that all relevant municipalities will be informed upfront before the commencement of works about the Project since public consultation was conducted back in February 2022. In addition, a public notice will be posted at each relevant municipality including the GRM procedure. This will disseminate the Project and ensure that its activities are implemented in a transparent manner.

In addition to the unions and municipalities, local and international NGOs were invited to the public hearing. Invitations were sent by the consultant to the concerned municipalities, union of municipalities and NGOs. A sample of the invitation can be found in Annex 9. Annex 9 also include the names of the invited NGOs and their field of activity. Those NGOs may serve as advocates to reduce projects' social and environmental risks and promote good practice. However, the international and local NGOs listed in the Annex were invited but did not attend the consultation.

During the session, participants were asked to write their names along with their organization and/or position in the Chat on Zoom Application. Annex 9 presents the list of attendees of the session. A total of 15 participants attended the session of which one was a woman.

The public hearing opened with a word from ACE representative who introduced the overall project and its objectives and relevant organizations including CDR and the World Bank. The Consultant presented a description on the maintenance activities, purpose of the hearing, a summary of the ESMP process, and a list of potential environmental and social issues associated with implementation of maintenance activities. Participants were also informed that a GRM procedure has been developed for the project and were given contact information of the Project Consultant in order to inquire about it as well as the GRM channels. The floor was then opened for discussion and questions. The presentation made to the public hearing participants can be found in Annex 9.

The proceedings which describe in detail the raised concerns and complaints by the participants and how all have been addressed are presented in the following paragraph.

- Mr Assaad Najem, the Mayor of Aitanit Municipality stated that all the photos that were presented in the presentation do not show the dangerous parts of the damaged road of Aitanit-Saghbine that is the most affected part and that is not part of this project. He added that all the shown damages in the presentation are almost negligible. He mentioned that this road is a very dangerous and deadly road and that the project is not tackling a priority. He thought that this public hearing was presenting a project for roads where public safety is jeopardized but this was not the case. ACE stated that this road was not inserted in the decision of the Council of Ministers for the roads rehabilitation project in 2018 and that the current project was only dedicated for road maintenance activities.

- Mr Jihad Yassin mentioned that he had regularly informed the CDR that this road needs specific attention and that there is a need to rehabilitate this road due to its bad condition and due to the car accidents that have occurred on this road.
- Mr Georges Debs, the Mayor of Machghara Municipality agrees that the rehabilitation of road Saghbine-Aintanit must be a priority rather than the other roads, as many villages are reached through this road.
- Mr Kamel Ibrahim, a road safety expert from Machghara, also agreed to the fact that the road Saghbine-Aintanit must be inserted in the Council of Ministers decision as it is in a very bad condition and has to be a priority. He also mentioned that even if the roads have a good asphalt coverage, however, public safety lacks. He added that the villages of West Bekaa have lost many victims of car accidents. As a consequence, there is a need for signs, road lining, vision enhancement at night especially in Ammiq and Aana villages where road was widened. He also asked if there will be any precautionary measures at the entrance of each village at the crossroads in order to reduce car accidents. He suggested to identify the most dangerous parts and to ensure their maintenance seriously especially at the crossroads, intersections and the roundabouts. He added that the speed bumps must be marked so they became more visible to the passersby. ACE representative claimed that the maintenance activities will not cover the intersections, addition of new signage or roads islands. Mr Kamel Ibrahim asked if the road Ammiq-Aana will be marked under this project as it has become very dangerous to the public safety and has engendered many accidents and victims.
- Mr Ahmad Omais, Mayor of Qaraon Municipality, claimed that road signage and its material are exposed to robberies especially during this economic crisis.
- Mr Jamil Omairi, the deputy Mayor of Lala Municipality was asking if the roads Kefraya, Joub Jannine, Qaraoun, Marj are also in need of maintenance activities and if the project will cover other roads too. ACE representative stated that if additional fund will remain from maintaining the designated primary roads, it will be used to maintain other roads in the same Caza.
- Mr Yehya Daher the Head of the Union of Municipalities of Al Bouhayra asked if the Litani irrigation canal 900 could be maintained too. However, ACE representative claimed that its location is not part of a primary road and that it needs rehabilitation rather than maintenance activities.
- Jamil Omairi, the deputy Mayor of Lala Municipality, stated that Lala road too has to be a
  priority as the road is very narrow and has become very noisy with the different connections
  works that have been implemented.

# 7.2 Grievance Redress Mechanism (GRM)

The purpose of a grievance mechanism is to ensure that all feedback and complaints received from stakeholders, customers, employees, contractor staff and the public in general are documented, considered and addressed in an acceptable and timely manner. It is important to note that this mechanism will be shared with the participants and two mechanisms are used for filing a grievance, one for the surrounding communities and one for the workers. Moreover, GRM will be disseminated to the affected municipalities prior to roads routine maintenance works. The GRM will also be responsible for tracking and resolving worker grievances and maintain records about grievances/complaints received, recommendations and resolutions made and notice of resolution of grievance to the complainant. In addition, the GM will be sensitive to complaints related to SEA/SH grievances and ensure implementation of the necessary referral pathways. Anonymous grievances will be addressed in both levels and the maximum anticipated time needed to close a GRM case. The online GRM form that is designed for the REP at the CDR level can be used in the meantime.

#### 7.2.1 GRM for Communities

The GRM will be accessible to all relevant stakeholders who can use this mechanism to send their suggestions, concerns and complaints related to the project. The complaints, suggestions and concerns can be sent by email, mail, phone (through a hotline), in person and other means such as a grievance compliant logging sheet where grievances are registered in writing and maintained as a database. The phone number, e-mail address, and address for receiving complaints will be disclosed among the population and will be posted at the maintenance sites in West Bekaa Caza, before commencement of project implementation. Moreover, the information on how to access the GRM should be available through billboards, CDR website, etc.

The GRM levels of the project are the following (see Figure 6-1):

- Level 1: If any person has any complaint or concern regarding the project implementation, he/she can lodge an oral or written grievance to the site engineer. In case an oral complaint is made, it should be written by the Contractor Social expert. The issue must be resolved within a maximum duration of one week.
- Level 2: If the person is not satisfied with the action of the Contractor, he/ she can send the
  complaint to the PIU social specialist through Phone: 01980096 ext: 317, Email:
  GRM.REP@cdr.gov.lb or official letter registered at the CDR. The issue shall be resolved within
  a maximum of two weeks
- Level 3: If the person is not satisfied with the decision of the social specialist of PIU, he or she can bring the complaint to the attention of the PIU Director's Office. Once the PIU Director receives the complaint, it needs to be resolved within a maximum of two weeks.

All complaints will be individually followed up on and documented accordingly in a GRM log. The designated person at each level should report to the PIU on the number and subject of new complaints received, and the status of the already existing complaints, if any (i.e. the Contractor social expert will report to the Supervising Consultant expert who will report monthly to the PIU (CDR) who will, in turn, submit the consultants' monthly reports to the WB). The Complaints Register form and GRM log are included in Annex 10.

The GRM does not exclude the formal legal process of the national law. If a grievance remains unresolved following application of the project GRM process, the affected person can initiate legal proceedings in accordance with national law and may have recourse to the Appeals Court as warranted.

Finally, an online form has been designed using the IMPACT platform to allow citizens to share their feedback. For each worksite in West Bekaa, a link to the form will be shared with the local communities via location-based SMS, email and social media. At each worksite, a QR code will also be added on the project sign board (which already includes the project GRM) to automatically direct participants to the online form.

#### 7.2.2 GRM for Workers

A GRM for internal employees, namely the laborers onsite are also necessary. It aims to allow labors to report any wrongdoings in their favor or important concerns they might have. This internal GRM is similar in nature to the one previously discussed (in terms of accessibility, reporting means, etc...). The only main difference is the contact people for each level. In this context, the first level involves reporting to the health and safety officer and has a duration of one week. The second level involves reporting to the PMU Director and should be resolved within one weeks. It also follows the Complaints Register form (refer to Annex 10).

### 8. BIBLIOGRAPHY

Abdallah, C., Afif, C., El Masri, N., Öztürk, F., Keleş, M., & Sartelet, K. (2018). A first annual assessment of air quality modeling over Lebanon using Weather Research and Forecast/Polyphemus. Atmospheric Pollution Research, 9(4), 643-654.

AMNC/SPNL. (2022). Strengthening the ecological and socio-economic resilience of West Bekaa and Mount Lebanon Landscape. Alliance for Mediterranean Nature & Culture, Society for the Protection Nature in Lebanon. Available at <a href="https://www.mednatureculture.org/projects/west-bekaa-and-mount-lebanon-cultural-">https://www.mednatureculture.org/projects/west-bekaa-and-mount-lebanon-cultural-</a>

<u>landscapes/#:~:text=This%20area%20is%20a%20resting,pine%20%2C%20and%20medicinal%20and%20edible</u> Accessed on 13/02/2022.

CAS. (2020). Labour Force and Household Living Conditions Survey 2018-2019 in West Bekaa. Central Administration of Statistics. Lebanon. Available at <a href="http://www.cas.gov.lb/images/Publications/Labour\_Force\_District\_Statistics/WEST%20BEQAA%20">http://www.cas.gov.lb/images/Publications/Labour\_Force\_District\_Statistics/WEST%20BEQAA%20</a> FINAL.PDF Accessed on 13/02/2022.

CAS. (2020). Labour Force and Household Living Conditions Survey (LFHLCS), 2018-2020, Lebanon. Central Administration of Statistics. Lebanon

Chalak, L., Elbitar, A., & Chehade, A. (2013, November). Diversity of wild Prunus in the Bekaa province, Lebanon. In *I International Symposium on Fruit Culture and Its Traditional Knowledge along Silk Road Countries* 1032 (pp. 207-214).

Council of Development and Reconstruction (CDR). (2018). Roads and Employment Project (REP). ENVIRONMENTAL AND SOCIAL MANAGEMENT FRAMEWORK (ESMF).

Council of Development and Reconstruction (CDR). (2018). Progress Report.

IDAL. (2020). West Bekaa District. Available at <a href="https://investinlebanon.gov.lb/Content/uploads/SideBlock/170616110924892~INVESTMENT%200">https://investinlebanon.gov.lb/Content/uploads/SideBlock/170616110924892~INVESTMENT%200</a> PPORTUNITIES%20IN%20WEST%20BEKAA.pdf. Accessed on 13/02/2022.

IDAL. (2017). Invest Opportunities in West Bekaa District. Baseline Analysis. Available athttps://investinlebanon.gov.lb/Content/uploads/SideBlock/170616110924892~INVESTMENT%20 OPPORTUNITIES%20IN%20WEST%20BEKAA.pdf Accessed on 11/02/2022

Meteoblue Website. Simulated historical climate & weather data for Sohmor, 2022. [Online]. Available:

https://www.meteoblue.com/en/weather/historyclimate/climatemodelled/sohmor\_lebanon\_2670\_74\_Accessed on 13/02/2022

MoT. (2011). Promenade Qada West Bekaa. Available at <a href="http://mot.gov.lb/Content/uploads/Publication/120806040946950~RACHAYA%20ENGLISH.pdf">http://mot.gov.lb/Content/uploads/Publication/120806040946950~RACHAYA%20ENGLISH.pdf</a> Accessed on 13/02/2022

NNA. (2016). Litani River: Between Enemy's Ambitions and Chronic Neglect... Who Will Save It From Pollution And Benefit From Its Water? National News Agency Website. Available at http://nna-leb.gov.lb/en/show-report/884/nna-leb.gov.lb/en Accessed on 14/02/2022

OCHA. (2016). Lebanon, Bekaa and Baalbek/Hermel Governorates Profile. The United Nations Office for the Coordination of Humanitarian Affairs. Available at <a href="https://reliefweb.int/sites/reliefweb.int/files/resources/10052016">https://reliefweb.int/sites/reliefweb.int/files/resources/10052016</a> Bekaa%20and%20Baalbek-Hermel%20Profile.pdf Accessed on 13/02/2022

OCHA. (2014). Lebanon, Bekaa Governorates Profile. The United Nations Office for the Coordination of Humanitarian Affairs. Available at <a href="https://reliefweb.int/sites/reliefweb.int/files/resources/20140811-BekaaGovernorateProfile.pdf">https://reliefweb.int/sites/reliefweb.int/files/resources/20140811-BekaaGovernorateProfile.pdf</a>. Accessed on 13/02/2022.

SPNL Website. (2004). Hima Ebel El-Saqi. Society for the Protection of Nature in Lebanon. Available at https://www.spnl.org/hima-ebeles-saqi/ Accessed on 13/02/2022.

Topographic-map Website. Western Bekaa District.," 2022. [Online]. https://en-us.topographic-map.com/maps/q0pq/Western-Beqaa-District/. [Accessed 13 02 2022]

UNHCR. (2021). Registration - Lebanon - Map of Registered Syrian Refugees by District in Lebanon - 31/10/2021 Available at https://data2.unhcr.org/en/documents/details/88414 Accessed on 13/02/2022.

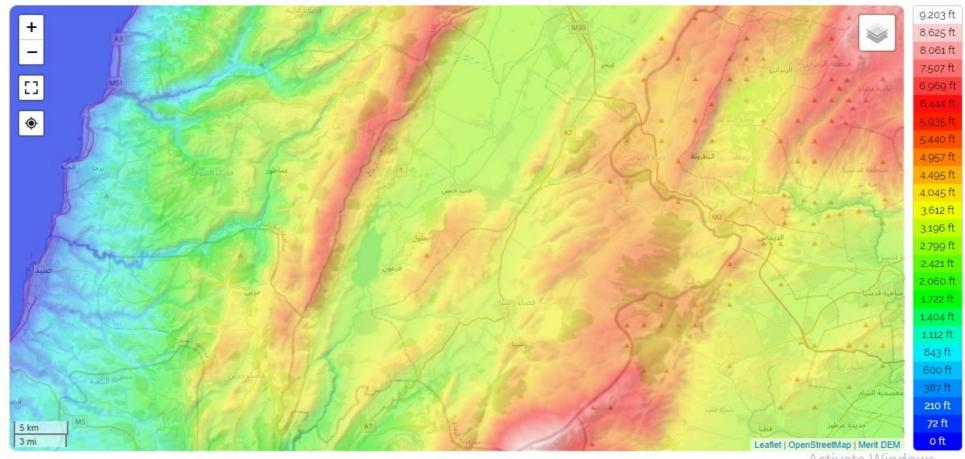
World Bank (WB). (2017). Roads and Employment Project Retrieved from: http://data.worldbank.org/country/lebanon.

World Bank Group-International Finance Corporation. (2007). Environmental, Health, and Safety (EHS) Guidelines. GENERAL EHS GUIDELINES: ENVIRONMENTAL WASTEWATER AND AMBIENT WATER QUALITY.

WHO. (2005). Air Quality Guidelines Global Update. PM 24-hour value is the 99th percentile. World Health Organization.

World Food Programme (WFP). (2016). Lebanon Road Network.

# **ANNEX 1: TOPOGRAPHIC MAP OF WEST BEKAA CAZA**

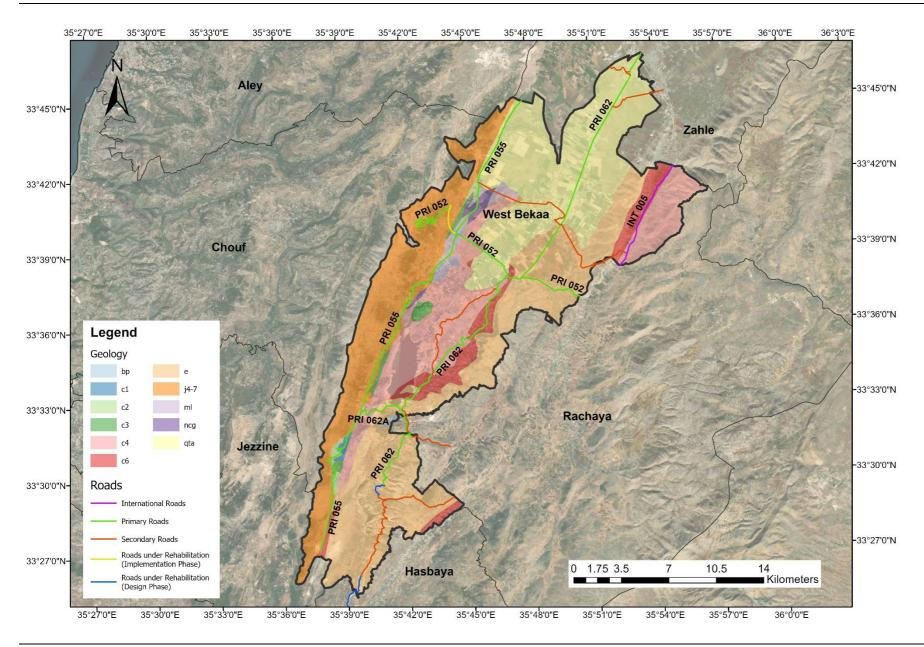


Western Beqaa District, Beqaa Governorate, Lebanon (33.59442 35.73468)

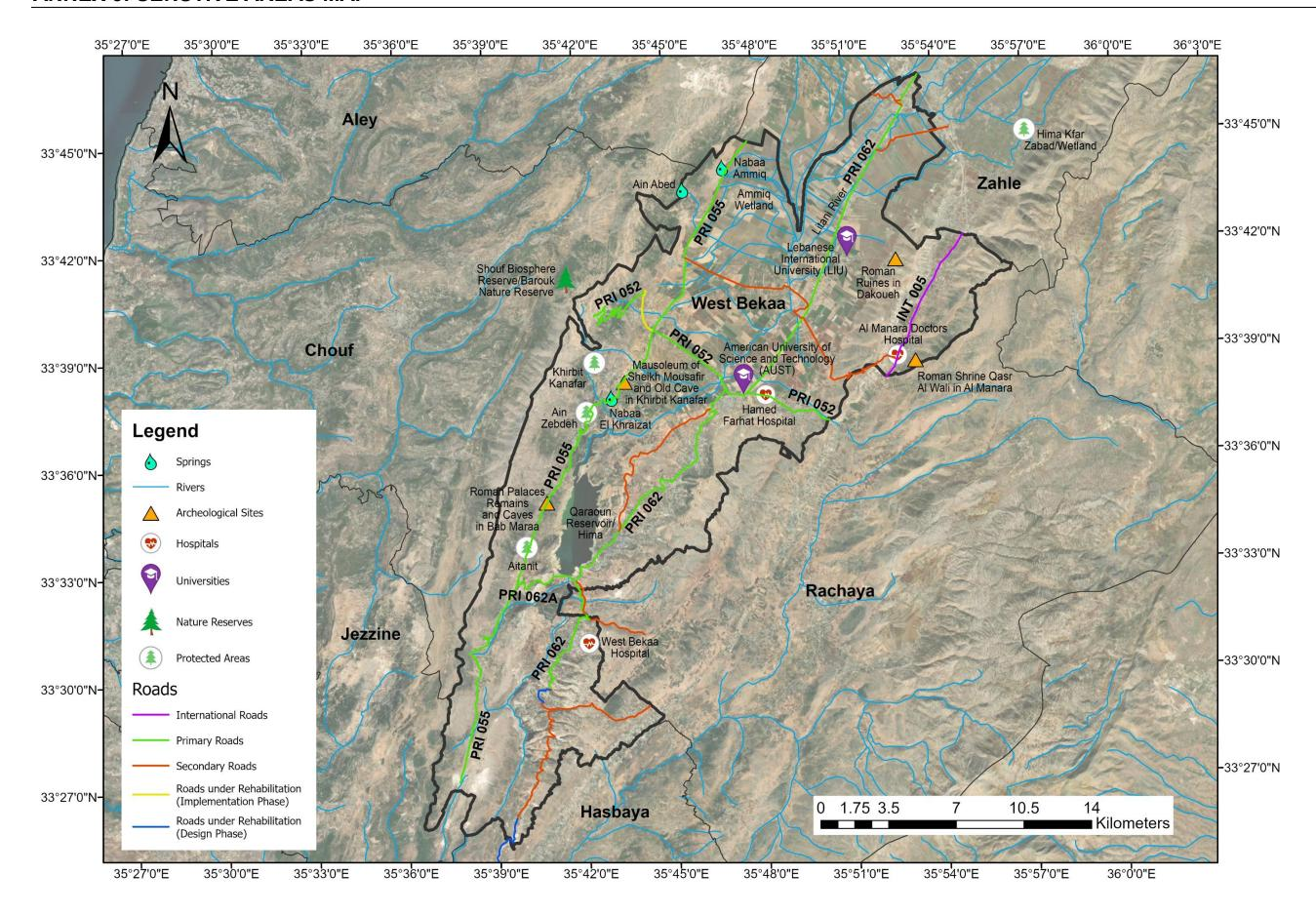
Source: Topographic-Map Website, 2022

Activate Windows
Go to Settings to activate Wind

# **ANNEX 2: GEOLOGY MAP OF WEST BEKAA CAZA**

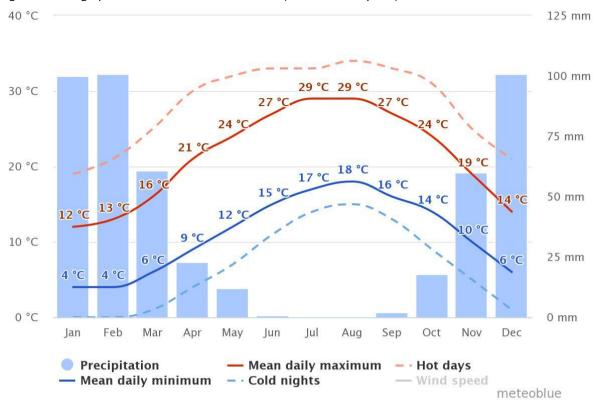


## **ANNEX 3: SENSTIVE AREAS MAP**



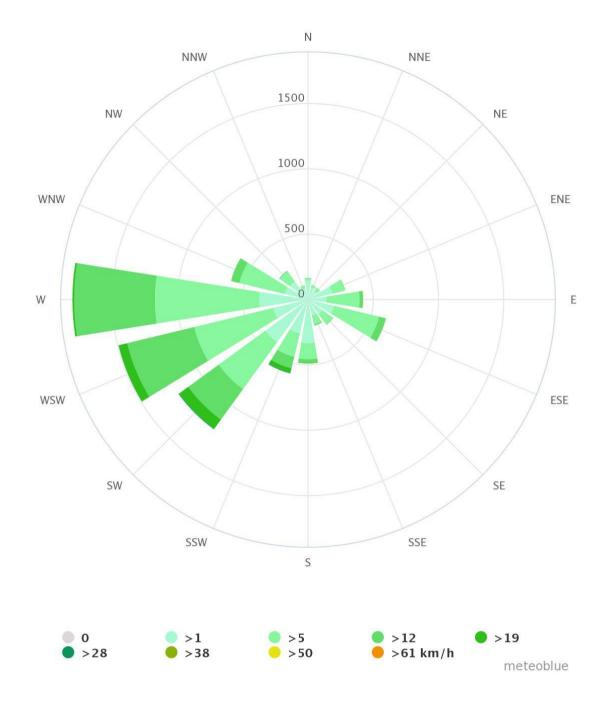
## **ANNEX 4: CLIMATE DATA**

Figure 1: Climograph of Sohmor in West Bekaa Caza (for the last 30 years)



Source: https://www.meteoblue.com/en/weather/historyclimate/climatemodelled/sohmor\_lebanon\_267074

Figure 2: Wind Rose for Sohmor in West Bekaa Caza (for the last 30 years)



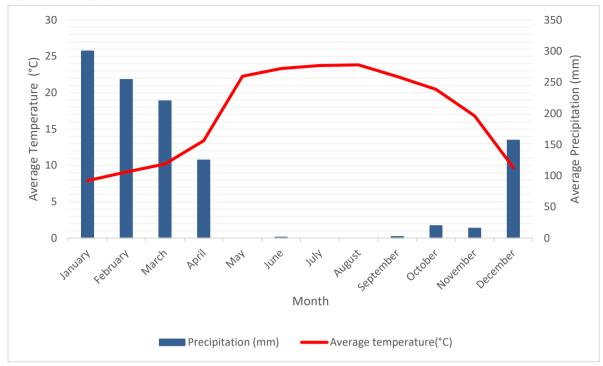


Figure 3: Climograph Rachaya Al Fakhar at 564 m from LARI Station for the Year 2019

Source: LARI, 2019

Table 1: Monthly and Yearly Averages of Wind Speed (m/s) and Direction (degrees) registered by Hasbaiya LARI Station in 2019

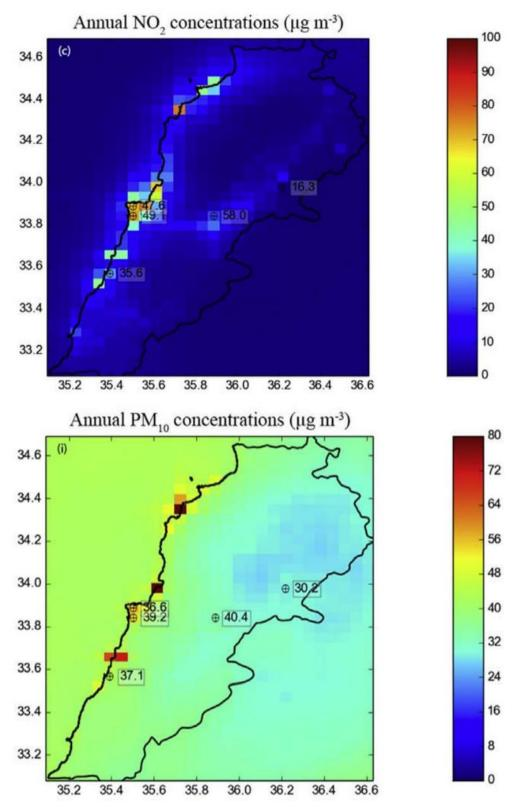
Month	Jan	Feb	Mar	Ар	May	June	July	Aug	Sep	Oct	Nov	Dec	Average per year 2018
Monthly Average Wind Speed (m/s)	1	1.1	0.7	1	1.3	0.81	0.8	0.75	0.07	0.93	1.19	0.81	0.87
Monthly Average Wind Direction (Degrees)	168.6	157	176	165	164	185	188.5	180	174.7	143.2	116	144.2	163.5

Source: Data provided by LARI on January 21, 2020

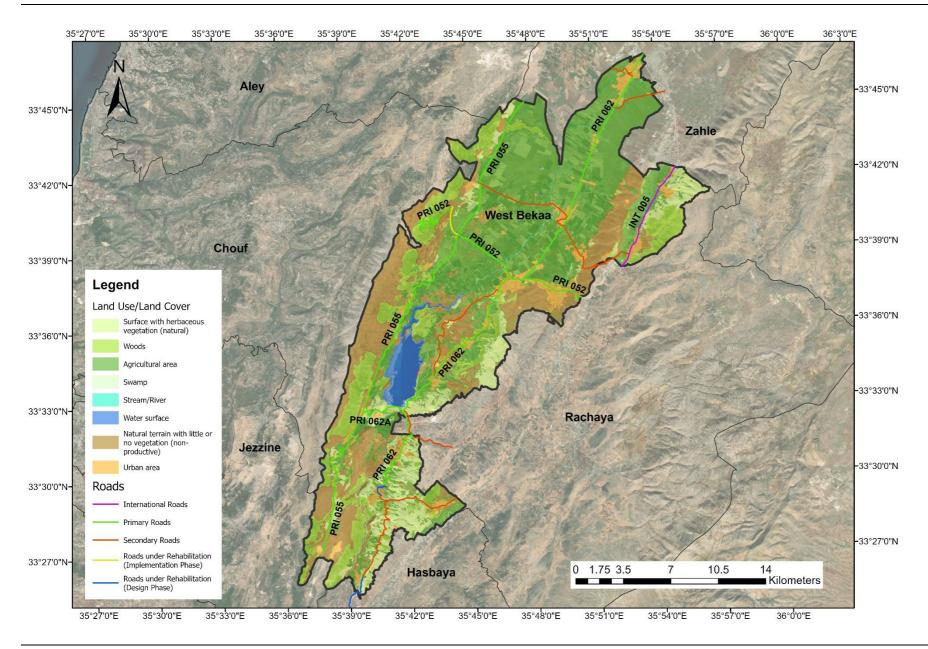
.

## **ANNEX 5: AIR QUALITY DATA**

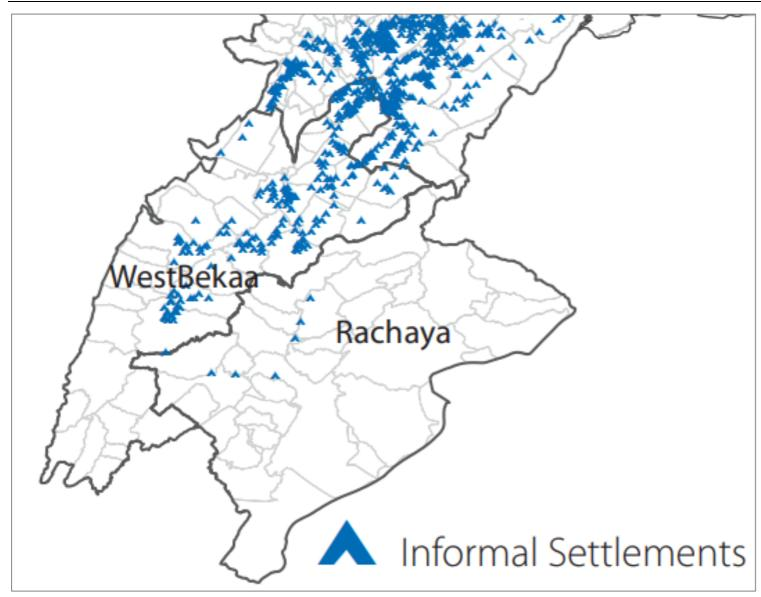
The mean modelled annual concentrations maps for  $NO_2$  and  $PM_{10}$ 



# ANNEX 6: LAND USE/LAND COVER MAP OF WEST BEKAA CAZA



# **ANNEX 7: INFORMAL SETTLEMENTS IN WEST BEKAA CAZA**



Source: OCHA, 2016

# ANNEX 8: PLANS AND PROCEDURES DURING MAINTENANCE ACTIVITIES

### Pollution Prevention Plan

The Contractor shall prepare and abide by a Pollution Prevention Plan to ensure that pollution to air, water or land is prevented or, where this is not possible, reduced and mitigated as far as practicable during the construction phase. The Pollution Prevention Plan will be developed for managing:

- liquid effluents
- air emissions
- noise and vibration
- fuel, oil, and chemical storage and handling
- hazardous, non-hazardous, and household waste handling, storage and final disposal
- vehicle and equipment selection and maintenance

### **Effluent Management Provisions**

- No effluent shall be discharged under any condition neither into water courses or bodies including surface water bodies nor to ground surface or infiltrated into subsoils
- Install mobile porta-cabins and connect the generated wastewater from workers to the existing sewage network or to polyethylene tank
- Empty the tank in the sewer network or into nearby operational wastewater treatment plants either by municipality-owned or contracted wastewater tankers

### Rainwater run-off Management Provisions

- Install temporary structures to prevent runoff from reaching nearby water bodies
- Remove base coarse and sand from active maintenance sites to prevent the transfer of suspended solids in rainwater
- All platforms where generators or hydrocarbon storage tanks are installed have an impervious layer
- Restrict excavation activities during periods of intense rainfall

### Atmospheric Emissions and Dust Management Provisions

- Exercise care to minimize emissions of dust from its activities, including traffic, at work sites, in residential areas and on access roads.
- Stop dust generating activities during windy weather especially in residential areas
- Where it is deemed that dust is impacting or may have an impact on human, plant or animal receptors or where dust may cause sedimentation of watercourses/water bodies or unacceptable levels of soil loss, water shall be applied to the area creating the dust
- Control vehicle speeds to reduce traffic-induced dust dispersion and resuspension by setting and enforcing speed limits
- Post speed limit signs in sensitive areas
- Ensuring trucks hauling sand, dirt or other loose materials are covered (sheeting trucks)
- Cover dusty stockpiles
- Suspending topsoil stripping and replacement during strong winds
- Using a dust collection system for bulk materials unloading
- Ensure proper handling and storage of materials thus minimising the areas of stockpiled materials

- When storage, transport and handling of bulk materials is made in the open air and exposed to the wind, necessary dust abatement measures shall be implemented
- Regular maintenance of construction machinery, equipment and vehicles

### Spill Prevention and Management

- Spill clean-up procedure to reduce the risks of accidental leakages
- Carry out all re-fuelling in designated areas with impervious surfaces and guarantee no fuel spills
- A spill collection tank must be installed under generators and specific equipment
- All chemicals shall be stored in dedicated areas on a paved or sealed floor and in tightly closed containers and be protected from adverse weather conditions
- Used oil or chemical must be stored in an appropriate area until it is collected and disposed in licensed sites
- Use of secondary containment basins for long term storage of lubricants and fuels
- Ensure that the plan is present at the construction site and that oil spill response kits are available
- Ensure proper housekeeping conditions are maintained at the oil/chemical storage areas
- Train all workers to implement this plan in case of accidental spillage

### Waste Management Plan

This plan shall be developed and implemented by the Contractor to manage the generated waste effectively. The plan shall include the following components:

- Establish and maintain a waste register which is at the disposal of the Engineer. This register will record all waste management operations: production, collection, transport and disposal.. Waste shall be categorized according to the following definitions:
  - Non-hazardous solid waste generated at maintenance sites and offices includes excess fill
    materials from grading and excavation activities, scrap wood and metals, and small
    concrete spills. Other non-hazardous solid wastes include office and kitchen wastes.
  - Hazardous solid waste includes contaminated soils, oily rags, used oil filters, used oil, as well as spill cleanup materials from oil and fuel spills
- Waste shall be collected from each maintenance sites and from offices at the same rate that it is produced
- All the waste materials generated at work sites and offices shall be segregated into domestic (organic/ paper and cardboard/ metals, glass and plastics) and hazardous waste and disposed into the color-coded containers (one for the disposal of organic waste, one for paper and cardboard and one for aluminium, glass and plastics)
- The domestic waste containers shall be emptied 2 to 3 times per week by the municipality to maintain maintenance sites sanitation
- Segregated recyclables shall be sent to recycling facilities in the area where possible
- Reuse of excavation materials generated during cutting and filling activities whenever possible
  and disposal of remaining material in controlled disposal site to be identified by the contractor
  in coordination with the relevant municipality
- Approval letters shall be obtained from the concerned municipalities for domestic and construction waste disposal
- Reuse or recycle the generated waste whenever possible
- Train workers on waste reduction procedures
- Provide workers with nearby sanitation facilities and inform them about their location

• The work zone shall be cleaned on a daily basis. Construction leftovers that are external to the working zone shall be removed regularly. Site housekeeping must be maintained

### Hazardous Materials Management Plan

A Hazardous Materials Management Plan will be developed for hazardous materials that pose a potential risk to human health or the environment and include cleaning chemicals, solvents and fuels. The plan shall include the following:

- Fuel and hazardous chemicals/materials shall be stored in designated areas, except for quantities generated or required for the daily construction activities.
- All fuel and hazardous chemical storage facilities shall be located on flat or gently sloping ground and shall be contained within a bund designed to contain at least 110% of the total capacity of the storage containers plus 10% of the aggregate tank volume within the containment area or as otherwise specified by regulatory requirements. The bund walls and floor shall be constructed of concrete or other suitably impermeable material. The filling connection must be within the bund. No drain valves or other connections through the bund walls shall be permitted. Tanks shall be fitted with a gauge to allow the fill level to be monitored during refilling and preferably with a high-level alarm.
- Hydrocarbons, lubricants, paints, solvents and batteries are transported in drums to suitable waste management facilities, if available

### **Emergency Preparedness and Response Plan**

An Emergency Preparedness and Response Plan (EPRP) will be developed so that the Contractor is prepared to respond to accidental and emergency situations in a manner that prevents and mitigates harm to people and the environment. The EPRP needs to be discussed and disclosed to service providers and local affected communities prior to construction. The EPRP shall cover the following emergency situations as a minimum/;

- Medical emergency
- Fire or explosion;
- Hazardous Material Spill or Release;

### The EPRP will identify

- Accidents and emergency situations and the communities and individuals that may potentially be impacted
- Response procedures, provision of equipment and resources, designation of responsibilities, communication systems and channels and periodic response training

The Project will need to ensure that the Contractor shall

- Maintain fit-for-purpose Emergency Response Capability, which shall be clearly documented
- Make contingency arrangements for calling a Doctor and transporting injured persons to hospital. The telephone numbers of the emergency services and the name, address and telephone number of the Doctor and the nearest hospital shall be prominently displayed in the Contractor's office.
- Ensure that all personnel are informed and aware of how to react in an emergency situation, and responsibilities are defined. Information and awareness training shall be documented, and available on all Project Areas
- Organize and document emergency simulation exercises within 3 months of the physical start of the works, and subsequently once every 12 months

Traffic Management Plan

A Traffic and Management Plan (TMP) will need to be developed by the main contractor. The TMP shall be a starting point for further discussion between the main contractor, local authorities and road agencies. The plan will include preventative measures to manage the risks from potential increases in traffic from construction activities including transportation of material and workers to and from the maintenance activity sites. In addition, it will include measures to protect workers and manage the risks from civilian traffic within close proximity to maintenance activities especially within residential areas. The TMP will be refined and updated as access routes are confirmed and the timing and type of abnormal loads become known.

The TMP shall include the following:

- Proposed program of works;
- Details of key stakeholders;
- Details regarding the proposed method of construction;
- Proposed Temporary Traffic Control/ Management Plans (TTCP/TMP);
- Various traffic diversion plan layouts for various type of activities;
- Diversion signs;
- Regulatory signs;
- Informative signs;
- Analysis of impacted roads;
- Risk Assessment;
- Proposed working hours; and
- Protection of Work Zones and road users including pedestrians

The TMP shall be approved by the Consultant prior the execution of work.

A special TMP shall be prepared regarding works on Highways.

Noting that Works on Highways shall be minimized during Peak- Hours and maximized during off-peak hours, 7 days a week.

### **Public Health and Safety Plan**

An effective Public Health and Safety Plan for construction shall include at least the following components:

- Secure the site and restrict access to it
- Prohibit unattended/unauthorized public access
- No children are allowed to be present on the work site, reminding workers and community members of this in all related communications
- Install barriers with warning lights at night around excavations, material dumps or other obstructions at the maintenance sites
- Install warning signs for drilling and maintenance at the external part of the site and at a distance of 100 meters
- Inform residents and place proper safety and diversion signs at sensitive areas within the project area (i.e. near schools, shops hospitals and agriculture areas)
- Install pedestrian and vehicular passages near residential areas
- Accidental oil spillage shall be well controlled
- Make sure at least three sets of first aid kits are present on the construction site.

- Access to hospitals should not be impeded at any time
- Properly manage trucks and heavy machinery entering and exiting the construction site.
- Training of heavy machinery drivers about road safety
- Equip Project drivers with telephones for contacting the emergency services to enact the EPRP if necessary in case of emergency.
- Keep stakeholders informed of maintenance schedule and abide by assigned timing
- Manage the grievance mechanism through which community members can make complaints about project activities
- The community health and safety plan shall cross reference with other relevant management plans such as the TMP and EPRP. Local health care and emergency services shall be consulted in the development of the plan.

### Occupational Health and Safety (OHS) Plan

In addition, the Contractor shall ensure the workers' health and safety against possible accidents and injuries from the various maintenance activities. The plan shall include the following:

- Hazard Identification and assessment including (Physical injuries from: Traffic accidents, Falling from moving vehicles, Loss of stability and overturning of equipment, Falling from height, Hit by construction materials, Slips, trips and falls, Electrical incidents, Burns from hot works, Health problems due to: Fumes and dust, Noise and vibration, Excessive manual handling, Disease outbreaks, Asphyxiation in confined spaces and Fire)
- OHS protection measures for the identified hazards
- OHS protection measures for Unexploded Explosive Ordnance
- Prevention and precaution measures for COVID-19
- Identify the mandatory personal protective equipment (PPE) to be used including hard hats, safety boots, reflective vest as well as specific PPEs
- Identify and manage dangerous substances planned to be used on the project area
- Work Permit System for Confined Space Entry, Hot Works, Excavation, Lifting, Working at Height, Handling of Hazardous Materials, and Electrical works
- Safe Work Method Statements
- Hazard communication
- Emergency and Evacuation procedures
- Accident and incident reporting and investigation

The Contractor shall implement mitigation measures as per the Occupational Health and Safety Plan. Measures include but not limited to:

- Personnel and visitors to maintenance activity areas shall be equipped with a safety helmet, safety shoes and a reflective jacket as a minimum.
- Adequate quantities of PPE shall be available on the project areas and stored properly
- Personnel shall be trained on how to use and care for PPE
- Conduct training and awareness meetings including correct use of PPE, health and safety procedures, and handling hazardous material containers and related wastes
- Ensure refreshing training session on occupational health and safety measures is conducted on a monthly basis
- Ensure that supervision, directly in charge of construction activities, fully brief and discuss with Personnel HS Tool Box Talks at the start of each work day and prior to commencing new activities. These talks shall be conducted in a language understood by the workforce. A checklist shall be utilised for this purpose. At a minimum it shall include the following: Nature

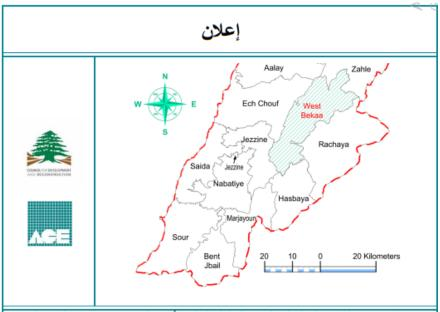
- of the job, associated hazards, safe working methods to be adopted and requirements of the Permit to Work
- Ensure a minimum of first-aid provisions on any work site, including: suitably stocked first-aid kits; a person, respectively an adequate number of staff appointed and trained to take charge of first-aid arrangements and ensure that staff and workers are informed about first-aid arrangements
- Equip the project area with a communication system exclusively for the purposes of communication with the first aid services. Information on how to communicate with the first aid services shall be clearly indicated near the communications equipment
- Collaborate with local health authorities and make arrangement with an appropriate number
  of local doctors, and/or nurses, hospitals and ambulance services to ensure that medical staff,
  first aid facilities, and ambulance service are available within the project area
- Measures as per national guidelines published by WHO and Ministry of Public Health regarding COVID-19 prevention and quarantine procedures
- Workplace inspections

### **Chance Finds Procedure**

The chance find procedure is a project-specific procedure that identify actions necessary if previously unknown heritage resources, particularly archaeological resources, are unexpectedly encountered during project construction phase. As described in ESS8: Cultural Heritage, a Chance Find Procedure will set out how chance finds associated with the project will be managed and will include the following requirements:

- Notify relevant authorities (Directorate of General of Antiquities) of found objects or sites
- Fence the area of finds or sites to avoid further disturbance
- Conduct an assessment of found objects or sites by cultural heritage experts in order to identify and implement actions consistent with the requirements of ESS8 and national legislation
- Train project personnel and project workers on chance find procedures

# **ANNEX 9: PUBLIC CONSULTATION**



ضمن إطار مشروع الطرق والعمالة المقول من قبل البنك الدولي، كلَّف مجلس الإنماء والإعمار المكتب الهندسي الإستشاري (ACE) للقيام بإعداد ملفات تلزيم "**اللصيائة الروتينية**" للطرق الرئيسية التي تقع ضمن نطاق **قضاء** ا**لبقاع الغربي** 

إن المشروع سيشمل أنشطة الصيانة الروتينية لمدة سنتين (٢) للطرق الرئيسية المؤهلة للصيانة داخل قضاء البقاع الغربي بعد تقييم وضعها الحالي وإدراجها ضمن الطرق المؤهلة لنشاط الصيانة الروتينية.

ووفقاً لمعايير البنك الدولي، إن المكتب الهندسي الإستشاري يقوم بإعداد خطة إدارة بينية واجتماعية (ESMP) لهذا المشروع من أجل تحديد ومعالجة وتقليص أي أثار ضارة محتملة أثناء أعمال تنفيذ الصيائة وبالتالي سيتم عقد لقاء عام لعرض مكونات المشروع ومناقشة المواضيع البيئية والاجتماعية المتعلقة بالمشروع يوم المخميس بتاريخ ٢٠٢٠٢/١ الساعة الثانية ظهراً على تطبيق Zoom، ستجد الرابط هنا:

https://zoom.us/j/99859966366?pwd=ZCtHclpDK0NPVGNtcE1kUWtNeU9EZz09

أو بإمكانك مسح رمز الإستجابة السريعة (QR Code) أدناه للإنضمام الى الإجتماع:



شاكرين لكم تعاونكم وتجاوبكم، وأملين استمرار التعاون لكل ما فيه خدمة وصحة وسلامة الوطن والمواطن.





المكتب الهندسي الاستشاري ايس ش.م.ل.

بيروت في ٧ شباط ٢٠٢٢

£3/+ YY/L2102

جاتب رئيس إتحاد بلديات البحيرة المحترم الأستاذ يحيى ضاهر

المشروع: أعمال صيانة روتينية للطرق الرئيسية في قضاء البقاع الغربي (تمويل من البنك الدولي)

الموضوع: اجتماع مشاركة عامة

تحية طيبة وبعد،

بالإشارة الى المشروع والموضوع أعلاه، وضمن إطار مشروع الطرق والعمالة المقول من قبل البنك الدولمي، كلَّف مجلس الإنماء والإعمار المكتب الهندسي الإستشاري (ACE) القيام بإعداد ملفات تلزيم الصياتة الروتينية للطرق الرنيسية التي تقع ضمن نطاق قضاء البقاع الغربي.

إن المشروع سيشمل أنشطة الصيانة الروتينية لمدة سنتين (٢) للطرق الرئيسية المؤهلة للصيانة داخل قضاء البقاع الغربي بعد تقييم وضعها الحالي وإدراجها ضمن الطرق المؤهلة لنشاط الصيانة الروقينية.

ووفقاً لمعابير البنك الدولي، إن المكتب الهندسي الإستشاري يقوم بإعداد خطة إدارة بينية واجتماعية (ESMP) لهذا المشروع من أجل تحديد ومعالجة وتقليص أي أثار ضَّارة محتملة أثناء أعمال تنفيذ الصيانة وبالتالي سيتم عقد لقاء عام لعرض مكونات المشروع ومناقشة المواضيع البيئية والاجتماعية المتعلقة بالمشروع يوم المخميس بتاريخ ٢٠٢٠٠٢/١ الساعة الثانية ظهرا على تطبيق Zoom، ستجد الرابط هنا:

https://zoom.us/i/99859966366?pwd=ZCtHclpDK0NPVGNtcE1kUWtNeU9EZz09

أو بإمكانك مسح رمز الإستجابة السريعة (QR Code) أدناه للإنضمام الى الإجتماع.



وعليه يسرنا أن نوجه لكم الدعوة للمشاركة في هذه الورشة راجين التكرم بتسمية مندوب من طرفكم للحضور والاتصال للتأكيد مع السيدة كارلا منصور (المكتب الهندسي الاستشاري) على هاتف رقم (١/٤٩٧٢٥٠، رقم فرعي ١٢٩) أو فاكس رقم (١٧٥٥٠).

كما نرفق ربطاً مع هذا الكتاب إعلان لإجتماع المشاركة العامة هذا ونرجو من حضرتكم وضعه حيث ترونه مناسباً ليتمكن سكان البلدة والمعنيين من الإطلاع عليه.

إن هذه الدعوة مفتوحة لأصحاب المنفعة ضمناً منظمات المجتمع المدني والمنظمات الغير حكومية وكافة البلديات المجاورة والمعنية بأعمال الصياتة.



مرفقات: إعلان الإجتماع

### **Local NGOs**

Name of the NGOs	Activity
Women Development Association in	Promoting economic development by supporting
Bekaa	livelihood and capacity building of women
Caritas Liban (Bekaa)	Provides curative and preventive health care.
	Social work is one of the organization's priorities,
	aimed at promoting the dignity of the most
	vulnerable people and the protection and
	promotion of underprivileged children, as well as
	for children with specific needs.
The Cultural Association in Jib Janine	Concerned with and works in the cultural and
	educational fields.
Sada NGO	Works on development work at the level of society
	and the individual
Bekaa Youth Club (Jib Janine)	A voluntary, non-political association whose goal is
	to prepare individuals with good citizenship values
Future Lebanon Scouts Association	Works towards building a better society and
	consolidating national unity
Our Heritage Society (Jib Janine)	Works on emphasizing the importance of historical
	sites and cultural monuments and preserving them

### **International NGOs**

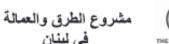
NGO Name	Contacts	Intervention Sector(s)
ANERA Lebanon	Mrs. Dima Zayat	<ul> <li>Children &amp; Youth</li> </ul>
	Deputy Country Director	<ul> <li>Development</li> </ul>
	T: 01382590 (ext: 105)	<ul> <li>Education</li> </ul>
	M: 70051813	<ul> <li>Relief Services</li> </ul>
	E: dzayat@aneralebanon.org	<ul> <li>Water sanitation and</li> </ul>
		hygiene

### **List of Attendees**

Name	Position/Institution/Municipality
Kamel Ibrahim	Road Safety expert from Machghara
Charbel Nohra	Mayor of Ainzebde Municipality
Georges Debs	Mayor of Machghara Municipality
Yehya Daher	Head of the Union of Municipalities of Al Bouhayra
Jihad Yassin	Municipal work official
Dr Naser Rahala	Resident
Naser Tarbine	Mayor of Lala Municipality
Jamil Omairi	Deputy Mayor of Lala Municipality
Ahmad Omais	Mayor of Qaraon Municipality (Commissioned)
Assad Najem	Mayor of Aitanit Municipality
Joseph Rached	Member of Kherbet Kanafar Municipality
Engineer Abdallah Hadla	Deputy Mayor of Machghara Municipality
Alaa Darwish	Environmental Consultant – Qaraoun Municipality
Ali Kassem	Resident
Nina Younes	Resident
Mohamad Ayoub	ACE
Ali El Mir	ACE
Joanna Zaghrini	ACE
Sania Nakib	ACE
Célestie Nassar	ACE

### **Public Hearing Presentation**







### نقاط حوار الجلسة

- + مقدّمة
- أهداف اللقاء
- الجهات المعنية بالمشروع
- مراحل اعداد الخطّة البيئية والاجتماعية
- وصف المشروع وأبرز مكزناته خلال مرحلة التتليذ
- الأثار البيئية والاجتماعية الايجابية المحتملة للمشروع
- الأثار البيئية والاجتماعية السلبية المحتملة للمشروع
  - أسئلة ومذاقشة عاتدة



### خطة الإدارة البينية والاجتماعية

في لينان

### LOT 3 قضاء البقاع الغربي

جلسة مشاركة العامة

10/02/2022 الْبَتَاعِ الْنَرِييِ



- تتمتع شبكة الطرق في لبنان بنطاق وتغطية كافيين بشكل عام
- لكن نسبة كبيرة من تلك الطرق في حالة سينة وهو الأمر الذي يؤدي إلى إعاقة التنمية المحلية والاقتصادية، خاصة في المناطق الريفية التي تعتبر فيها حالة شبكة الطرق أدنى مستوئ من حالة الطرقات على المستوى الوطنى ككل

- وخطّط مجلس الانماء والاعمار لتتفيذ مشروع الطرق والعمالة في لبنان عبر تمويل من البنك الدولي
  - ، يشمل المشروع أعمال صيانة عدة طرق في بلدات من كافة الأقضية
  - يهدف هذا المشروع إلى تحسين كفاءة قطاع الطرق من خلال تحديد أولويات أعمال الطرق وتحمين تقنيات إدارة شبكة الطرق والسلامة





### 1. أهداف اللقاء

- · إعلام الرأي العام بالمشروع لإبداء ملاحظاتهم وفقاً لمناسة ضماتات ألينك الدولي (سياسة تشغيلية رقم 4.01)
- عرض لأهم الاثار البيئية والاجتماعية والتدابير التخفيفية المرتبطة بتتفيذ المشروع
- ء مشاركة الحضور بمناقشة القضايا المطروحة وطرحهم لقضايا جنيدة
- مناقشة خطة الإدارة البينية والإجتماعية للمشروع التي تهدف لحماية الصحة البشرية، السلامة العامة والموارد البينية

### الجهات المعنية بالمشروع

الجهة	الصقة
البتك الدولي	ممؤل المشروع
مجلس الانماء والاعمار	إدارة وتتفوذ
المكتب الهندسي الإستشاري ACE	استشاري هندسي و بيئي



### 3. مراحل إعداد الخطة البينية والإجتماعية

# دراسة إخار المناسات والأطر الاسترتية دراسة المناسبة في المناسبة في المناسبة والاجتماعية في المناسبة ا

### 4. وصف المشروع

### ان المشروع بهدف القيام:

- باعمال صديانة معظم الطرقات الرئيسية في قضاء البقاع الغربي
   بالاضافة الى بعض الطرق الثانوية في حال توقر اموال من
   الميزانية المعتمدة القضاء
  - مجموع طول الطرق الرئيميّة 127 km



### 4.2 موقع المشروع في قضاء البناع الغربي والطرق المقترح صيانتها



- اوضاع طبقات الرصف الاسفلكية (مستويات الاضرار ومدى انتشارها)
- · اوضاع المنشأت(منشأت تصريف مياه الامطار؛ حواجز السلامة والجارات)
  - اوضاع الخاصر غير الرصفية كاللوحات الارشادية والخطوط المروزية
     والعلمات







Bad patching

### 4.4 صور تحدُّ مواقع عنمن العشروع في قضاء البقاع الغربي



Utility bad connection

### **\$. 4 صور لعدة مواقع ضمن المشروع في قضاء البقاع الغربي**



Irregular and narrow section Mismatched level manhole covers

### 4.4 صور تحة مواقع ضمن المشروع في قضاء البقاع الغربي



Severe deterioration in pavement structure

### 5. ماذا يتضمن المشروع خلال مرحلة التنفيذ؟

- · أنشطة الصيانة الروتينية لمدة (2) منتين ، في التسيمة 3 ـ قضاء اليقاع الغربي للطرق الرنيمية كاولوية والطرق الثانوية حيث تتوفّر الأموال .
  - · ستشمل أنشطة الصيائة الروتينية العناصر التالية:
  - · إسلاح وصيانة رصيف الطريق عن طريق ترقيع الحفر العنيقة والضحلة ، مد الشترق.
- الإسلاح والصيانة عن طريق الطحن والتراكب الانفاضات الرصيف الموضعية مثل الرصف القائل المحلق قوق الفنادق / المنفقضات.
  - إصلاح وصيانة الجدران الاستنادية الخرسانية المسلحة التالغة / جدران القدم / جدران البناء.



### **\$. عنور لحدة موافع ضمن المشروع في قضاء اليفاع الغربي**



Missing safety barrieres

### 6. الأثار البينية والاجتماعية الإيجابية للمشروع

- تقليل الازدحام المروري وتسهيل التنقل في وإلى القضاء
- خلق فرص عمل الأبناء المنطقة والمساهمة في التنمية االاقتصادية المحلية.
- المحافظة على السلامة العامة في الطرقات من خلال تقليل حوادث السير
   والاتجرافات
  - تشجيع الشركات المحلوة من خلال بيع المواد الخام والآلات والسلع
    - ازدهار التنمية الاقتصادية والاجتماعية في المناطق الريفية
      - التقليل من تلوث الهواء والخبار



### 5. ماذا يتضمن المشروع خلال مرحلة التنفيذ؟

- الصلاح وصوانة الأرصقة بما في ذلك البلاط وحجر الأرصقة.
- إصلاح وصهالة حواجز الأمان: هاجز ليوجيرسي / تكساس وسكة حماية قولاذية.
  - تنظيف منشأت تصريف مياه الامطار والقيام بالاصلاحات البسيطة اللازمة المنشأت الخرسائية. متجديد وإصلاح وتنفيذ وصديانة علامات الطرق وتوقيعها.
  - الأعمال المساعدة الأخرى المرتبطة بما في ذلك إدارة حركة المرور خلال العقد.

### 7. الآثار البينية والاجتماعية السلبية المحتملة للمشروع خلال مرحلة التنفيذ

الأكار المحتمل	2420
لعدرار على البنية التعثية	أحمال يثاه استلاح مجاري مياه الأمطار
ضرر طي الثارع الحيوي	قلع النبادات
تلوث التزية والمياه	التخلص غير السليم من التفايات الصلية
تلوث الثنرية والمياه	احتمال لحالة حوادث تسرب
التدايير التغليلية	
	<ul> <li>التسيار المنتظر مع الشيات المعلية</li> </ul>

- التعلمان العليم من التفايات العملية الناتجة من أحمال التفية و حطر التخاص منها في مواقع خير مخصصة

يمكن للاشخاص المعنيين الاستفسار عن مطومات لضافهة أولو تقديم أية شكوى (في حال وجودها) بالتواصل مع وحدة آلية مراجعة الشكاوى من الانتين حتى الجمعة بين 9:00 سجاحاً و15:00 بعد الظهر، عبر:

كما يمكن إبداء الرأي حول تتفيذ المشروع من خلال تعبئة النموذج الموجود عبر الرابط التالي https://cdr.impact.gov.lb/worldbankmobile/home/main?lang=ar

سيانة كافة الأليات بشكل دوري أمنع حوادث التسرب



زيادة لعثمال هوادث السير	حركة الأليات والعركبات
همرر على السلامة العامة وسلامة العمل	البعاثات الغبار وزيادة نسبة الضبيج

- الكابير التظيلية
- إدارة حركة المرور أثناء تتفيذ المشروع وتعيين موظف لهذه الغاية
- التأكد من أن الاشترات التعقيرية وأنظمة الإهساء؛ طاهرة وموجودة في الأماثان المكتفلة وخاصة قوب المدارس والمنتشفيات واخداماق التجارية

  - إعلام السكان ورضع الاقتات بالقرب من مناطق العمل
     حصر الحقر وأي نشاط هدوهماني خلال ساعات العمل ققط
    - وجود ألية مراجعة الشكارى للمجامعات المحيط



## أسنلة ومناقشة عامة

يمكنكم إبداء ر أيكم:

عبر التراصل مع المكتب الهندسي الإستشاري هاتف: 01/497250 ذاكرر: 01/497550 ىرىداتكترونى: ace@ace-intl.com

عبر التواسل مع وهندمشروع الطرق والعمالة في مجلس الالماء والاعمار هلف: Dot. 317 01/980096 بريد الكاروني: rstephan@odr.gov.lb



7. آلية مراجعة الشكاوى

الهاتف: 01980096 مقسم 317 البريد الالكثروني: GRM.REP@cdr.gov.lb تسهيل كتاب رسمي لدى مجلس الأماء والاعمار (العنوان: تلة السراي - رياض الصلح، بيروت - لينان)

أو عن طريق مسح هذا الباركود

# **ANNEX 10: GRIEVANCE REDRESS MECHANISM FORM AND LOG**

Reference No:	
Contact Information	☐ By Post: Please provide mailing address:
Please mark how you wish to	
be contacted (mail, telephone, e-mail).	
	By Telephone:
	by relephone:
	□ By E-mail
Preferred Language for	
Preferred Language for communication	Arabic
	English
Description of Incident or Grieva	what happened? Where did it happen? Who did it happer What is the result of the problem?
Date of Incident/Grievance	
Date of Incident/Grievance	One time incident/grievance (date)
Date of Incident/Grievance	Happened more than once (how many times?)
Date of Incident/Grievance	
	☐ Happened more than once (how many times?) ☐ On-going (currently experiencing problem)
Date of Incident/Grievance  What would you like to see happ	☐ Happened more than once (how many times?) ☐ On-going (currently experiencing problem)
	☐ Happened more than once (how many times?) ☐ On-going (currently experiencing problem)
	☐ Happened more than once (how many times?) ☐ On-going (currently experiencing problem)
	☐ Happened more than once (how many times?) ☐ On-going (currently experiencing problem)
	☐ Happened more than once (how many times?) ☐ On-going (currently experiencing problem)
	☐ Happened more than once (how many times?) ☐ On-going (currently experiencing problem)

### **GRM Log Book**

Name/gr	oup	Complaint	Description	Proposed	Date of	Status		
of comment omplain		Received date	of Issues	Corrective Actions	Response	Solved	Ongoing	Pending

### ESMP Risk Classification Criteria Checklist

### Eligibility Criteria for Sub-Projects

Criteria	YES / NO	Description
Subproject is classified as Category A according to World Bank classification.	NO	
Subproject activities have significant adverse environmental or social impacts that are sensitive, diverse, or unprecedented.	NO	
Activities affect an area broader than the sites or facilities subject to physical works	NO	
Subproject will result in conversion/alteration of natural habitats	NO	
Generation of significant quantities of hazardous waste	NO	
Will the sub-project trigger a new World Bank Policy other than OP4.01 and OP4.12?	NO	
Will the sub-project increase the footprint or includes new construction of roads?	NO	
Subproject Project is Eligible to be financed under REP		

## **Checklist of Possible Environmental and Social Impacts of Projects**

## Subcomponent Related Issues

S No	ISSUES	YES	NO	Comments
A.	Zoning and Land Use Planning			
1.	Will the subproject affect land use zoning and planning or conflict with prevalent land use patterns?		1	
2.	Will the subproject involve significant land disturbance or site clearance?		1	
3.	Will the subproject land be subject to potential encroachment by urban or industrial use or located in an area intended for urban or industrial development?		√	
B.	Utilities and Facilities			
4.	Will the subproject require the setting up of ancillary production facilities?		1	
5.	Will the subproject require significant levels of accommodation or service amenities to support the workforce during construction (e.g., contractor will need more than 20 workers)?		<b>√</b>	
C Wate	er and Soil Contamination			
6.	Will the subproject require large amounts of raw materials or construction materials?	V		For all the maintenance activities combined, a large amount of asphalt, base course, concrete, stones.

S No	ISSUES	YES	NO	Comments
7.	Will the subproject generate large amounts of residual wastes, construction material waste or cause soil erosion?	V		For all the maintenance activities combined, a large amount of asphalt, base course, concrete, stones.
8.	Will the subproject result in potential soil or water contamination (e.g., from oil, grease and fuel from equipment yards)?	V		This risk will be eliminated if correct measures were followed.
9.	Will the subproject lead to contamination of ground and surface waters by herbicides for vegetation control and chemicals (e.g., calcium chloride) for dust control?		<b>V</b>	
10.	Will the subproject lead to an increase in suspended sediments in streams affected by road cut erosion, decline in water quality and increased sedimentation downstream?		1	
11.	Will the subproject involve the use of chemicals or solvents?	V		
12.	Will the subproject lead to the destruction of vegetation and soil in the right-of-way, borrow pits, waste dumps, and equipment yards?		1	
13.	Will the subproject lead to the creation of stagnant water bodies in borrow pits, quarries, etc., encouraging for mosquito breeding and other disease vectors?		<b>V</b>	
D. Nois	se and Air Pollution Hazardous Substances			
14.	Will the subproject increase the levels of harmful air emissions?	<b>V</b>		For a limited period during the execution of maintenance activities
15.	Will the subproject increase ambient noise levels?	1		For a limited period during the execution of maintenance activities
16.	Will the subproject involve the storage, handling or transport of hazardous substances?	<b>V</b>		
E.	Fauna and Flora			
18.	Will the subproject involve the disturbance or modification of existing drainage channels (rivers, canals) or surface water bodies (wetlands, marshes)?		1	
19.	Will the subproject lead to the destruction or damage of terrestrial or aquatic ecosystems or endangered species directly or by induced development?		<b>V</b>	
20.	Will the subproject lead to the disruption/destruction of wildlife through interruption of migratory routes, disturbance of wildlife habitats, and noise-related problems?		V	
F. Dest	ruction/Disruption of Land and Vegetation			
21.	Will the subproject lead to unplanned use of the infrastructure being developed?		1	

S No	ISSUES	YES	NO	Comments
22.	Will the subproject lead to long-term or semi-permanent destruction of soils in cleared areas not suited for agriculture?		√	
23.	Will the subproject lead to the interruption of subsoil and overland drainage patterns (in areas of cuts and fills)?		1	
24.	Will the subproject lead to landslides, slumps, slips and other mass movements in road cuts?		1	
25.	Will the subproject lead to erosion of lands below the roadbed receiving concentrated outflow carried by covered or open drains?		1	
26.	Will the subproject lead to long-term or semi-permanent destruction of soils in cleared areas not suited for agriculture?		1	
27.	Will the subproject lead to health hazards and interference of plant growth adjacent to roads by dust raised and blown by vehicles?		√	
G.	Cultural Property			
28.	Will the subproject have an impact on archaeological or historical sites, including historic urban areas?		√	
29.	Will the subproject have an impact on religious monuments, structures and/or cemeteries?		√	
30.	Have Chance Finds procedures been prepared for use in the subproject?		V	
H. Exp	propriation and Social Disturbance			
31.	Will the subproject involve land expropriation or demolition of existing structures?		1	
32.	Will the subproject lead to induced settlements by workers and others causing social and economic disruption?		1	
33.	Will the subproject lead to environmental and social disturbance by construction camps?		√	
34	Will the sub-project lead to physical displacement (title-holders, squatters, and vulnerable groups)?		√	
35	Will there be economic displacement?		√	
36	Will there be loss of assets/infrastructure?		<b>√</b>	
37	Will the sub-project impact livelihood of non-titled persons and vulnerable groups?		<b>√</b>	

### Site Characteristics

S. No	ISSUES	YES	NO	Comments		
1.	Is the subproject located in an area with designated natural reserves?			This cannot be determined at this stage		
2.	Is the subproject located in an area with unique natural features?			This cannot be determined at this stage		
3.	Is the subproject located in an area with endangered or conservation-worthy ecosystems, fauna or flora?			This cannot be determined at this stage		
4.	Is the subproject located in an area falling within 500 meters of national forests, protected areas, wilderness areas, wetlands, biodiversity, critical habitats, or sites of historical or cultural importance?			This cannot be determined at this stage		
5.	Is the subproject located in an area which would create a barrier for the movement of conservation-worthy wildlife or livestock?			This cannot be determined at this stage		

S. No	ISSUES	YES	NO	Comments		
6.	Is the subproject located close to groundwater sources, surface water bodies, water courses or wetlands?			This cannot be determined at this stage		
7.	Is the subproject located in an area with designated cultural properties such as archaeological, historical and/or religious sites?			This cannot be determined at this stage		
8.	Is the subproject in an area with religious monuments, structures and/or cemeteries?			This cannot be determined at this stage		
9.	Is the subproject in a polluted or contaminated area?			This cannot be determined at this stage		
10.	Is the subproject located in an area of high visual and landscape quality?			This cannot be determined at this stage		
11.	Is the subproject located in an area susceptible to landslides or erosion?			This cannot be determined at this stage		
12.	Is the subproject located in an area of seismic faults?			This cannot be determined at this stage		
13.	Is the subproject located in a densely populated area?			This cannot be determined at this stage		
14.	Is the subproject located on prime agricultural land?			This cannot be determined at this stage		
15.	Is the subproject located in an area of tourist importance?			This cannot be determined at this stage		
16.	Is the subproject located near a waste dump?			This cannot be determined at this stage		
17.	Does the subproject have access to potable water?			This cannot be determined at this stage		
18.	Is the subproject located far (1-2 kms) from accessible roads?			This cannot be determined at this stage		
19.	Is the subproject located in an area with a wastewater network?			This cannot be determined at this stage		
20.	Is the subproject located in the urban plan of the city?			This cannot be determined at this stage		
21.	Is the subproject located outside the land use plan?			This cannot be determined at this stage		

### CONCLUSION

	High	Substantial	Moderate	Low
RISK CLASSIFICATION OF THE				
SUBPROJCT				